

Photograph 1: Fordham Marble Works on Block 3016, Lot 60, facing southwest.



Photograph 2: Building and Marble Yard on Block 3016, Lot 66, facing north.

ARCHAEOLOGICAL DOCUMENTARY STUDY CROTONA PARK EAST PROPOSED REZONING BRONX, NEW YORK

PHOTOGRAPHS 1, 2






Photograph 4: Block 3015, Lot 87 west side behind fence and razor wire, facing southwest.

ARCHAEOLOGICAL DOCUMENTARY STUDY CROTONA PARK EAST PROPOSED REZONING BRONX, NEW YORK

PHOTOGRAPHS 3, 4





Photograph 5: Block 3014, Lot 15, facing southeast from Boone Avenue.



Photograph 6: Block 3014, Lot 15, facing southwest on West Farms Road to factory.

ARCHAEOLOGICAL DOCUMENTARY STUDY CROTONA PARK EAST PROPOSED REZONING BRONX, NEW YORK

PHOTOGRAPHS 5, 6





Photograph 7: Block 3014, Lot 9 (cemetery site), facing southeast from Boone Avenue.

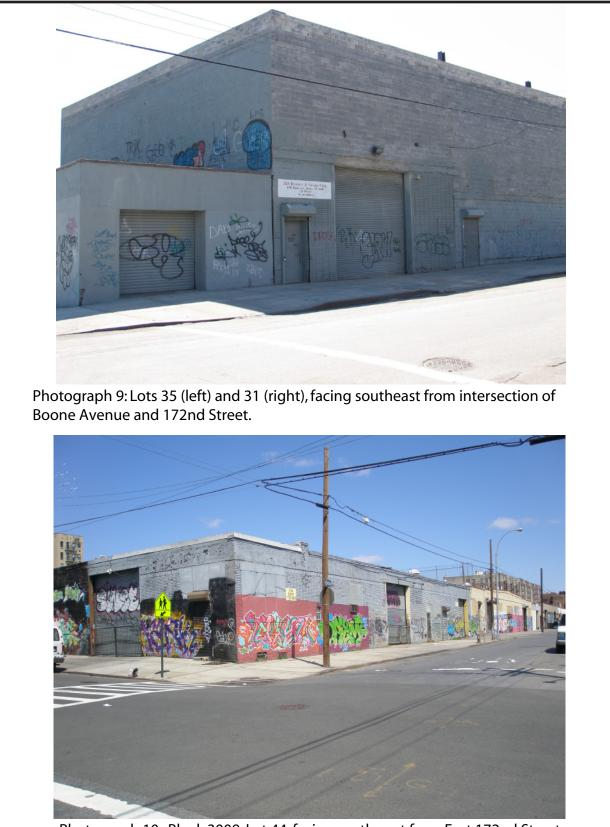


Photograph 8: Block 3014, Lot 9 facing northwest from East 172nd Street. Historical Lot 1 (cemetery site) is to left of rock outcrop at right.

ARCHAEOLOGICAL DOCUMENTARY STUDY CROTONA PARK EAST PROPOSED REZONING BRONX, NEW YORK

PHOTOGRAPHS 7, 8



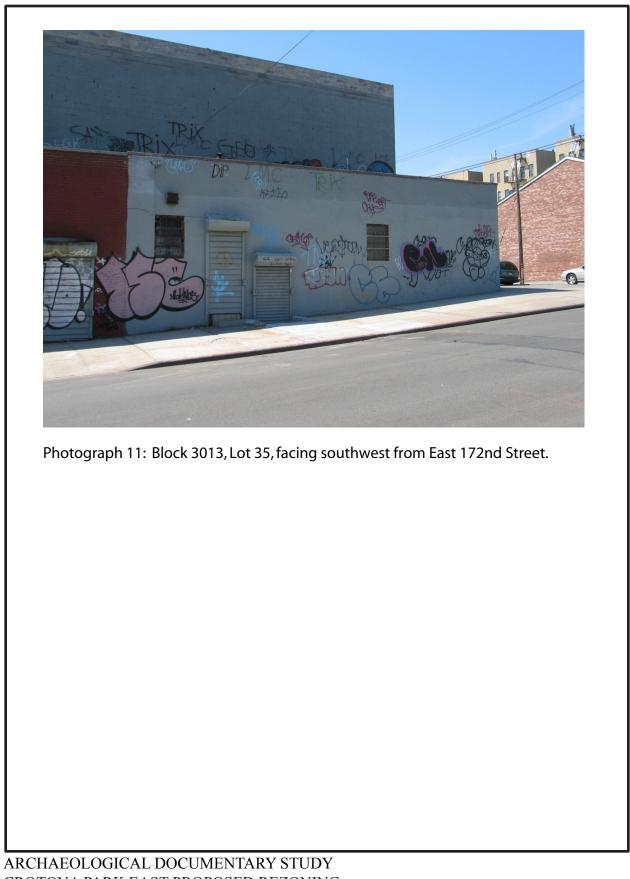


Photograph 10: Block 3009, Lot 44, facing northwest from East 172nd Street.

ARCHAEOLOGICAL DOCUMENTARY STUDY CROTONA PARK EAST PROPOSED REZONING BRONX, NEW YORK

PHOTOGRAPHS 9, 10





ARCHAEOLOGICAL DOCUMENTARY STUDY CROTONA PARK EAST PROPOSED REZONING BRONX, NEW YORK

