CITY PLANNING COMMISSION DISPOSITION SHEET

SPECIAL MEETING: Yvette V. Gruel, Calendar Officer																			
MONDAY, OCTOBER 19, 2009						22 Reade Street, Room 2E New York, New York 10007-1216													
1:00 P.M. SPECTOR HALLNew York, New York 10007-121622 READE STREET, NEW YORK 10007(212) 720-3370																			
CAL NO.	ULURP NO.	CD NO.	10007	PROJECT NAME						C.P.C. ACTION									
1	C 090236 MMX	7			KIN			AMOR	ĬŤ				Favorable Report Adopted						
2	C 090237 MMX	7		n n															
3	C 090437 ZMX	7																	
4	C 090438 PPX	7																	
5	C 090413 ZMK	1	BRO	ADW	AY TRI	ANGL			ENEW	AL AR	EA								
6	N 090414 ZRK	1				"	"								"	"			
7	C 090415 HUK	1				"	"								u	"			
8	C 090416 HAK	1				"	"								"	"			
9	C 090408 MMM	4			WE	STER	N RAII	L YAR	D						"	"			
10	C 090422 HAM	4		n n n n								[
11	C 090423 HAM	4		n n n								[
12	N 090429 ZRM	4	" " Fav. Report Adopted as Modified								lified								
13	C 090430 ZMM	4	n n n n																
14	C 090433 ZMM	4	" " Favorable Report Adopted								èd								
15	N 090434 ZRM	4	`" " Fav. Report Adopted as Modifie								lified								
16	C 090435 ZSM	4	" " Favorable Report Adopted							èd									
17	C 090436 ZSM	4		esent (P) COMMISSION VOTING RECORI											II	II			
COMMIS	SION ATTENDANCE		Present (P) Absent (A)		COMM In Fav						- AB	Recu	ıse - R	2				Í	
														1			<u> </u>	ا	
Amanda	M. Burden, FAICP, 0		alendar Numb		1	2	3	4	5	6	7	8	9	10	11	12	13	14	
	J. Knuckles, Esq., V		rman	Р	Y	Y	Y	Y	Y	Y	Y	Y	Y	Y	Y	Y	Y	Y	
	M. Battaglia			Р	N	N	N	N	Y	Y	Y	Y	Y	Y	Y	Y	Y	Y	
Rayann	_			P	Y	Y	Y	Y	R	R	R	R	Y	Y	Y	Y	Y	Y	
Irwin G. Cantor, P.E.				Р	Y	Y	Y	Y	Y	Y	Y	Y	Y	Y	Y	Y	Y	Y	
Alfred C. Cerullo, III				P P	Y Y	Y Y	Y Y	Y Y	Y Y	Y Y	Y Y	Y Y	Y Y	Y Y	Y Y	Y Y	Y Y	Y Y	
Betty Y. Chen				P	Y	Y	Y	T Y	Y	Y	Y	Y	Y	Y	Y	Y	Y	Y	
Maria M. Del Toro				P	R	R	R	R	Y	Y	Y	Y	Y	Y	Y	Y	Y	Y	
Richard W. Eaddy				P	Y	Y	Y	Y	Y	Y	Y	Y	Y	Y	Y	Y	Y	Y	
Nathan Leventhal					Y	Y	Y	Y	Y	Y	Y	Y	Y	Y	Y	Y	Y	Y	
Anna Hayes Levin					N	N	N	N	Y	Y	Y	Y	Y	Y	Y	Y	Y	Y	
Shirley A. McRae					N	N	Ν	N	Y	Y	Y	Y	Y	Y	Y	Y	Y	Y	
Karen A	Р	N	N	N	N	N	N	N	N	Y	Y	Υ	Y	Y	Y				
				ME	ETING				1.18	РМ									

Note: Commissioner Del Toro recused on Cal. Nos. 1, 2, 3 and 4; and Comissioner Battaglia recused on Cal. Nos. 5, 6, 7 and 8.

CITY PLANNING COMMISSION DISPOSITION SHEET

SPECIAL MEETING: MONDAY, OCTOBER 19, 2009 1:00 P.M. SPECTOR HALL 22 READE STREET, NEW YORK 10007					22 Read							. Gruel, Calendar Officer e Street, Room 2E k, New York 10007-1216 D-3370						
CAL CD NO. ULURP NO. NO.			PROJECT NAME							C.P.C. ACTION								
COMMIS	SION ATTENDANCE		Present (P) Absent (A)		COMM In Fav	AISSIC or - Y					- AB	Recu	se - R					
		•	alau dan Nisush		45	40	47											
Amanda	M. Burden, FAICP,		alendar Numb	P	15 Y	16 Y	17 Y											
Kenneth J. Knuckles, Esq., Vice Chairman		Р Р	Y	T Y	Y													
Angela M. Battaglia			P	Y	Y	Y												
Rayann Besser			P	Ŷ	Y	Ŷ												
Irwin G. Cantor, P.E.			P	Y	Y	Ŷ												
Alfred C. Cerullo, III			Р	Y	Y	Y												
Betty Y. Chen				Р	Y	Y	Y											
Maria M. Del Toro				Р	Y	Y	Y											
Richard W. Eaddy					Y	Y	Y										<u> </u>	
Nathan Leventhal					Y	Y	Y										<u> </u>	
Anna Hayes Levin				Р	Y	Y	Y										<u> </u>	
Shirley A. McRae					Y	Y	Y											
Karen A. Phillips, Commissioners					Y	Y	Y											

MEETING ADJOURNED AT:

COMPREHENSIVE

CITY PLANNING CALENDAR

of

The City of New York

CITY PLANNING COMMISSION

MONDAY, OCTOBER 19, 2009

SPECIAL MEETING AT 1:00 P.M. IN SPECTOR HALL 22 READE STREET NEW YORK, NEW YORK



Michael R. Bloomberg, Mayor

City of New York

Prepared by Yvette V. Gruel, Calendar Officer

To view the Planning Commission Calendar and/or the Zoning Resolution on the World Wide Web, visit the Department of City Planning (DCP) home page at: nyc.gov/planning

CITY PLANNING COMMISSION

GENERAL RULES OF PROCEDURE AS PERTAINING TO PUBLIC MEETINGS

1. A quorum shall consist of seven members.

2. Final action by the Commission shall be by the affirmative vote of not less than seven members.

3. Except by unanimous consent, matters upon which public hearing are required by law shall lie over until the next meeting following the public hearing.

4. Matters not on the calendar may be considered by unanimous consent.

NOTE - Matters scheduled for public hearing by the City Planning Commission usually appear in three calendars: in Section I, (Scheduling Dates for Future Public Hearings), in Section II, (Reports), and in Section III, (Public Hearings). Matters scheduled for public hearing by Community Boards appear in a separate calendar available in the Calendar Information Office.

NOTICE--CALENDARS: City Planning Commission calendars and disposition sheets are now available on the Department of City Planning's web site (<u>www.nyc.gov/planning</u>). The availability of these documents on-line will occur earlier than the current printed documents.

If you wish to be notified of the web site availability of calendars and disposition sheets, please send your name, organization and E-mail address to the address listed below. Any individual or organization that would like to receive paper copies of the aforementioned documents will be able to do so at a fee of \$120.00 annually. Please have the certified check made out to the **City of New York -- Department of City Planning** to the attention of the Calendar Information Office, 22 Reade Street, Room 2E, New York, New York 10007-1216.

For Calendar Information: call (212) 720-3368, 3369, 3370. **Note to Subscribers:** Notify us of change of address including E-mail by writing to:

City Planning Commission Calendar Information Office 22 Reade Street - Room 2E New York, New York 10007-1216

ii

B CITY PLANNING COMMISSION

22 Reade Street, New York, N.Y. 10007-1216

AMANDA M. BURDEN, FAICP, Chair KENNETH J. KNUCKLES, Esq., Vice Chairman ANGELA M. BATTAGLIA RAYANN BESSER IRWIN G. CANTOR, P.E. ALFRED C. CERULLO, III BETTY Y. CHEN MARIA M. DEL TORO RICHARD W. EADDY NATHAN LEVENTHAL ANNA HAYES LEVIN SHIRLEY MCRAE KAREN A. PHILLIPS, Commissioners YVETTE V. GRUEL, Calendar Officer

The regular public meetings of the Commission shall be held twice monthly on Wednesday at 10:00a.m. in Spector Hall, 22 Reade Street, Manhattan, unless otherwise ordered.

TABLE OF CONTENTS

MONDAY, OCTOBER 19, 2009

I. Reports.....1

.

I. REPORTS

BOROUGH OF THE BRONX

Nos. 1, 2, 3 & 4

KINGSBRIDGE ARMORY

No. 1

CD 7

C 090236 MMX

IN THE MATTER OF an application submitted by the Economic Development Corporation and Related Retail Armory, LLC pursuant to Sections 197-c and 199 of the New York City Charter, and Section 5-430 *et seq*. of the New York City Administrative Code, for an amendment to the City Map involving:

- the elimination, discontinuance and closing of a portion of Reservoir Avenue at its intersection with West Kingsbridge Road;
- the establishment of a Park (Barnhill Square);
- the adjustment of legal grades necessitated thereby; and
- any acquisition or disposition of real property related thereto,

in accordance with Map No. 13126, dated May 11, 2009, and signed by the Borough President.

(On August 19, 2009, Cal. No. 5, the Commission scheduled September 9, 2009 for a public hearing. On September 9, 2009, Cal. No. 26, the hearing was closed.)

For consideration.

No. 2

CD 7

C 090237 MMX

IN THE MATTER OF an application submitted by the Economic Development Corporation pursuant to Sections 197-c and 199 of the New York City Charter, and Section 5-430 *et seq.* of the New York City Administrative Code, for an amendment to the City Map involving:

• the elimination, discontinuance and closing of a portion of West 195th Street between Reservoir Avenue and Jerome Avenue;

- the adjustment of legal grades necessitated thereby; and
- any acquisition or disposition of real property related thereto,

in accordance with Map No. 13127, dated May 11, 2009, and signed by the Borough President.

(On August 19, 2009, Cal. No. 6, the Commission scheduled September 9, 2009 for a public hearing. On September 9, 2009, Cal. No. 27, the hearing was closed.)

For consideration.

No. 3

CD 7

C 090437 ZMX

IN THE MATTER OF an application submitted by Related Retail Armory, LLC and the Economic Development Corporation pursuant to Sections 197-c and 201 of the New York City Charter for an amendment of the Zoning Map, Section No. 3c: changing from an R6 District to a C4-4 District property bounded by West 195th Street*, Jerome Avenue, West Kingsbridge Road, and Reservoir Avenue*, as shown in a diagram (for illustrative purposes only) dated May 18, 2009.

*Note: West 195th Street and Reservoir Avenue are proposed to be narrowed under related concurrent applications C 090236 MMX and C 090237 MMX for changes to the City Map.

(On August 19, 2009, Cal. No. 7, the Commission scheduled September 9, 2009 for a public hearing. On September 9, 2009, Cal. No. 28, the hearing was closed.)

For consideration.

No. 4

CD 7

C 090438 PPX

IN THE MATTER OF an application submitted by the Department of Citywide Administrative Services (DCAS), pursuant to Section 197-c of New York City Charter, for the disposition of one city-owned property located at 29 West Kingsbridge Road (Block 3247, Lots 10 and p/o 2), pursuant to zoning.

(On August 19, 2009, Cal. No. 8, the Commission scheduled September 9, 2009 for a public hearing. On September 9, 2009, Cal. No. 29, the hearing was closed.)

For consideration.

BOROUGH OF BROOKLYN

Nos. 5, 6, 7 & 8

BROADWAY TRIANGLE URBAN RENEWAL AREA

No. 5

CD 1

C 090413 ZMK

IN THE MATTER OF an application submitted by the Department of Housing Preservation and Development pursuant to Sections 197-c and 201 of the New York City Charter for an amendment of the Zoning Map, Section No. 13b:

- 1. changing from a C8-2 District to an R6A District property bounded by Lynch Street, Broadway, Middleton Street and its northeasterly centerline prolongation, and Union Avenue;
- 2. changing from an M1-2 District to an R6A District property bounded by Middleton Street, Throop Avenue, Walton Street, Harrison Avenue, and Union Avenue;
- changing from an M3-1 District to an R6A District property bounded by Lorimer Street, Harrison Avenue, the southwesterly centerline prolongation of Walton Street, and Union Avenue;
- 4. changing from an M1-2 District to an R7A District property bounded by Walton Street, Throop Avenue, Whipple Street, Flushing Avenue, and Harrison Avenue;
- 5. changing from an M1-2 District to a C4-3 District property bounded by Whipple Street, Throop Avenue, and Flushing Avenue;
- 6. establishing within a proposed R6A a C2-4 District bounded by Lynch Street, Broadway, the northeasterly centerline prolongation of Middleton Street, Throop Avenue, Lorimer Street, a line 100 feet southwesterly of Throop Avenue, a line midway between Lynch Street and Middleton Street, a line 100 feet northeasterly of Union Avenue, a line 100 feet northeasterly of Harrison Avenue, Lorimer Street, Harrison Avenue, the southwesterly centerline prolongation of Walton Street, and Union Avenue; and

- 7. establishing within a proposed R7A a C2-4 District bounded by:
 - a. Walton Street, Throop Avenue, Bartlett Street, and a line 100 feet southwesterly of Throop Avenue; and
 - b. Walton Street, a line 100 feet northeasterly of Harrison Avenue, a line 100 feet northerly of Flushing Avenue, a line perpendicular to the northwesterly street line of Whipple Street distant 50 feet northeasterly (as measured along the street line) from the point of intersection of the northwesterly street line of Whipple Street and the northerly street line of Flushing Avenue, Whipple Street, Flushing Avenue, and Harrison Avenue,;

as shown on a diagram (for illustrative purposes only) dated May 18, 2009 and subject to the conditions of CEQR Declaration E-238.

(On August 19, 2009, Cal. No. 1, the Commission scheduled September 9, 2009 for a public hearing. On September 9, 2009, Cal. No. 22, the hearing was closed.)

For consideration.

No. 6

CD1

N 090414 ZRK

IN THE MATTER OF an application submitted by the Department of Housing Preservation and Development pursuant to Section 201 of the New York City Charter, for an amendment of the Zoning Resolution of the City of New York, relating to Article II, Chapter 3 (Bulk regulations for Residential Buildings in Residence Districts), Section 23-90, inclusive, relating to the extension of the Inclusionary Housing Program to proposed R6A and R7A Districts.

<u>Underlined</u> matter is new, to be added.

Matter in strikeout or crossed out is old, to be deleted.

* * * indicates where unchanged text appears in the Zoning Resolution.

* * *

APPENDIX F (7/29/09)

INCLUSIONARY HOUSING DESIGNATED AREAS

The boundaries of #Inclusionary Housing designated areas# are shown on the maps listed in this Appendix F. The #Residence Districts# listed for such areas shall include #Commercial Districts# where #residential buildings# or the #residential# portion of #mixed buildings# are governed by #bulk# regulations of such #residence districts#.

* * *

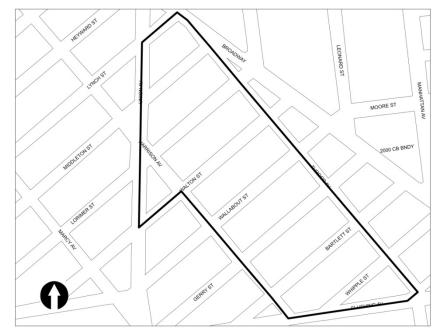
Brooklyn, Community District 1

In Waterfront Access Plan BK-1, as set forth in Section 62-352, and in the R6, R6A, R6B, R7A and R7-3 Districts within the areas shown on the following Maps 1, 2, and 3 and 4:

* * *

PROPOSED NEW MAP

<u>Map 4</u>



Portion of Community District 1, Brooklyn

* * *

(On August 19, 2009, Cal. No. 2, the Commission scheduled September 9, 2009 for a public hearing. On September 9, 2009, Cal. No.23, the hearing was closed.)

For consideration.

No. 7

CD 1

C 090415 HUK

IN THE MATTER OF an application submitted by the Department of Housing Preservation and Development (HPD), pursuant to Section 505 of Article 15 of the General Municipal (Urban Renewal) Law of New York State and Section 197-c of the New York City Charter, for the First Amended Broadway Triangle Urban Renewal Plan for the Broadway Triangle Urban Renewal Area.

The First Amendment updates the land use of existing Sites 4A, 4B, 7A, and 7B from industrial to residential (the remaining industrial sites, 1A, 1B, 2 and 3 are being dedesignated since these sites were not acquired pursuant to the Plan—the plan no longer includes any industrial sites); three privately owned properties, Block 2272, Lots 45, 46 and 147, are being acquired and added to existing Sites 7A and 7B to form a new Site 4; the plan no longer includes a commercial or public/semi-public land use; sites were renumbered to reflect site de-designations and reconfigurations; the boundary of the area has been modified to reflect site de-designations, and the language and format of the Plan have been revised to conform with HPD's current format for urban renewal plans; to facilitate the development of six sites containing residential, commercial and community facility uses within the Broadway Triangle Urban Renewal Area.

(On August 19, 2009, Cal. No. 3, the Commission scheduled September 9, 2009 for a public hearing. On September 9, 2009, Cal. No. 24, the hearing was closed.)

For consideration.

No. 8

CD1

C 090416 HAK

IN THE MATTER OF an application submitted by the Department of Housing Preservation and Development (HPD):

1) pursuant to Article 16 of the General Municipal Law of New York State for:

BLOCK	LOT	ADDRESS (UR Site Number and Name)
2269	14	68 Gerry Street : p/o Site 4 (Broadway Triangle
220)	11	Urban Renewal Area)
2269	16	72 Gerry Street (p/o Site 4 Broadway Triangle Urban
220)	10	Renewal Area)
2269	17	74 Gerry Street (p/o Site 4 Broadway Triangle Urban
220)	1,	Renewal Area)
2269	18	76 Gerry Street (p/o Site 4 Broadway Triangle Urban
	10	Renewal Area)
2269	19	78 Gerry Street (p/o Site 4 Broadway Triangle Urban
220)	17	Renewal Area)
2269	23	86 Gerry Street (p/o Site 4 Broadway Triangle Urban
		Renewal Area)
2269	24	88 Gerry Street (p/o Site 4 Broadway Triangle Urban
		Renewal Area)
2269	25	90-92 Gerry Street (p/o Site 4 Broadway Triangle
	-	Urban Renewal Area)
2269	27	84 Throop Avenue (p/o Site 4 Broadway Triangle
		Urban Renewal Area)
2269	28	86 Throop Avenue (p/o Site 4 Broadway Triangle
		Urban Renewal Area)
2269	29	88 Throop Avenue (p/o Site 4 Broadway Triangle
		Urban Renewal Area)
2269	30	90 Throop Avenue (p/o Site 4 Broadway Triangle
		Urban Renewal Area)
2269	31	92-94 Throop Avenue (p/o Site 4 Broadway Triangle
		Urban Renewal Area)
2269	33	69 Bartlett Street (p/o Site 4 Broadway Triangle
		Urban Renewal Area)
2269	35	65 Bartlett Street (p/o Site 4 Broadway Triangle
		Urban Renewal Area)
2269	36	59-63 Bartlett Street(p/o Site 4 Broadway Triangle
		Urban Renewal Area)
2269	39	57 Bartlett Street (p/o Site 4 Broadway Triangle
		Urban Renewal Area)
2269	40	55 Bartlett Street (p/o Site 4 Broadway Triangle
		Urban Renewal Area)
2269	41	53 Bartlett Street (p/o Site 4 Broadway Triangle
		Urban Renewal Area)
2269	42	51 Bartlett Street (p/o Site 4 Broadway Triangle
		Urban Renewal Area)
2269	43	47 Bartlett Street (p/o Site 4 Broadway Triangle
		Urban Renewal Area)

a) the designation of property located at :

2269	45	43-45 Bartlett Street (p/o Site 4 Broadway Triangle
		Urban Renewal Area)
2269	47	41 Bartlett Street (p/o Site 4 Broadway Triangle
		Urban Renewal Area)
2269	48	39 Bartlett Street (p/o Site 4 Broadway Triangle
		Urban Renewal Area)
2269	49	37 Bartlett Street (p/o Site 4 Broadway Triangle
		Urban Renewal Area)
2269	50	35 Bartlett Street (p/o Site 4 Broadway Triangle
		Urban Renewal Area)
2272	11	34-36 Bartlett Street (p/o Site 7A Broadway Triangle
		Urban Renewal Area)
2272	45	11 Whipple Street
2272	46	9 Whipple Street
2272	49	669 Flushing Avenue (p/o Site 7B Broadway Triangle
		Urban Renewal Area)
2272	51	667 Flushing Avenue (p/o Site 7B Broadway Triangle
		Urban Renewal Area)
2272	52	665 Flushing Avenue (p/o Site 7B Broadway Triangle
		Urban Renewal Area
2272	53	663 Flushing Avenue (p/o Site 7B Broadway Triangle
		Urban Renewal Area
2272	108	24 Bartlett Avenue (p/o Site 7B Broadway Triangle
		Urban Renewal Area
2272	147	5 Whipple Street

as an Urban Development Action Area; and

- b) an Urban Development Action Area Project for such area; and
- 2) pursuant to Section 197-c of the New York City Charter for the disposition of such property to a developer to be selected by HPD;

to facilitate the development of a six sites, tentatively known as Broadway Triangle, with approximately 488 residential units, commercial and community facility uses.

(On August 19, 2009, Cal. No. 4, the Commission scheduled September 9, 2009 for a public hearing. On September 9, 2009, Cal. No. 25, the hearing was closed.)

For consideration.

BOROUGH OF MANHATTAN

Nos. 9-17

WESTERN RAIL YARD

No. 9

CD 4

C 090408 MMM

IN THE MATTER OF an application, submitted by the Department of City Planning pursuant to Sections 197-c and 199 of the New York City Charter, for an amendment to the City Map involving:

• A change in grade on West 33rd Street, between Eleventh and Twelfth avenues,

in accordance with Map No. C.P.C. 090408 MMM (Acc. No. 30230), dated May 18, 2009, and signed by the Director of the Department of City Planning.

(On August 19, 2009, Cal. No. 9, the Commission scheduled September 9, 2009 for a public hearing. On September 9, 2009, Cal. No. 30, the hearing was closed.)

For consideration.

No. 10

CD 4

C 090422 HAM

IN THE MATTER OF an application submitted by the Department of Housing Preservation and Development (HPD):

- 1.) pursuant to Article 16 of the General Municipal Law of New York State for:
 - a) the designation of property located at West 48th and West 49th streets, west of 10th Avenue (Block 1077, part of Lot 29), as an Urban Development Action Area; and
 - b) an Urban Development Action Area Project for such area; and
- 2.) pursuant to Section 197-c of the New York City Charter for the disposition of such property to a developer to be selected by HPD;

to facilitate the development of a mixed-use building, tentatively known as The Westside Rail Yards/DEP Site, with residential and retail space.

9

(On August 19, 2009, Cal. No. 10, the Commission scheduled September 9, 2009 for a public hearing. On September 9, 2009, Cal No. 31, the hearing was closed.)

For consideration.

No. 11

CD 4

C 090423 HAM

IN THE MATTER OF an application submitted by the Department of Housing Preservation and Development (HPD):

- 1) pursuant to Article 16 of the General Municipal Law of New York State for:
 - a. the designation of property located at 806 Ninth Avenue (Block 1044, p/o Lot 3); as an Urban Development Action Area; and
 - b. an Urban Development Action Area Project for such area; and
- pursuant to Section 197-c of the New York City Charter for the disposition of such property to a developer to be selected by HPD;

to facilitate the development of a mixed-use building, tentatively known as the Westside Rail Yard/MTA Site, with residential and commercial space.

(On August 19, 2009, Cal. No. 11, the Commission scheduled September 9, 2009 for a public hearing. On September 9, 2009, Cal. No. 32, the hearing was closed.)

For consideration.

No. 12

CD 4

N 090429 ZRM

IN THE MATTER OF an application submitted by the Department of City Planning pursuant to Section 201 of the New York City Charter, for an amendment of the Zoning Resolution of the City of New York, concerning Article IX Chapter 6 (Special Clinton District), Borough of Manhattan, Community District 4.

<u>Underlined</u> matter is new, to be added. Matter in strikeout or crossed out is old, to be deleted. * * * indicates where unchanged text appears in the Zoning Resolution

Article IX - Special Purpose Districts

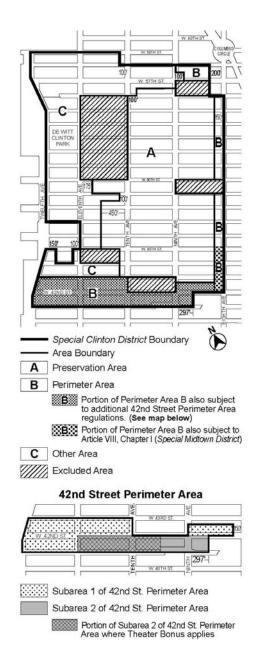
* * *

Chapter 6 Special Clinton District

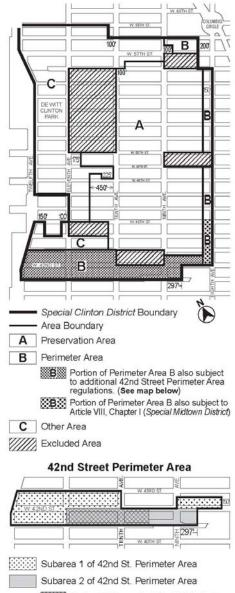
* * *

Appendix A Special Clinton District Map





Proposed



Portion of Subarea 2 of 42nd St. Perimeter Area where Theater Bonus applies (On August 19, 2009, Cal. No. 12, the Commission scheduled September 9, 2009 for a public hearing. On September 9, 2009, Cal. No. 33, the hearing was closed.)

For consideration.

No. 13

CD 4

C 090430 ZMM

IN THE MATTER OF an application submitted by New York City Department of City Planning pursuant to Sections 197-c and 201 of the New York City Charter for an amendment of the Zoning Map, Section No. 8c: establishing within an existing R8 District a C1-5 District bounded by West 54th Street, a line 525 feet easterly of Ninth Avenue, a line midway between West 54th Street and West 53rd Street, and a line 100 feet easterly of Ninth Avenue, as shown in a diagram (for illustrative purposes only) dated May 18, 2009.

(On August 19, 2009, Cal. No. 13, the Commission scheduled September 9, 2009 for a public hearing. On September 9, 2009, Cal. No. 34, the hearing was closed.)

For consideration.

No. 14

CD 4

C 090433 ZMM

IN THE MATTER OF an application submitted by RG WRY LLC pursuant to Sections 197-c and 201 of the New York City Charter for an amendment of the Zoning Map, Section No. 8b:

- 1. changing from an M2-3 District to a C6-4 District property bounded by West 33rd Street, Eleventh Avenue, West 30th Street, and Twelfth Avenue; and
- 2. establishing a Special Hudson Yards District bounded by West 33rd Street, Eleventh Avenue, West 30th Street, and Twelfth Avenue;

as shown in a diagram (for illustrative purposes only) dated May 18, 2009.

(On August 19, 2009, Cal. No. 14, the Commission scheduled September 9, 2009 for a public hearing. On September 9, 2009, Cal. No. 35, the hearing was closed.)

For consideration.

No. 15

CD 4

N 090434 ZRM

IN THE MATTER OF an application submitted by RG WRY LLC, pursuant to Section 201 of the New York City Charter, for an amendment of the Zoning Resolution of the City of New York, concerning Article IX, Chapter 3 (Special Hudson Yards District) relating to the addition of Western Rail Yard Subdistrict F and the expansion of the Special Hudson Yards District, Community District 4, Borough of Manhattan.

The proposed text amendment may be seen in the Comprehensive City Planning Calendar of September 9, 2009 (Cal. No. 36) and at the Department of City Planning web site: (www.nyc.gov/planning).

(On August 19, 2009, Cal. No. 15, the Commission scheduled September 9, 2009 for a public hearing. On September 9, 2009, Cal. No. 36, the hearing was closed.)

For consideration.

No. 16

CD 4

C 090435 ZSM

IN THE MATTER OF an application submitted by RG WRY LLC pursuant to Sections 197-c and 201 of the New York City Charter for the grant of a special permit pursuant to Sections 93-052* and 13-561 of the Zoning Resolution to allow an attended accessory parking garage (North Parking Garage) with a maximum capacity of 1100 spaces on portions of the ground floor and plaza level of a proposed mixed-use development on property bounded by West 33rd Street, Eleventh Avenue, West 30th Street, and Twelfth Avenue (Block 676, Lot 3), in a C6-4 District**, within the Special Hudson Yards District**.

Note: *Section 93-052 of the Zoning Resolution is proposed to be changed under a concurrent related application N 090434 ZRM

**The site is proposed to be rezoned from an M2-3 District to a C6-4 District and a Special Hudson Yards District established under a concurrent related application C 090433 ZMM.

Plans for this proposal are on file with the City Planning Commission and may be seen in Room 3N, 22 Reade Street, New York, N.Y. 10007.

(On August 19, 2009, Cal. No. 16, the Commission scheduled September 9, 2009 for a public hearing. On September 9, 2009, Cal. No. 37, the hearing was closed.)

For consideration.

No. 17

CD 4

C 090436 ZSM

IN THE MATTER OF an application submitted by RG WRY LLC pursuant to Sections 197-c and 201 of the New York City Charter for the grant of a special permit pursuant to Sections 93-052* and 13-561 of the Zoning Resolution to allow an attended accessory parking garage (South Parking Garage) with a maximum capacity of 800 spaces on portions of the plaza level, mezzanine 1 level, mezzanine 2 level, and cellar level of a proposed mixed-use development on property bounded by West 33rd Street, Eleventh Avenue, West 30th Street, and Twelfth Avenue (Block 676, Lot 3), in a C6-4 District**, within the Special Hudson Yards District**.

Note: *Section 93-052 of the Zoning Resolution is proposed to be changed under a concurrent related application N 090434 ZRM

**The site is proposed to be rezoned from an M2-3 District to a C6-4 District and a Special Hudson Yards District established under a concurrent related application C 090433 ZMM.

Plans for this proposal are on file with the City Planning Commission and may be seen in Room 3N, 22 Reade Street, New York, N.Y. 10007.

(On August 19, 2009, Cal. No. 17, the Commission scheduled September 9, 2009 for a public hearing. On September 9, 2009, Cal. No. 38, the hearing was closed.)

For consideration.