CITY PLANNING COMMISSION DISPOSITION SHEET

							ЗП			Vue		Cruch	Calar	ndor (14:00			
PUBLIC MEETING: WEDNESDAY, FEBRUARY 16, 2011 10:00 A.M. SPECTOR HALL						Yvette V. Gruel, Calendar Officer 22 Reade Street, Room 2E New York, New York 10007-1216												
	ADE STREET, NE		K, N.Y. 1000	7						(212) 720-	3370						
CAL NO.	ULURP NO.	CD NO.	PROJECT NAME							C.P.C. ACTION								
1	C 110068 MMM	10		WEST 129 [™] STREET						Scheduled to be Heard 3/2/11								
2	C 110145 ZMQ	12		SOUTH JAMAICA REZONING														
3	N 110146 ZRQ	12				"	"	1										
4	C 100118 ZMR	1			UNIO	N AVE		REZON	NING									
5	C 110091 HAX	5			231	1 TIEE	BOUT	AVEN	JE				Favorable Report Adopted					
6	C 110114 HUX	3	COU	RTLA		RESC	ENT/N	IELRO	SE C	оммс	NS		11 11					
7	C 110115 ZMX	3				"	"	1										
8	C 110116 HAX	3				"	"	1										
9	C 110085 ZMX	7, 12	WEBSTER	AVE	NUE/B	EDFO	RD PA	RK/N	ORWO	OD RI	EZONI	NG						
10	N 110086 ZRX	7`		п п														
11	N 110182 HKX	8	ALDERBROOK HOUSE LANDMARK						Forward Report to City Council									
12	N 100454 ZAX	8	SAR ACADEMY						Authorization Approved									
13	С 070245 ZMK	1	WYTHE AVENUE REZONING AND TEXT AMENDMENT						Favorable Report Adopted									
14	N 070246 ZRK	1								" "								
15	N 110183 HKK	13	CONEY ISLAND THEATRE						Forward Report to City Council									
16	C 110096 HAM	11	HARLEM RIVER POINT/1945-1951 PARK AVENUE						Favorable Report Adopted									
17 C 110097 ZMM 11					COMMISSION VOTING RECORD:													
COMMIS	SION ATTENDANCE		Present (P) Absent (A)				ON VO [.] Opj				- AB	Recu	ıse - R	l				
						1	1		i			İ					i	1
Amanda	M. Burden, FAICP, 0		alendar Numb	ers:	5	6	7	8	9	10	11	12	13	14	15	16	17	18
	J. Knuckles, Esq., V		rman	Р	Y	Y	Y	Y	Y	Y	Y	Y	Y	Y	Y	Y	Y	Y
Angela I	M. Battaglia			P	Y	Y	Y	Y	Y	Y	Y	Y	Y	Y	Y	Y	Y	Y
Rayann	Besser			P P	Y Y	Y Y	Y Y	Y Y	Y Y	Y Y	Y Y	Y Y	Y Y	Y Y	Y Y	Y Y	Y Y	Y Y
Irwin G.	Irwin G. Cantor, P.E.																	
Alfred C. Cerullo, III				A P	Y	Y	Y	Y	Y	Y	Y	Y	Y	Y	Y	Y	Y	Y
Betty Y. Chen				Р	Y	Y	Y	Y	Y	Y	Y	Y	Y	Y	Y	Y	Y	Y
Maria M. Del Toro				Р	Y	Y	Y	Y	Y	Y	Y	Y	Y	Y	Y	Y	Y	Y
Richard W. Eaddy				Р	Y	Y	Y	Y	Y	Y	Y	Y	Y	Y	Y	Y	Y	Y
	Nathan Leventhal				Y	Y	Y	Y	Y	Y	Y	Y	Y	Y	Y	Y	Y	Y
	Anna Hayes Levin Shirley A. McRae				Y	Y	Y	Y	Y	Y	Y	Y	Y	Y	Y	Y	Y	Y
_	A. MCRae	oners		Р	Y	Y	Y	Y	Y	Y	Y	Y	Y	Y	Y	Y	Y	Y
		0.1013		Р	Y	Y	Y	Y	Y	Y	Y	Y	Y	Y	Y	Y	Y	Y

MEETING ADJOURNED AT: 11:42 A.M.

CITY PLANNING COMMISSION DISPOSITION SHEET

			DIS							V		0	0-1-		0.(() = -			
WEDNESDAY, FEBRUARY 16, 2011 22								22 F	rette V. Gruel, Calendar Officer Reade Street, Room 2E w York, New York 10007-1216									
	ADE STREET, NE		K, N.Y. 1000	7							2) 720							
CAL NO.	ULURP NO.	CD NO.	PROJECT NAME							C.P.C. ACTION								
18	N 110181 HKM	3	500 5 TH AVENUE BUILDING LANDMARK							Fo	Forward Report to City Council							
19	N 110184 HKM	1	ROGERS PEET & COMPANY LANDMARK															
20	N 100339 ZAM	12	BOATHOUSE MARSH								Authorization Approved							
21	N 100340 ZAM	12				"	"						" "					
22	N 110162 HAX	4			EA	ST CL	ARKE	PLAC	E				Hearing Closed					
23	N 110204 PXX	6	NYPD	ENFC	RCEM	IENT C	PERA	TION	S OFF	ICE S	PACE							
24	C 090225 ZMK	6		(CARRO	DLL ST	REET	REZO	ONING	i								
25	C 110118 ZMK	6		20/3	30 CAR	ROLL	STRE	ETR	ZON	NG					"	"		
26	C 070579 ZMK	16		542-	556 HC	WARI	D AVE	NUE F	REZON	IING			п п					
27	N 110167 ZRM	1		C6-3A TEXT AMENDMENT						n n								
28	C 110140 HAM	3		9-17 SECOND AVENUE						n n								
29	C 110141 PQM	3	" "						" "									
30	N 110165 ZRM	3	" "						н н									
31	C 100228 MMQ	8	162 ND STREET							" "								
32	C 100229 HAQ	8		п п							" "							
33	N 110203 PXQ	6		COMMUNITY BOARD 6 OFFICE SPACE							н н							
					COMMISSION VOTING RECORD:													
COMMIS	SSION ATTENDANCE		Present (P) Absent (A)			MISSIC /or - Y	-	-			- AB	Rec	use - F	ł				
		0			40					1								<u> </u>
Amanda	M. Burden, FAICP, (alendar Numb	P	19 Y	20 Y	21 Y											
Kenneth	J. Knuckles, Esq., \	/ice Chair	rman	P	Y	Y	Y											
Angela I	M. Battaglia			P	Y	Y	Y											
Rayann				Р	Y	Y	Y											
Irwin G. Cantor, P.E.																		
Alfred C. Cerullo, III					Y	Y	Y											
Betty Y. Chen F Maria M. Del Toro					Y	Y	Y											
Richard W. Eaddy					Y	Y	Y											<u> </u>
Nathan Leventhal					Y	Y	Y											<u> </u>
Anna Hayes Levin					Y Y	Y Y	Y Y											
Shirley A. McRae					Y Y	Y Y	Y Y											
Karen A	. Phillips, Commissi	oners		P P	Y	N	N											<u> </u>
P					ETINIC			- • -									•	<u> </u>

MEETING ADJOURNED AT:

COMPREHENSIVE

CITY PLANNING CALENDAR

of

The City of New York

CITY PLANNING COMMISSION

WEDNESDAY, FEBRUARY 16, 2011

MEETING AT 10:00 A.M. AT SPECTOR HALL 22 READE STREET NEW YORK, NEW YORK



Michael R. Bloomberg, Mayor City of New York

[No. 3]

Prepared by Yvette V. Gruel, Calendar Officer

To view the Planning Commission Calendar and/or the Zoning Resolution on the Internet, visit the Department of City Planning (DCP) home page at: nyc.gov/planning

CITY PLANNING COMMISSION

GENERAL RULES OF PROCEDURE AS PERTAINING TO PUBLIC MEETINGS

1. A quorum shall consist of seven members.

2. Final action by the Commission shall be by the affirmative vote of not less than seven members.

3. Except by unanimous consent, matters upon which public hearing are required by law shall lie over until the next meeting following the public hearing.

4. Matters not on the calendar may be considered by unanimous consent.

NOTE - Matters scheduled for public hearing by the City Planning Commission usually appear in three calendars: in Section I, (Scheduling Dates for Future Public Hearings), in Section II, (Reports), and in Section III, (Public Hearings). Matters scheduled for public hearing by Community Boards appear in a separate calendar available in the Calendar Information Office.

NOTICE--CALENDARS: City Planning Commission calendars and disposition sheets are now available on the Department of City Planning's web site (<u>www.nyc.gov/planning</u>). The availability of these documents on-line will occur earlier than the current printed documents.

If you wish to be notified of the web site availability of calendars and disposition sheets, please send your name, organization and E-mail address to the address listed below. Any individual or organization that would like to receive paper copies of the aforementioned documents will be able to do so at a fee of \$120.00 annually. Please have the certified check made out to the **City of New York -- Department of City Planning** to the attention of the Calendar Information Office, 22 Reade Street, Room 2E, New York, New York 10007-1216.

For Calendar Information: call (212) 720-3370. Note to Subscribers: Notify us of change of address including E-mail by writing to: City Planning Commission

Calendar Information Office 22 Reade Street - Room 2E New York, New York 10007-1216

B CITY PLANNING COMMISSION

22 Reade Street, New York, N.Y. 10007-1216

AMANDA M. BURDEN, FAICP, Chair KENNETH J. KNUCKLES, Esq., Vice Chairman ANGELA M. BATTAGLIA RAYANN BESSER IRWIN G. CANTOR, P.E. ALFRED C. CERULLO, III BETTY Y. CHEN MARIA M. DEL TORO RICHARD W. EADDY NATHAN LEVENTHAL ANNA HAYES LEVIN SHIRLEY A. MCRAE KAREN A. PHILLIPS, Commissioners YVETTE V. GRUEL, Calendar Officer

The regular public meetings of the Commission shall be held twice monthly on Wednesday at 10:00 a.m. in Spector Hall, 22 Reade Street, Manhattan, unless otherwise ordered.

TABLE OF CONTENTS

WEDNESDAY FEBRUARY 16, 2011

Roll Call; Approval of Minutes	1
I. Matters To Be Scheduled for Public Hearing	1
II. Reports	23
III. Public Hearings	50
IV. Schedule of Meetings: January 1, 2011 – December 31, 2011	60

Community Board Public Hearing Notices are available in the Calendar Information Office, Room 2E, 22 Reade Street, New York, N.Y. 10007

The next regular public meeting of the City Planning Commission is scheduled for March 2, 2011 at Spector Hall, 22 Reade Street, New York at 10:00 a.m.

GENERAL INFORMATION

HOW TO PARTICIPATE:

Signing up to speak: Anyone wishing to speak on any of the items listed under "Public Hearing" in this Calendar, is requested to fill out a speaker's slip supplied at the staff desk outside the hearing chambers on the day of the hearing. Speakers on each item will be called in the order these slips are submitted, with the exception that public officials will be allowed to speak first. If a large number of people wish to speak on a particular item, statements will be taken alternating every 30 minutes between those speaking in support of the proposal and those speaking in opposition.

Length of Testimony: In order to give others an opportunity to speak, all speakers are asked to limit their remarks to three minutes.

Written Comments: If you intend to submit a written statement and/or other documents please submit 20 sets of each.

Anyone wishing to present facts or to inform the Commission of their view on an item in this calendar, but who cannot or does not wish to speak at the public hearing, may fill out the form below and return it to the desk outside the hearing chambers or mail their written comments to:

CITY PLANNING COMMISSION Calendar Information Office - Room 2E 22 Reade Street, New York, N.Y. 10007

(Extra copies of this form may be obtained in the Calendar Information Office at the above address.)

Subject				
Date of Hearing			No	
Borough _		ULURP No.:	CD No.:	
Position:	Opposed _			
	In Favor			
Comments:				
Address:				
Address:		Title:		

FEBRUARY 16, 2011

APPROVAL OF MINUTES OF the Regular Meeting of January 26, 2011

I. PUBLIC HEARINGS OF THE FOLLOWING MATTERS TO BE SCHEDULED FOR WEDNESDAY, MARCH 2, 2011 STARTING AT 10:00 A. M. AT SPECTOR HALL, 22 READE STREET NEW YORK, NEW YORK

BOROUGH OF MANHATTAN

No. 1

WEST 129TH STREET

CD 10

C 110068 MMM

IN THE MATTER OF an application submitted by the New York City Housing Authority pursuant to Sections 197-c and 199 of the New York City Charter, and Section 5-430 *et seq.* of the New York City Administrative Code, for an amendment to the City Map involving:

- the elimination, discontinuance and closing of a cul-de-sac in West 129th Street west of Adam Clayton Powell Jr. Boulevard;
- the establishment of West 129th Street westerly thereof; and
- the modification of grades necessitated thereby,

including authorization for any acquisition or disposition of real property related thereto, in accordance with Map No. 30226, dated November 8, 2010 and signed by the Borough President.

Resolution for adoption scheduling March 2, 2011 for a public hearing.

Nos. 2 & 3

SOUTH JAMAICA REZONING

No. 2

CD 12

C 110145 ZMQ

IN THE MATTER OF an application submitted by the Department of City Planning pursuant to Sections 197-c and 201 of the New York City Charter for an amendment of the Zoning Map, Section Nos. 14d, 18c, 18d, 19a and 19b:

- 1. eliminating from within an existing R3-2 District a C1-2 District bounded by:
 - a. 110th Avenue/Brinkerhoff Avenue, 153rd Street, 111th Avenue, and a line 150 feet southwesterly of Sutphin Avenue;
 - b. 112th Avenue, a line 150 feet northeasterly of Sutphin Boulevard, 115th Avenue, Sutphin Boulevard, 115th Avenue, a line 100 feet southwesterly of Sutphin Boulevard, a line 150 feet southeasterly of Linden Boulevard, 149th Street, Linden Boulevard, a line 150 feet southwesterly of Sutphin Boulevard, the southwesterly centerline prolongation of 113th Avenue, and Sutphin Boulevard;
 - c. Foch Boulevard, a line midway between 164th Street and Guy R. Brewer Boulevard, 118th Avenue, Guy R. Brewer Boulevard, a line midway between 118th Road and 119th Avenue, and a line 150 feet southwesterly of Guy R. Brewer Boulevard;
 - d. 121st Avenue, a line 150 feet northeasterly of Sutphin Boulevard, 122nd Avenue, and Sutphin Boulevard;
 - e. a line 100 feet southerly of 123rd Avenue, 142nd Place, Rockaway Boulevard, 143rd Street, a line 100 feet southerly of Rockaway Boulevard, the easterly service road of the Van Wyck Expressway, Rockaway Boulevard, and 140th Street;
 - f. 118th Road, Merrick Boulevard, Victoria Road, Merrill Street, 119th Avenue, and a line 150 feet southwesterly of Merrick Boulevard;
 - g. Garrett Street, Farmers Boulevard, Westgate Street, a line 150 feet easterly of Farmers Boulevard, Bedell Street, Farmers Boulevard, 137th Avenue, and a line 150 feet westerly of Farmers Boulevard; and
 - h. a line 150 feet northerly of 140th Avenue, Southgate Street, 140th Avenue, and Bedell Street;

- eliminating from within an existing R4 District a C1-2 District bounded by 109th Avenue, Guy R. Brewer Boulevard, a line 150 feet southeasterly of 109th Avenue, and Union Hall Street;
- 3. eliminating from within an existing R3-2 District a C1-3 District bounded by 119th Avenue, a line 100 feet southwesterly of Sutphin Boulevard, a line 100 feet southeasterly of 119th Avenue, and a line midway between 147th Street and Sutphin Boulevard;
- 4. eliminating from within an existing R3-2 District a C1-4 District bounded by a line 100 feet northeasterly of Merrick Boulevard, Anderson Road, Merrick Boulevard, and Leslie Road;
- 5. eliminating from within an existing R3A District a C1-4 District bounded a line 300 feet northwesterly of Sunbury Road, a line 100 feet southwesterly of Irwin Place, Sunbury Road, and Merrick Boulevard;
- 6. eliminating from within an existing R4B District a C1-4 District bounded a line 100 feet northeasterly of Merrick Boulevard, Leslie Road, Merrick Boulevard, and Ursina Road;
- 7. eliminating from within an existing R3-2 District a C2-2 District bounded:
 - a. Phroane Avenue, a line 150 feet northeasterly of Guy R. Brewer Boulevard, Linden Boulevard, Dillon Street, a line 150 feet northwesterly of Linden Boulevard, a line 100 feet southwesterly of Guy R. Brewer Boulevard, 112th Road, and Guy R. Brewer Boulevard;
 - b. 115th Avenue, Sutphin Boulevard, 115th Avenue, a line 150 feet northeasterly of Sutphin Boulevard, 116th Avenue, a line 150 feet northeasterly of Sutphin Boulevard, 119th Avenue, Sutphin Boulevard, 119th Avenue, a line 150 feet southwesterly of Sutphin Boulevard, Foch Boulevard, a line 100 feet southwesterly of Sutphin Boulevard, 116th Avenue, 149th Street, a line 200 feet northerly of 116th Avenue, and a line 100 feet westerly of Sutphin Boulevard,
 - c. a line 150 feet northerly of Rockaway Boulevard, 147th Street, Rockaway Boulevard, 150th Street, a line 150 feet southerly of Rockaway Boulevard, and Inwood Street;
 - d. Foch Boulevard, Merrick Boulevard, 118th Road, and a line 150 feet southwesterly of Merrick Boulevard;
 - e. 125th Avenue, Merrick Boulevard, a line perpendicular to the southerly street line of Merrick Boulevard distant 125 feet northwesterly (as measured along the street line) from the point of intersection of the southerly street line of Merrick

Boulevard and the southwesterly street line of Belknap Street, a line 100 feet northeasterly of Mathewson Court, a line 100 feet southeasterly of Farmers Boulevard, Mathewson Court, Farmers Boulevard, and a line 100 feet southwesterly of Merrick Boulevard; and

- f. 137th Avenue, Farmers Boulevard, Bedell Street, a line 150 feet southeasterly of Farmers Boulevard, a line 100 feet northerly of 140th Avenue, Farmers Boulevard, 143rd Road, 174th Street, and a line 150 feet northwesterly of Farmers Boulevard;
- 8. eliminating from within an existing R4 District a C2-2 District bounded by108th Avenue, Sutphin Boulevard, 108th Avenue, a line 100 feet northeasterly of Sutphin Boulevard, 110th Avenue/Brinkerhoff Avenue, a line 150 feet southwesterly of Sutphin Boulevard, the southwesterly prolongation of the southeasterly street line of 109th Avenue, Sutphin Boulevard, 109th Avenue, and a line 150 feet southwesterly of Sutphin Boulevard;
- 9. eliminating from within an existing R6 District a C2-2 District bounded by a line 150 feet northerly of Rockaway Boulevard, a line perpendicular to the southwesterly street line of Sutphin Boulevard and passing through the point of intersection of a line 150 feet northerly of Rockaway Boulevard and a line 100 feet southwesterly of Sutphin Boulevard, Sutphin Boulevard, Rockaway Boulevard, and 147th Street;
- 10. eliminating from within an existing R5B District a C2-3 District bounded by a line 115 feet southeasterly of 116th Avenue, Merrick Boulevard, Foch Boulevard, a line 100 feet southwesterly of Merrick Boulevard, a line 200 feet southeasterly of 116th Avenue, and 171st Street;
- 11. changing from an R3-2 District to an R2 District property bounded by:
 - a. 137th Avenue, Eastgate Plaza, Sloan Street, 139th Avenue, Southgate Plaza, 104th Avenue, Thurston Street, and Westgate Street;
 - b. 137th Avenue, a line 100 feet westerly of Farmers Boulevard, 139th Road, and 175th Street;
 - c. the southwesterly boundary line of the Long Island Railroad right-of way (Old Southern Division), 141st Street and its easterly centerline prolongation, 184th Street, Edgewood Avenue, 140th Avenue, the northwesterly prolongation of the southwesterly street line of 180th Street, a line 100 feet northwesterly of 140th Avenue, a line 150 feet easterly of Farmers Boulevard, a line perpendicular to the northeasterly street line of 182nd Street distant 100 feet southeasterly street line of 182nd Street line of the northeasterly street line of 182nd Street line of Farmers Boulevard, a line midway between Bedell Street and 182nd Street, a line perpendicular to the southwesterly street and 182nd Street and 182nd Street, a line perpendicular to the southwesterly street and 182nd Street and 182nd Street, a line perpendicular to the southwesterly between Bedell Street and 182nd Street, a line perpendicular to the southwesterly between Bedell Street and 182nd Street, a line perpendicular to the southwesterly between Bedell Street and 182nd Street, a line perpendicular to the southwesterly between Bedell Street and 182nd Street, a line perpendicular to the southwesterly between Bedell Street and 182nd Street, a line perpendicular to the southwesterly between Bedell Street and 182nd Street, a line perpendicular to the southwesterly between Bedell Street and 182nd Street, a line perpendicular to the southwesterly between Bedell Street and 182nd Street, a line perpendicular to the southwesterly between Bedell Street and 182nd Street, a line perpendicular to the southwesterly between Bedell Street and 182nd Street, a line perpendicular to the southwesterly between Bedell Street and 182nd Street, a line perpendicular to the southwesterly between Bedell Street and 182nd Street Street Street Bedell Street St

street line of Bedell Street distant 100 feet southeasterly (as measured along the street line) from the point of intersection of the southwesterly street line of Bedell Street and the easterly street line of Farmers Boulevard, Bedell Street, and a line perpendicular to the southwesterly street line of Westgate Street distant 160 feet southeasterly (as measured along the street line) from the point of intersection of the southwesterly street line of Westgate Street and the easterly street line of Farmers Boulevard; and

- d. 137th Avenue, a line midway between 169th Street and 170th Street, 140th Avenue, and a line midway between 167th Street and 168th Street;
- 12. changing from a C8-1 District to an R2 District property bounded by a line 100 feet northwesterly of Merrick Boulevard, a line 260 feet northeasterly of Montauk Street, a line 100 feet southeasterly of Williamson Avenue, and Montauk Street;
- 13. changing from an R3-2 District to an R3-1 District property bounded by:
 - a. Sayres Avenue, the westerly street line of former 166th Street, Linden Boulevard, and Guy R. Brewer Boulevard;
 - b. a line midway between 113th Avenue and Linden Boulevard, 157th Street, 115th Road, and 155th Street;
 - c. Bascom Avenue, 142nd Street, a line midway between Bascom Avenue and Sutter Avenue, a line 100 feet westerly of 143rd Street, 133rd Avenue, 142nd Street, 135th Avenue, a line midway between 140th Street and 142nd Street, 133rd Avenue, a line 100 feet northeasterly of 140th Street, 130th Avenue, a line 150 feet northeasterly of 140th Street, a line perpendicular to the northeasterly street line of 140th Street distant 100 feet south easterly (as measured along the street line) from the point of intersection of the northeasterly street line of 140th Street and the southerly street line of Sutter Avenue, and 140th Street;
 - d. a line 100 feet southerly of Sutter Avenue, 145th Street, 135th Avenue, the westerly boundary line of a park and its northerly and southerly prolongations, 133rd Avenue, and a line midway between 143rd Street and 144th Street;
 - e. 137th Avenue, a line midway 167th Street and 168th Street, 140th Avenue, and Guy R. Brewer Boulevard;
 - f. Eastgate Plaza, Springfield Boulevard, 144th Avenue, 185th Street, a line 465 feet southerly of 141st Avenue, a line 100 feet easterly of 185th Street, a line 100 feet southerly of 141st Avenue, a line 170 feet easterly of 185th Street, 141st Avenue and its easterly centerline prolongation, the southwesterly boundary line of the Long Island Railroad right-of way (Old Southern Division), a line perpendicular

to the southwesterly street line of Westgate Street distant 160 feet southeasterly (as measured along the street line) from the point of intersection of the southwesterly street line of Westgate Street and the easterly street line of Farmers Boulevard, Westgate Street, Thurston Street, 140th Avenue, Southgate Plaza, 139th Avenue, and Sloan Street;

- 14. changing from an R2 District to an R3-2 District property bounded by a line 175 feet northwesterly of 122nd Avenue, a line 110 feet easterly of Farmers Boulevard, a line 110 feet northeasterly of Nellis Street, 122nd Avenue, a line 230 feet southwesterly of Milburn Street, a line 660 feet northwesterly of Nashville Boulevard, Nellis Street, a line 470 feet northwesterly of Nashville Boulevard, Montauk Street and its northwesterly centerline prolongation, and Farmers Boulevard;
- 15. changing from an R5B District to an R3-2 District property bounded by a line 115 feet southeasterly of 116th Avenue, Merrick Boulevard, Foch Boulevard, a line 100 feet southwesterly of Merrick Boulevard, a line 200 feet southeasterly of 116th Avenue, and 171st Street;
- 16. changing from a C8-1 District to an R3-2 District property bounded by:
 - Linden Boulevard, Guy R. Brewer Boulevard, the southwesterly prolongation of a line 100 feet southeasterly of 115th Avenue, and the southwesterly boundary line of the Long Island Railroad right-of way (Old Southern Division); and
 - b. Anderson Road, a line 120 feet northeasterly of Merrick Boulevard, a line midway between Zoller Road and Eveleth Road, and a line 100 feet northeasterly of Merrick Boulevard;
- 17. changing from an M1-1 District to an R3-2 District property bounded by:
 - a. Farmers Boulevard, Montauk Street and its northwesterly centerline prolongation, a line perpendicular to the southwesterly street line of Montauk Street distant 135 feet southeasterly (as measured along the street line) from the point of intersection of the southwesterly street line of Montauk Street and the southeasterly street line of 122nd Avenue, and the northeasterly boundary line of the Long Island Railroad right-of way (Montauk Division); and
 - b. Mars Place, Farmers Boulevard, Sidway Place, and a line 100 feet southeasterly of Eveleth Road;
- 18. changing from an R3-2 District to an R3A District property bounded by:
 - a. 104th Avenue, Remington Street and its southeasterly centerline prolongation, 109th Avenue, 143rd Street, 110th Avenue/Brinkerhoff Avenue, a line 100 feet

southwesterly of Sutphin Avenue, 111th Avenue, a line 150 feet southwesterly of Sutphin Avenue, a line 165 feet southeasterly of 111th Avenue, a line 100 feet southwesterly of Sutphin Avenue, a line 100 feet southeasterly of Linden Boulevard, a line 100 feet northeasterly of 149th Street, a line 100 feet southwesterly and westerly of Sutphin Avenue, 149th Street, 116th Avenue, a line 100 feet southwesterly of Sutphin Avenue, a line perpendicular to the northeasterly street line of 148th Street distant 165 feet northwesterly (as measured along the street line) from the point of intersection of the northeasterly street line of 148th Street and the northerly street line of Foch Boulevard, 148th Street, Foch Boulevard, a line 125 feet southwesterly of Sutphin Avenue, a line 100 feet southeasterly of Foch Boulevard, a line 100 feet southwesterly of Sutphin Avenue, a line 100 feet southeasterly of 119th Avenue, a line 150 feet southwesterly of Sutphin Avenue, 120th Avenue, a line 100 feet northeasterly of 147th Street, a line 100 feet southeasterly of 120th Avenue, a line 80 feet northeasterly of 147th Street, a line 115 feet northwesterly of 123rd Avenue, Sutphin Boulevard, a line 220 feet southeasterly of 123rd Avenue, 147th Street, a line 100 feet northerly of Rockaway Boulevard, 143rd Street, 123rd Avenue, a line 100 feet westerly of 143rd Street, a line 100 feet southerly of 123rd Avenue, 140th Street, Rockaway Boulevard, and the northeasterly service road of the Van Wyck Expressway; and excluding the area bounded by 111th Avenue, 145th Street, a line 425 feet northwesterly of Linden Boulevard, Inwood Street, a line 460 feet northwesterly of Linden Boulevard, a line midway between Inwood Street and 146th Street, a line 300 feet northwesterly of 115th Avenue, Inwood Street, a line 400 feet northwesterly of 115th Avenue, a line midway between 145th Street and Inwood Street, 115th Avenue, 144th Street, Linden Boulevard, 143rd Street, a line 300 feet northwesterly of Linden Boulevard, 144th Street, a line 340 feet northwesterly of Linden Boulevard, and a line midway between 144th Street and 145th Street;

b. 110th Avenue/Brinkerhoff Avenue, a line midway between Union Hall Street and Guy R. Brewer Boulevard, 111th Avenue, a line perpendicular to the northwesterly street line of Claude Avenue distant 115 feet southwesterly (as measured along the street line) from the point of intersection of the northwesterly street line of Claude Avenue and the southwesterly street line of Guy R. Brewer Boulevard, Claude Avenue, a line 100 feet northeasterly of Dillon Street, Mathias Avenue, a line 100 feet southwesterly of Guy R. Brewer Boulevard, the southwesterly boundary line of the Long Island Railroad right-of way (Old Southern Division), Guy R. Brewer Boulevard, 116th Avenue, 157th Street, 116th Avenue, Barron Street, Foch Boulevard, a line 650 feet southwesterly of 155th Street, 118th Avenue, 152nd Street, 119th Avenue, 153rd Street, a line midway between 119th Avenue and 119th Road, a line 100 feet northeasterly of Sutphin Boulevard, a line 125 feet northwesterly of 114th Road, a line 150 feet northeasterly of Sutphin Boulevard, Linden Boulevard, Linden Boulevard, a line 125 feet northwesterly of 114th Road, a line 100 feet northeasterly of sutphin Boulevard, a line 100 feet northeasterly of Sutphin Boulevard, a line 100 feet northeasterly of Sutphin Boulevard, a line 100 feet

northeasterly of Sutphin Boulevard; and <u>excluding</u> the area bounded a line midway between 113th Avenue and Linden Boulevard, 157th Street, 115th Road, and 155th Street;

- c. 110th Avenue/Brinkerhoff Avenue, a line 100 feet southwesterly of Merrick Boulevard, 111th Avenue, 170th Street, Sayres Avenue, Merrick Boulevard, 113th Avenue, a line 130 feet southwesterly of Merrick Boulevard, Linden Boulevard, 170th Street, a line 200 feet southeasterly of Linden Boulevard, a line 100 feet southwesterly of Merrick Boulevard, 171st Street, a line 100 feet northwesterly of Foch Boulevard, a line midway between 170th Street and 171st Street, a line 280 feet northwesterly of Foch Boulevard, 170th Street, a line 310 feet northwesterly of Foch Boulevard, 169th Street, a line 195 feet southeasterly of 116th Avenue, 168th Street, 116th Avenue, 167th Street, Foch Boulevard, Smith Street, a line 100 feet southeasterly of Foch Boulevard, a line midway between 169th Street and 170th Street, a line 100 feet northwesterly of 118th Avenue, 170th Street, a line midway between Foch Boulevard and 118th Avenue, a line 100 feet southwesterly of Merrick Boulevard, a line 100 feet southeasterly of 119th Avenue, Merrill Street, a line midway between 119th Avenue and 119th Road and its southwesterly prolongation, a line 100 feet southwesterly of Ring Place, 120th Avenue, 172nd Street, a line midway between Victoria Drive and Amelia Road, a line 100 feet southwesterly of Merrill Street, Victoria Drive, Merrill Street, Victoria Road, a line 100 feet northeasterly of Merrill Street, a line 150 feet northwesterly of Baisley Boulevard, Merrill Street, a line 160 feet southeasterly of Brocher Road, a line 100 feet southwesterly of Merrill Street, a line 100 feet southeasterly of Brocher Road, a line 440 feet southwesterly of Merrill Street, a line 75 feet southeasterly of Brocher Road, 172nd Street, Baisley Boulevard, the southwesterly boundary line of the Long Island Railroad right-of way (Old Southern Division), 120th Avenue, Bedell Street, 168th Street, Baisley Boulevard, 167th Street, a line 190 feet northwesterly of Baisley Boulevard, 166th Street, Baisley Boulevard, Lakeview Lane, 122nd Avenue, Lake View Boulevard East, 118th Avenue, Long Street, Foch Boulevard, a line 100 feet southwesterly of Guy R. Brewer Boulevard, 118th Avenue, Guy R. Brewer Boulevard, 119th Avenue, a line 100 feet southwesterly of 164th Street, Foch Boulevard, the southwesterly boundary line of the Long Island Railroad right-of way (Old Southern Division), Guy R. Brewer Boulevard, a line 100 feet southeasterly of 115th Avenue, Marsden Street, 115th Avenue, 165th Street, Linden Boulevard, 167th Street, Sayres Avenue, a line 100 feet northeasterly of Guy R. Brewer Boulevard, 110th Road, and a line midway between Guy R. Brewer Boulevard and 164th Street;
- d. 125th Avenue, a line 620 feet southwesterly of Merrill Street, a line 75 feet northwesterly of 125th Avenue, a line 475 feet southwesterly of Merrill Street, a line 100 feet northwesterly of 125th Avenue, a line 290 feet southwesterly of Merrill Street, 124th Avenue and its northeasterly centerline prolongation, a line 290 feet northwesterly of Merrill Street, a line 100 feet northwesterly of 125th

Avenue, a line 235 feet northeasterly of Merrill Street, 125th Avenue, a line 700 feet northeasterly of 174th Place, a line midway between 125th Avenue and 126th Avenue, a line 785 feet northeasterly of 174th Place, 126th Avenue, a line 895 feet northeasterly of 174th Place, a line midway between 126th Avenue and 127th Avenue, a line 875 feet northeasterly of 174th Place, 127th Avenue, a line 100 feet northeasterly of 177th Street, 129th Avenue, a line 60 feet southwesterly of the northwesterly centerline prolongation of 178th Place, a line midway between 129th Avenue and 130th Avenue, 176th Street, 129th Avenue, 172nd Street, 126th Avenue and 130th Avenue, 176th Street, 129th Avenue, 172nd Street, 126th Avenue

- e. Farmers Boulevard, Mathewson Court, a line 90 feet southeasterly of Farmers Boulevard, a line 100 feet northeasterly of Mathewson Court, a line perpendicular to the southwesterly street line of Merrick Boulevard distant 125 feet northwesterly (as measured along the street line) from the point of intersection of the southwesterly street line of Merrick Boulevard and the southwesterly street line of Belknap Street, Merrick Boulevard, Belknap Street, 137th Avenue, and Westgate Street;
- f. 134th Road, Bedell Street, the northeasterly prolongation of the southeasterly street line of 134th Road, the southwesterly boundary line of the Long Island Railroad right-of way (Old Southern Division), the southwesterly centerline prolongation of 133rd Road, Garrett Street, a line 100 feet northwesterly of Farmers Boulevard, 137th Avenue, and 173rd Street;
- g. 140th Avenue, 175th Street, 139th Road, Farmers Boulevard, 140th Avenue, 182nd Street, 141st Avenue, a line 170 feet northeasterly of 185th Street, a line 100 feet southeasterly of 141st Avenue, a line 100 feet northeasterly of 185th Street, a line 465 feet southeasterly of 141st Avenue, 185th Street, 144th Avenue, Springfield Boulevard, North Conduit Avenue, and Guy R. Brewer Boulevard; and
- h. a line perpendicular to the southwesterly street line of 140th Street distant 100 feet southeasterly (as measured along the street line) from the point of intersection of the southwesterly street line of 140th Street and the southerly street line of Rockaway Boulevard, a line 100 feet northerly of Bascom Avenue, a line 100 feet westerly of 143rd Street, Bascom Avenue, 143rd Street, a line 100 feet southerly of Rockaway Boulevard, 150th Street, North Conduit Avenue, the southerly prolongation of the westerly street line of Inwood Street, 135th Avenue, 145th Street, 133rd Avenue, 145th Street, a line 100 feet southerly of Sutter Avenue, a line midway between 143rd Street and 144th Street, 133rd Avenue, the westerly boundary line of a park and its northerly and southerly prolongations, 135th Avenue, 142nd Street, 133rd Avenue, a line 100 feet westerly of 143rd Street, a line midway between Bascom Avenue and Sutter Avenue, 142nd Street, Bascom Avenue, 140th Street, a line perpendicular to the northeasterly street line of 140th Street line line perpendicular to the northeasterly street line of 140th Street distant 100 feet south easterly (as measured along the street line) from the

point of intersection of the northeasterly street line of 140th Street and the southerly street line of Sutter Avenue, a line 150 feet northeasterly of 140th Street, 130th Avenue, a line 100 feet northeasterly of 140th Street, 133rd Avenue, a line midway between 140th Street and 142nd Street, 135th Avenue, a line 115 feet westerly of 142nd Street, North Conduit Avenue, 140th Street, 135th Avenue, and the northeasterly service road of the Van Wyck Expressway;

- 19. changing from an R4 District to an R3A District property bounded by 109th Avenue, a line 100 feet southwesterly of Merrick Boulevard, 110th Avenue/Brinkerhoff Avenue, and a line midway between Guy R Brewer Boulevard and 164th Street;
- 20. changing from a C8-1 District to an R3A District property bounded by a line 150 feet northwesterly of Baisley Boulevard, a line 100 feet northeasterly of Merrill Street, a line perpendicular to the northeasterly street line of Merrill Street distant 90 feet northwesterly (as measured along the street line) from the point of intersection of the northeasterly street line of Merrill Street and the northwesterly street line of Baisley Boulevard, and Merrill Street;
- 21. changing from an R3-2 District to an R3X District property bounded by:
 - a. a line midway between 119th Avenue and 119th Road, 155th Street, 125th Avenue, Sutphin Boulevard, 122nd Avenue, and a line 100 feet northeasterly of Sutphin Boulevard; and
 - b. a line midway between 129th Avenue and 130th Avenue, the northwesterly centerline prolongation of 178th Place, 130th Avenue, a line 100 feet northeasterly of 178th Place, a line midway between 130th Avenue and 130th Road, a line 200 feet northeasterly of 178th Place, 130th Road, a line 260 feet northeasterly of 178th Place, Farmers Boulevard, Garrett Street, and 176th Street;
- 22. changing from an R4 District to an R4-1 District property bounded by:
 - a line 100 feet southeasterly of Liberty Avenue, a line 100 feet southwesterly of Sutphin Boulevard, Lakewood Avenue, Inwood Street, 110th Avenue/Brinkerhoff Avenue, 143rd Street, 109th Avenue, and Remington Street and its southeasterly centerline prolongation;
 - b. 108th Avenue, 155th Street, 110th Avenue/Brinkerhoff Avenue, and a line 100 feet northeasterly of Sutphin Boulevard; and
 - c. 107th Avenue, 166th Street, Hendrickson Place, a line 100 feet southwesterly of Merrick Boulevard, 108th Avenue, 167th Street, 108th Road, a line perpendicular to the southerly street line of 108th Road distant 100 feet westerly (as measured along the street line) from the point of intersection of the southerly street line of

108th Road and the southwesterly street line of 169th Place, 108th Drive and its westerly centerline prolongation, a line 100 feet southwesterly of Merrick Boulevard, 109th Avenue, and a line midway between 164th Street and Guy R. Brewer Boulevard;

- 23. changing from an R4 District to an R4A District property bounded by 108th Avenue, the southwesterly boundary line of the Long Island Railroad right-of way (Old Southern Division), 110th Avenue/Brinkerhoff Avenue, and 155th Street;
- 24. changing from an R4 District to an R5 District property bounded by 108th Avenue, 160th Street, 109th Avenue, Union Hall Street, 110th Avenue/Brinkerhoff Avenue, and the southwesterly boundary line of the Long Island Railroad right-of way (Old Southern Division);
- 25. changing from an R3-2 District to an R5B District property bounded by:
 - a. Foch Boulevard, Merrick Boulevard, a line 150 feet northwesterly of Baisley Boulevard, a line 100 feet northeasterly of Merrill Street, Victoria Road, Merrill Street, a line 100 feet southeasterly of 119th Avenue, and a line 100 feet southwesterly of Merrick Boulevard; and
 - b. a line 75 feet southeasterly of Brocher Road, a line 440 feet southwesterly of Merrill Street, a line 100 feet southeasterly of Brocher Road, a line 100 feet southwesterly of Merrill Street, a line 160 feet southeasterly of Brocher Road, Merrill Street, Baisley Boulevard, 124th Avenue, a line 290 feet southwesterly of Merrill Street, a line 100 feet northwesterly of 125th Avenue, a line 185 feet southwesterly of Merrill Street, a line 75 feet northwesterly of 125th Avenue, a line 620 feet southwesterly of Merrill Street, 125th Avenue, and 172nd Street;
- 26. changing from an R4 District to an R5B District property bounded by 104th Road, a line midway between 164th Street and 164th Place, a line 100 feet northwesterly of 107th Avenue, and a line midway between Guy R. Brewer Boulevard and 164th Street;
- 27. changing from a C8-1 District to an R5B District property bounded by:
 - a. Merrick Boulevard, Baisley Boulevard, Merrill Street, a line perpendicular to the northeasterly street line of Merrill Street distant 90 feet northwesterly (as measured along the street line) from the point of intersection of the northeasterly street line of Merrill Street and the northwesterly street line of Baisley Boulevard, a line 100 feet northeasterly of Merrill Street, and a line 150 feet northwesterly of Baisley Boulevard; and
 - b. Baisley Boulevard, Merrill Street, and 124th Avenue;

- 28. changing from an R3-2 District to an R5D District property bounded by:
 - a. 110th Avenue/Brinkerhoff Avenue, a line 100 feet northeasterly of Sutphin Boulevard, Linden Boulevard, a line 150 feet northeasterly of Sutphin Boulevard, a line 125 feet northwesterly of 114th Road, a line 100 feet northeasterly of Sutphin Boulevard, 115th Avenue, a line 100 feet northeasterly of Sutphin Boulevard, 122nd Avenue, Sutphin Boulevard, 120th Avenue, a line 150 feet southwesterly of Sutphin Boulevard, a line 100 feet southeasterly of 119th Avenue, a line 100 feet southwesterly of Sutphin Boulevard, a line 100 feet southeasterly of Foch Boulevard, a line 125 feet southwesterly of Sutphin Boulevard, Foch Boulevard, 148th Street, a line perpendicular to the northeasterly street line of 148th Street distant 165 feet northwesterly (as measured along the street line) from the point of intersection of the northeasterly street line of 148th Street and the northerly street line of Foch Boulevard, a line 100 feet southwesterly of Sutphin Boulevard, 116th Avenue, 149th Street, a line 100 feet westerly of Sutphin Boulevard, a line 100 feet southwesterly of Sutphin Boulevard, a line 100 feet northeasterly of 149th Street, a line 100 feet southeasterly of Linden Boulevard, a line 100 feet southwesterly of Sutphin Boulevard, a line 165 feet southeasterly of 111th Avenue, a line 125 feet southwesterly of Sutphin Boulevard, 111th Avenue, and a line 100 feet southwesterly of Sutphin Boulevard;
 - b. Rockaway Boulevard, 140th Street, a line 100 feet southerly of 123rd Avenue, a line 100 feet easterly of 143rd Street, 123rd Avenue, 143rd Street, a line 100 feet northerly of Rockaway Boulevard, 147th Street, Rockaway Boulevard, 150th Street, a line 100 feet southerly of Rockaway Boulevard, 143rd Street, Bascom Avenue, a line 100 feet westerly of 143rd Street, a line 100 feet northerly of Bascom Avenue, a line perpendicular to the southwesterly street line of 140th Street distant 100 feet southeasterly (as measured along the street line) from the point of intersection of the southwesterly street line of 140th Street and the southerly street line of Rockaway Boulevard, and the northeasterly service road of the Van Wyck Expressway; and
 - c. the northeasterly centerline prolongation of 124th Avenue, Merrick Boulevard, Leslie Road, a line 70 feet northeasterly of Merrick Boulevard, Selover Road, a line 80 feet northeasterly of Merrick Boulevard, Anderson Road, Merrick Boulevard, a line perpendicular to the southwesterly street line of Merrick Boulevard distant 125 feet northwesterly (as measured along the street line) from the point of intersection of the southwesterly street line of Merrick Boulevard and the southwesterly street line of Belknap Street, a line 100 feet northeasterly of Mathewson Court, a line 90 feet southeasterly of T78th Place, 130th Road, a line 200 feet northeasterly of 178th Place, 130th Avenue and 130th Road, a line 100 feet northeasterly of 178th Place, 130th Avenue, the northwesterly

centerline prolongation of 178th Place, a line midway between 129th Avenue and 130th Avenue, a line 60 feet southwesterly of the northwesterly centerline prolongation of 178th Place, 129th Avenue, a line 100 feet northeasterly of 177th Street, 127th Avenue, a line 875 feet northeasterly of 174th Place, a line midway between 126th Avenue and 127th Avenue, a line 895 feet northeasterly of 174th Place, 126th Avenue, a line 785 feet northeasterly of 174th Place, a line midway between 125th Avenue, a line 785 feet northeasterly of 174th Place, a line midway between 125th Avenue and 126th Avenue, a line 700 feet northeasterly of 174th Place, 125th Avenue, a line 235 feet northeasterly of Merrill Street, a line 100 feet northwesterly of 125th Avenue, and a line 190 feet northeasterly of Merrill Street;

- 29. changing from an R3A District to an R5D District property bounded by a line 300 feet northwesterly of Sunbury Road, a line 100 feet southwesterly of Irwin Place, Sunbury Road, and Merrick boulevard;
- 30. changing from an R4 District to an R5D District property bounded by:
 - a. 108th Avenue, Sutphin Boulevard, 108th Avenue, a line 100 feet northeasterly of Sutphin Boulevard, 110th Avenue/Brinkerhoff Avenue, and a line 100 feet southwesterly of Sutphin Boulevard; and
 - b. a line 100 feet northwesterly of 109th Avenue, a line midway between Union Hall Street and Guy R. Brewer Boulevard, 109th Avenue, and Union Hall Street;
- 31. changing from an R4B District to an R5D District property bounded by Sunbury Road, a line midway between Merrick Boulevard and Irwin Place, Leslie Road, and Merrick Boulevard;
- 32. changing from a C8-1 District to an R5D District property bounded by:
 - a. Baisley Boulevard, Irwin Place and its northwesterly centerline prolongation, a line 300 feet northwesterly of Sunbury Road, Merrick Boulevard, 124th Avenue and its northeasterly centerline prolongation, and Merrill Street; and
 - b. Anderson Road, a line 100 feet northeasterly of Merrick Boulevard, Eveleth Road, and Merrick Boulevard;
- 33. establishing within a proposed R3-1 District a C1-2 District bounded by 137th Avenue, a line 150 feet northeasterly of Guy R. Brewer Boulevard, 140th Avenue, and Guy R. Brewer Boulevard;
- 34. establishing within a proposed R3-2 District a C1-2 District bounded by a line 175 feet northwesterly of 122nd Avenue, a line 110 feet easterly of Farmers Boulevard, a line 110 feet northeasterly of Nellis Street, 122nd Avenue, Nellis Street, and Farmers Boulevard;

- 35. establishing within a proposed R2 District a C1-3 District bounded by:
 - a line 100 feet northwesterly of 140th Avenue, the southwesterly boundary line of the Long Island Railroad right-of way (Old Southern Division), 140th Avenue, and Bedell Street; and
 - b. a line 100 feet northwesterly of 140th Avenue, a line midway between Thurston Street and Southgate Street, 140th Avenue, and Thurston Street;
- 36. establishing within a proposed R3-1 District a C1-3 District bounded by a line 100 feet northwesterly of 140th Avenue, Westgate Street, Thurston Street, 140th Avenue, and the southwesterly boundary line of the Long Island Railroad right-of way (Old Southern Division);
- 37. establishing within an existing R3-2 District a C1-3 District bounded by:
 - a. Foch Boulevard, a line 100 feet southwesterly of 164th Street, 119th Avenue, Guy r. Brewer Boulevard, 118th Avenue, and a line 100 feet southwesterly of Guy R. Brewer Boulevard;
 - b. Garrett Street, Farmers Boulevard, Westgate Street, a line perpendicular to the southwesterly street line of Westgate Street distant 160 feet southeasterly (as measured along the street line) from the point of intersection of the southwesterly street line of Westgate Street and the easterly street line of Farmers Boulevard, Bedell Street, a line perpendicular to the southwesterly street line of Bedell Street distant 100 feet southeasterly (as measured along the street line) from the point of intersection of the southwesterly street line of Bedell Street and the easterly street line of Farmers Boulevard, a line midway between Bedell Street and 182nd Street, a line perpendicular to the northeasterly street line of 182nd Street distant 100 feet southeasterly (as measured along the street line) from the point of intersection of the northeasterly street line of 182nd Street and the easterly street line of Farmers Boulevard, 182nd Street, a line 150 feet easterly of Farmers Boulevard, a line 100 feet northwesterly of 140th Avenue, the northwesterly prolongation of the southwesterly street line of 180th Street, 140th Avenue, Farmers Boulevard, 139th Road, and a line 100 feet westerly of Farmers Boulevard:
 - 38. establishing within a proposed R3-2 District a C1-3 District bounded by a line 100 feet northwesterly of Farmers Boulevard, a line midway between Mars Place and Sidway Place, Farmers Boulevard, and Sidway Place;
 - 39. establishing within a proposed R3A District a C1-3 District bounded by:
 - a. Linden Boulevard, Meyer Avenue, and 157th Street;

- b. a line 115 feet northwesterly of 123rd Avenue, Sutphin Boulevard, 123rd Avenue, and a line 100 feet southwesterly of Sutphin Boulevard; and
 - c. 122nd Avenue, a line 100 feet northeasterly of Guy R. Brewer Boulevard, Baisley Boulevard, 161st Place, a line 100 feet northwesterly of Baisley Boulevard, and a line 100 feet southwesterly of Guy R. Brewer Boulevard;
- 40. establishing within an existing R3X District a C1-3 District bounded by Baisley Boulevard, Guy R. Brewer Boulevard, 128th Avenue, and a line perpendicular to the northwesterly street line of 128th Avenue distant 210 feet southwesterly (as measured along the street line) from the point of intersection of the northwesterly street line of 128th Avenue and the southwesterly street line of Guy R. Brewer Boulevard;
- 41. establishing within an existing R4 District a C1-3 District bounded by 109th Avenue, Guy R. Brewer Boulevard, a line 110 feet southeasterly of 109th Avenue, and a line 100 feet southwesterly of Guy R. Brewer Boulevard;
- 42. establishing within a proposed R5B District a C1-3 District bounded by:
 - Foch Boulevard, Merrick Boulevard, Victoria Road, Merrill Street, a line 100 feet southeasterly of 119th Avenue, and a line 100 feet southwesterly of Merrick Boulevard; and
 - b. a line 120 feet southeasterly of Victoria Road, Merrick Boulevard, Baisley Boulevard, Merrill Street, 124th Avenue, a line 290 feet southwesterly of Merrill Street, a line 100 feet northwesterly of 125th Avenue, a line 475 feet southwesterly of Merrill Street, a line 75 feet northwesterly of 125th Avenue, a line 620 feet southwesterly of Merrill Street, 125th Avenue, 172nd Street, a line 75 feet southeasterly of Brocher Road, a line 440 feet southwesterly of Merrill Street, a line 100 feet southeasterly of Brocher Road, a line 100 feet southwesterly of Brocher Road, a line 100 feet southwesterly of Brocher Road, a line 100 feet southwesterly of Merrill Street, a line 160 feet southeasterly of Brocher Road, Merrill Street, a line perpendicular to the northeasterly street line of Merrill Street and the northwesterly street line of the northeasterly street line 100 feet northwesterly street line of Merrill Street and the northwesterly street line of Baisley Boulevard, and a line 100 feet northeasterly of Brocher Road, a line 100 feet street line of Merrill Street and the northwesterly street line of Baisley Boulevard, and a line 100 feet northeasterly of Merrill Street, street line of Merrill Street and the northwesterly street line of Merrill Street and the northwesterly street line of Merrill Street line of Merrill Street line of Merrill Street line of Merrill Street line Network line 100 feet northwesterly street line of Merrill Street line Network l
- 43. establishing within a proposed R5D District a C1-3 District bounded by:
 - a. 110th Avenue/Brinkerhoff Avenue, a line 100 feet northeasterly of Sutphin Boulevard, 111th Avenue, a line 100 feet southwesterly of Sutphin Boulevard, a line midway between 110th Road and 111th Avenue, Sutphin Boulevard, 110th Road, and a line 100 feet southwesterly of Sutphin Boulevard;

- b. 112th Avenue, Sutphin Boulevard, 112th Avenue, a line 100 feet northeasterly of Sutphin Boulevard, Linden Boulevard, a line 150 feet northeasterly of Sutphin Boulevard, a line 125 feet northwesterly of 114th Road, a line 100 feet northeasterly of Sutphin Boulevard, 115th Avenue, Sutphin Boulevard, 115th Avenue, a line 100 feet southwesterly of Sutphin Boulevard, a line 100 feet northeasterly of 149th Street, a line 100 feet southeasterly of Linden Boulevard, and a line 100 feet southwesterly of Sutphin Boulevard;
- c. 119th Avenue, a line 100 feet northeasterly of Sutphin Boulevard, 119th Road, and Sutphin Boulevard;
- d. 120th Avenue, a line 100 feet northeasterly of Sutphin Boulevard, 122nd Avenue, and Sutphin Boulevard;
- e. Rockaway Boulevard, 140th Street, a line 100 feet southerly of 123rd Avenue, 142nd Place, Rockaway Boulevard, 143rd Street, Bascom Avenue, a line 100 feet westerly of 143rd Street, a line 100 feet northerly of Bascom Avenue, a line perpendicular to the southwesterly street line of 140th Street distant 100 feet southeasterly (as measured along the street line) from the point of intersection of the southwesterly street line of 140th Street and the southerly street line of Rockaway Boulevard, and the northeasterly service road of the Van Wyck Expressway;
- f. Baisley Boulevard, Irwin Place, a line 300 feet northwesterly of Sunbury Road, a line 100 feet southwesterly of Irwin Place, Sunbury Road, a line midway between Irwin Place and Merrick Boulevard, a line 100 feet southeasterly of Sunbury Road, and Merrick Boulevard; and
- g. Ursina Road, a line midway between Irwin Place and Merrick Boulevard, Leslie Road, a line 70 feet northeasterly of Merrick Boulevard, Selover Road, a line 80 feet northeasterly of Merrick Boulevard, Anderson Road, a line 100 feet northeasterly of Merrick Boulevard, Eveleth Road, and Merrick Boulevard;
- 44. establishing within a proposed R5D District a C1-4 District bounded by a line 100 feet northwesterly of 109th Avenue, a line midway between Union Hall Street and Guy R. Brewer Boulevard, 109th Avenue, and Union Hall Street;
- 45. establishing within an existing R3-2 District a C2-3 District bounded by 112th Road, Guy R. Brewer Boulevard, Phroane Avenue, a line 100 feet northeasterly of Guy R. Brewer Boulevard, Sayres Avenue, Guy R. Brewer Boulevard, Linden Boulevard, and a line 100 feet southwesterly of Guy R. Brewer Boulevard; and

- 46. establishing within a proposed R5D District a C2-3 District bounded by:
 - a. 108th Avenue, a line 100 feet northeasterly of Sutphin Boulevard, 110th Avenue/Brinkerhoff Avenue, and a line 100 feet southwesterly of Sutphin Boulevard;
 - b. 111th Avenue, Sutphin Boulevard, a line 165 feet southeasterly of 111th Avenue, and a line 125 feet southwesterly of Sutphin Boulevard;
 - c. 115th Avenue, Sutphin Boulevard, 115th Avenue, a line 100 feet northeasterly of Sutphin Boulevard, 119th Avenue, a line 100 feet southwesterly of Sutphin Boulevard, a line 100 feet southeasterly of Foch Boulevard, a line 125 feet southwesterly of Sutphin Boulevard, Foch Boulevard, 148th Street, a line perpendicular to the northeasterly street line of 148th Street distant 165 feet northwesterly (as measured along the street line) from the point of intersection of the northeasterly street line of 148th Street and the northwesterly street line of Foch Boulevard, a line 100 feet southwesterly of Sutphin Boulevard, 116th Avenue, 149th Street, and a line 100 feet westerly and southwesterly of Sutphin Boulevard;
 - d. Rockaway Boulevard, 145th Street, a line 100 feet southerly of Rockaway Boulevard, and 144th Street;
 - e. a line 100 feet northerly of Rockaway Boulevard, 147th Street, Rockaway Boulevard, 150th Street, a line 100 feet southerly of Rockaway Boulevard, and Inwood Street; and
 - Baisley Boulevard, Merrick Boulevard, a line perpendicular to the southerly f. street line of Merrick Boulevard distant 125 feet northwesterly (as measured along the street line) from the point of intersection of the southerly street line of Merrick Boulevard and the southwesterly street line of Belknap Street, a line 100 feet northeasterly of Mathewson Court, a line 90 feet southeasterly of Farmers Boulevard, Mathewson Court, a line 260 feet northeasterly of 178th Place. 130th Road, a line 200 feet northeasterly of 178th Place, a line midway between 130th Avenue and 130th Road, a line 100 feet northeasterly of 178th Place, 130th Avenue, the northwesterly centerline prolongation of 178th Place. a line midway between 129th Avenue and 130th Avenue, a line 60 feet southwesterly of the northwesterly centerline prolongation of 178th Place, 129th Avenue, a line 100 feet northeasterly of 177th Street, 127th Avenue, a line 875 feet northeasterly of 174th Place, a line midway between 126th Avenue and 127th Avenue, a line 895 feet northeasterly of 174th Place, 126th Avenue, a line 785 feet northeasterly of 174th Place, a line midway between 125th Avenue and 126th Avenue, a line 700 feet northeasterly of 174th Place, 125th Avenue, a line 235 feet northeasterly of Merrill Street, a line 100 feet

northwesterly of 125th Avenue, a line 190 feet northeasterly of Merrill Street, 124th Avenue and its northeasterly centerline prolongation, and Merrill Street;

as shown in a diagram (for illustrative purposes only dated November 29, 2010 and subject to the conditions of CEQR Declaration E-266.

Resolution for adoption scheduling March 2, 2011 for a public hearing.

No. 3

CD 12

N 110146 ZRQ

IN THE MATTER OF an application submitted by the Department of City Planning pursuant to Section 201 of the New York City Charter for an amendment of the Zoning Resolution of the City of New York, relating to Article VI, Chapter 3 (Special Regulations Applying to FRESH Food Stores) and Article 1, Chapter 1 (Title, Establishment of Controls and Interpretation of Regulations).

PROPOSED TEXT AMENDMENT TO FRESH FOOD STORES IN COMMUNITY DISTRICT 12, BOROUGH OF QUEENS

Matter in <u>underline</u> is new, to be added; Matter in strikeout is old, to be deleted; Matter within # # is defined in Section 12-10; * * indicates where unchanged text appears in the Zoning Resolution

ARTICLE 1: GENERAL PROVISIONS

Chapter 1 Title, Establishment of Controls and Interpretation of Regulations

* * *

11-151 Special requirements for properties in the Borough of Queens

(a) The following site, Block 9898, Lots 1 and 117, shall be subject to the provisions of Section 11-15 (Environmental Requirements) governing (E) designations. The City Environmental Quality Review (CEQR) Declarations for these sites shall be listed in

<u>Appendix C (City Environmental Quality Review (CEQR) Environmental Designations)</u> of the Zoning Resolution.

- (b) The following special requirements shall apply to a #development#, #enlargement# or change of #use# for properties in the Borough of Queens located within the areas described in the following paragraphs (a)(1) through (e)(5) of this Section:
 - (a)(1) The regulations of an R4 District shall apply within an area bounded by Liberty Avenue, 170th Street, a line 100 feet southeasterly of Liberty Avenue, and a line 100 feet southwesterly of 168th Place.
 - (b)(2) The regulations of a C8-1 District shall apply within an area bounded by Liberty Avenue, a line 100 feet southwesterly of 168th Place, a line 150 feet northwesterly of 104th Avenue, and Merrick Boulevard.
 - (c)(3) The regulations of an M1-1 District shall apply within an area bounded by Liberty Avenue, Sutphin Boulevard, 105th Avenue, a line 50 feet southwesterly of 148th Street, a line 100 feet northwesterly of 105th Avenue, and a line 150 feet northeasterly of Sutphin Boulevard.
 - (d)(4) The regulations of an R6 District with a C2-2 District overlay shall apply within an area bounded by 163rd Street, a line perpendicular to 163rd Street passing through a point distant 109.42 feet as measured along the easterly #street line# of 163rd Street from the intersection of the southeasterly line of Hillside Avenue and the northeasterly line of 163rd Street, a line 86 feet northeasterly of 163rd Street, a line perpendicular to 163rd Street passing through a point 146.92 feet distant as measured along the easterly #street line# of 163rd Street from the intersection of the southeasterly line of Hillside Avenue and the northeasterly line of 163rd Street.
 - (e)(5) The regulations of a C8-1 District shall apply within an area bounded by Hillside Avenue, a line 388 feet westerly of 144th Street, a line 100 feet northwesterly of 88th Avenue, a line 100 feet northeasterly of 139th Street, a line 120 feet northwesterly of 88th Avenue, a line 60 feet northeasterly of 139th Street, a line 70 feet southeasterly of Hillside Avenue, and 139th Street; and within an area bounded by Queens Boulevard, Hillside Avenue, 139th Street, a line 100 feet southeasterly of Hillside Avenue, a line midblock between 139th Street and Queens Boulevard, a line perpendicular to Queens Boulevard passing through a point distant 140 feet as measured along the northeasterly #street line# of Queens Boulevard from the intersection of the southeasterly line of Hillside Avenue and the northeasterly line of Queens Boulevard.

However, in the event that the Chairperson of the City Planning Commission, based on consultation with the Department of Environmental Protection of the City of New York, provides a certificate of no effect to the Department of Buildings with regard to industrial air emissions for an area described in this Section, the regulations of the zoning districts designated on the #zoning map# shall apply to any #development#, #enlargement# or change of #use# within such area, to the extent permitted under the terms of the certificate of no effect.

* * *

20

Article VI

Special Regulations Applicable to Certain Areas

Chapter 3

Special Regulations Applying to FRESH Food Stores

63-02

Applicability

The regulations of all other chapters of this Resolution are applicable, except as superseded, supplemented or modified by the provisions of this Chapter. In the event of a conflict between the provisions of this Chapter and other regulations of this Resolution, the provisions of this Chapter shall control.

- (a) The provisions of this Chapter shall apply to all #commercial# and #manufacturing districts# in the following areas, except as provided in paragraph (b) of this section:
 - (4) In the Borough of Queens, #Special Downtown Jamaica District#, and portions of <u>Community District 12 outside of the</u> #Special Downtown Jamaica District#, <u>except those portions shown on Map 5 in Appendix A of this Chapter;</u>

63-25

Required Accessory Off-street Parking Spaces in Certain Districts

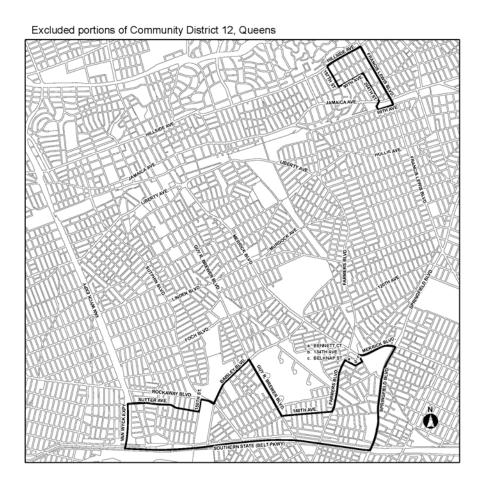
(b) In the Borough of Brooklyn, in those portions of Community District 5 located south of Flatlands Avenue and east of the centerline prolongation of Schenck Avenue, and in the Borough of Queens, where applicable in Community District 12 outside of the #Special Downtown Jamaica District#, a #FRESH food store# shall provide #accessory# off-#street# parking spaces as required for #uses# in parking category B in the applicable #Commercial# and #Manufacturing Districts#.

* * *

Appendix A FRESH Food Store Designated Areas: Excluded Portions

* * *





Resolution for adoption scheduling March 2, 2011 for a public hearing.

BOROUGH OF STATEN ISLAND

No. 4

UNION AVENUE REZONING

CD 1

C 100118 ZMR

IN THE MATTER OF an application submitted by 647-649 Washington Avenue, LLC pursuant to Sections 197-c and 201 of the New York City Charter for an amendment of the Zoning Map, Section No. 20c by changing from an M1-1 District to an R3A District property bounded by the southerly boundary line of a Railroad Right-Of-Way, Union Avenue, Leyden Avenue, and Harbor Road, as shown on a diagram (for illustrative purposes only) dated November 15, 2010 and subject to the conditions of CEQR Declaration E-265.

Resolution for adoption scheduling March 2, 2011 for a public hearing.

II. REPORTS

BOROUGH OF THE BRONX

No. 5

2311 TIEBOUT AVENUE

CD 5

C 110091 HAX

IN THE MATTER OF an application submitted by the Department of Housing Preservation and Development (HPD):

- 1) pursuant to Article 16 of the General Municipal Law of New York State for:
 - a) the designation of property located at 2311 Tiebout Avenue (Block 3146, Lot 67) as an Urban Development Action Area; and
 - b) an Urban Development Action Area Project for such area; and
- 2) pursuant to Section 197-c of the New York City Charter for the disposition of such property to a developer to be selected by HPD;

to facilitate development of a 7-story building with approximately 20 dwelling units to be developed under the Department of Housing Preservation and Development's Low Income Rental Program.

(On January 5, 2011, Cal. No. 1, the Commission scheduled January 26, 2011 for a public hearing. On January 26, 2011, Cal. No. 14, the hearing was closed.)

For consideration.

Nos. 6, 7 & 8

COURTLANDT CRESCENT/MELROSE COMMONS

No. 6

CD 3

C 110114 HUX

IN THE MATTER OF an application submitted by the Department of Housing Preservation and Development (HPD) pursuant to Section 505 of Article 15 of the General Municipal (Urban

Renewal) Law of New York State and Section 197-c of the New York City Charter for the second amendment to the Melrose Commons Urban Renewal Plan for the Melrose Commons Urban Renewal Area.

(On January 5, 2011, Cal. No. 5, the Commission scheduled January 26, 2011 for a public hearing. On January 26, 2011, Cal. No. 18, the hearing was closed.)

For consideration.

No. 7

CD 3

C 110115 ZMX

IN THE MATTER OF an application submitted by the NYC Department of Housing Preservation and Development pursuant to Sections 197-c and 201 of the New York City Charter for an amendment of the Zoning Map, Section No 6a:

- changing from an R7-2 District to an R7A District property bounded by East 163rd Street, a line 100 feet northwesterly of Melrose Avenue, East 162nd Street, and Courtlandt Avenue;
- changing from an R7-2 District to an R8 District property bounded by East 163rd Street, Melrose Avenue, East 162nd Street, and a line 100 feet northwesterly of Melrose Avenue; and
- 3. establishing within the proposed R8 District a C1-4 District bounded by East 163rd Street, Melrose Avenue, East 162nd Street, and a line 100 feet northwesterly of Melrose Avenue;

as shown on a diagram (for illustrative purposes only) dated October 25, 2010.

(On January 5, 2011, Cal. No. 6, the Commission scheduled January 26, 2011 for a public hearing. On January 26, 2011, Cal. No. 19, the hearing was closed.)

For consideration.

No. 8

CD 3

C 110116 HAX

IN THE MATTER OF an application submitted by the Department of Housing Preservation and Development (HPD):

- 1) pursuant to Article 16 of the General Municipal Law of New York State for:
 - a) the designation of property located at 912 Courtlandt Avenue (Block 2408, Lots 35, 41, 43, 44, 45, 46, 49, 51, 52 and 53) as an Urban Development Action Area; and
 - b) an Urban Development Action Area Project for such area; and
- 2) pursuant to Section 197-c of the New York City Charter for the disposition of such property to a developer to be selected by HPD;

to facilitate development of a 10-story building with approximately 217 dwelling units and approximately 10,135 square feet of community facility space.

(On January 5, 2011, Cal. No. 7, the Commission scheduled January 26, 2011 for a public hearing. On January 26, 2011, Cal. No. 20, the hearing was closed.)

For consideration.

Nos. 9 & 10

WEBSTER AVENUE/BEDFORD PARK/NORWOOD REZONING

No. 9

CDs 7 & 12

C 110085 ZMX

IN THE MATTER OF an application submitted by the Department of City Planning pursuant to Sections 197-c and 201 of the New York City Charter for an amendment of the Zoning Map, Section Nos. 1d and 3c:

- 1. eliminating from within an existing R7-1 District a C1-3 District bounded by:
 - a. a line 100 feet southwesterly of East Gun Hill Road, Reservoir Place, a line 150 feet southwesterly of East Gun Hill Road, and Putnam Place;
 - b. a line 100 feet southerly of East Gun Hill Road, a line midway between Decatur Avenue and Webster Avenue, a line 150 feet southerly of East Gun Hill Road, and Perry Avenue;
 - c. East 207th Street-Msgr. John C. McCarthy Place and its westerly centerline prolongation, a line 150 feet easterly of Bainbridge Avenue, East 205th Street, a line 150 feet northeasterly of East 204th Street, a line 100 feet southeasterly of Decatur Avenue, a line 100 feet northeasterly of East 204th Street, a line midway between Avenue, a line 100 feet southwesterly of East 204th Street, a line midway between Decatur Avenue and Webster Avenue, a line 150 feet southwesterly of East 204th Street, a line midway between Bainbridge Avenue, and a line midway between Rochambeau Avenue and Bainbridge Avenue;
 - d. Valentine Avenue, a line 150 feet northeasterly of East 198th Street, Bainbridge Avenue, and line 100 feet northeasterly of East 198th Street;
 - e. Valentine Avenue, a line 100 feet southwesterly of East 198th Street, a line 100 feet southeasterly of Bainbridge Avenue, East 198th Street, a line midway between Bainbridge Avenue and Pond Place, and a line 150 feet southwesterly of East 198th Street;
 - f. a line 100 feet northwesterly of Decatur Avenue, Bedford Park Boulevard, Decatur Avenue, a line 150 feet northeasterly of Bedford Park Boulevard, Webster Avenue, and a line 100 feet southwesterly of Bedford Park Boulevard;

- g. a line 150 feet northeasterly of East 194th Street, Marion Avenue, and a line 100 feet northeasterly of East 194th Street, and a line midway between Valentine Avenue and Briggs Avenue; and
- h. Briggs Avenue, a line perpendicular to the southeasterly street line of Briggs Avenue distant 125 feet southwesterly (as measured along the street line) from the point of intersection of the southeasterly street line of Briggs Avenue and the southwesterly street line of East 194th Street, Bainbridge Avenue, a line midway between East 193rd Street and East 194th Street, Marion Avenue, Bainbridge Avenue, and a line 150 feet southwesterly of East 194th Street;
- 2. eliminating from within an existing R7-1 District a C2-3 District bounded by:
 - a. Van Courtlandt Avenue East and its northeasterly centerline prolongation, Reservoir Oval East, a line 150 feet easterly of Bainbridge Avenue, East 207th Street- Msgr. John C. McCarthy Place and its westerly centerline prolongation, and a line midway between Rochambeau Avenue and Bainbridge Avenue;
 - b. a line 100 feet southeasterly of Decatur Avenue, East 205th Street, Webster Avenue, and a line 100 feet northeasterly of East 204th Street;
 - c. a line 100 feet northwesterly of Webster Avenue, East 201st Street, Webster Avenue, and a line 150 feet northeasterly of Bedford Park Boulevard;
 - d. a line 100 feet northwesterly of Webster Avenue, a line 100 feet southwesterly of Bedford Park Boulevard, Webster Avenue, and East 197th Street; and
 - e. East 194th Street, Webster Avenue, a line 100 feet southwesterly of East 193rd Street, and a line 100 feet northwesterly of Decatur Avenue;
- 3. eliminating from within an existing R8 District a C2-3 District bounded by a line 100 feet northwesterly of Webster Avenue, East Mosholu Parkway South, Webster Avenue, and East 201st Street;
- 4. changing from an R7-1 District to an R4A District property bounded by East 193rd Street, a line 150 feet northwesterly of Decatur Avenue, a line 100 feet southwesterly of East 193rd Street, a line 300 feet northerly of East Fordham Road and its easterly prolongation, and Marion Avenue;
- 5. changing from an C4-4 District to an R4A District property bounded by a line 300 feet northwesterly of East Fordham Road and its easterly prolongation, a line 100 feet northwesterly of Decatur Avenue, a line perpendicular to the northwesterly street line of Marion Avenue distant 280 feet northeasterly (as measured along the street line) from the

point of intersection of the northwesterly street line of Marion Avenue and the northerly street line of East Fordham Road, and Marion Avenue;

- 6. changing from an R7-1 District to an R5A District property bounded by:
 - a. East 210th Street, Bainbridge Avenue, a line 100 feet southwesterly of East 210th Street, a line midway between Bainbridge Avenue and Reservoir Oval West, a line perpendicular to the northwesterly street line of Reservoir Oval West distant 320 feet southwesterly (as measured along the street line) from the point of intersection of the northwesterly street line of Reservoir Oval West and the southwesterly street line of East 210th Street, Reservoir Oval West, East 208th Street, and a line midway between Rochambeau Avenue and Bainbridge Avenue;
 - b. East 207th Street, a line perpendicular to East 206th Street distant 315 feet westerly (as measured along the street line) from the point of intersection of northerly street line of East 206th Street and the westerly street line of Perry Avenue, East 206th Street, and a line 100 feet easterly of Bainbridge Avenue;
 - c. Hull Avenue, a line perpendicular to the southeasterly street line of Hull Avenue distant 100 feet southwesterly (as measured along the street line) from the point of intersection of the southeasterly street line of Hull Avenue and the southwesterly street line of East 207th Street, a line midway between Hull Avenue and Decatur Avenue, and a line perpendicular to the southeasterly street line of Hull Avenue distant 450 feet southwesterly (as measured along the street line) from the point of intersection of the southeasterly street line of Hull Avenue and the southwesterly street line of the southwesterly (street line) from the point of intersection of the southeasterly street line of Hull Avenue and the southwesterly street line of the southwesterly street line of Hull Avenue and the southwesterly street line of Hull Avenue and the southwesterly street line of Hull Avenue and the southwesterly street line of East 207th Street;
 - d. Hull Avenue, a line 270 feet southwesterly of East 205th Street, a line midway between Hull Avenue and Decatur Avenue, a line 210 feet southwesterly of East 205th Street, Decatur Avenue, and a line 100 feet northeasterly of East 204th Street;
 - e. East 201st Street, Bainbridge Avenue, a line 100 feet northeasterly of Bedford Park Boulevard, a line midway between Briggs Avenue and Bainbridge Avenue, a line 100 feet southwesterly of East 201st Street, and a line 70 feet southeasterly of Briggs Avenue;
 - f. East 201st Street, a line 120 feet northwesterly of Webster Avenue, a line perpendicular to the southeasterly street line of Decatur Avenue distant 275 feet southwesterly (as measured along the street line) from the point of intersection of the southeasterly street line of Decatur Avenue and the southwesterly street line of East 201st Street, Decatur Avenue, a line 100 feet northeasterly of Bedford Park Boulevard, a line midway between Marion Avenue and Decatur Avenue, a line perpendicular to northwesterly street line of Decatur Avenue distant 130 feet

southwesterly (as measured along the street line) from the point of intersection of the northwesterly street line of Decatur Avenue and the southwesterly street line of East 201st Street, and Decatur Avenue;

- g. East 198th Street, a line 100 feet northwesterly of Marion Avenue, East 196th Street, Bainbridge Avenue, a line 100 feet southwesterly of East 198th Street, and a line 100 feet southeasterly of Bainbridge Avenue; and
- h. a line 260 feet northeasterly of East 194th Street, a line 150 feet northwesterly of Marion Avenue, a line 100 feet northeasterly of East 194th Street, and a line midway between Briggs Avenue and Valentine Avenue;
- 7. changing from an R8 District to an R5A District property bounded by a line 100 feet southwesterly of east Mosholu Parkway South, a line 125 feet northwesterly of Perry Avenue, a line 100 feet northeasterly of East 201st Street, Perry Avenue, East 201st Street, a line 90 feet northwesterly of Bainbridge Avenue, a line 100 feet northeasterly of East 201st Street, and Bainbridge Avenue;
- 8. changing from an R7-1 District to an R5B District property bounded by:
 - a. a line 100 feet southwesterly and southerly of East Gun Hill Road, a line midway between Perry Avenue and Hull Avenue, a line 200 feet northeasterly of East 209th Street, Perry Avenue, a line 375 feet northeasterly of Holt Place, Reservoir Oval East, and Putnam Place;
 - b. a line 50 feet southwesterly of East 209th Street, a line 100 feet southeasterly of Decatur Avenue, East 207th Street, a line midway between Perry Avenue and Hull Avenue, a line 350 feet southwesterly of East 209th Street, Perry Avenue, Holt Place, Reservoir Oval East, a line 200 feet northeasterly of Holt Place, Perry Avenue, a line 100 feet southwesterly of East 209th Street, and Hull Avenue;
 - c. East 207th Street-Msgr. John C. McCarthy Place, Perry Avenue, a line 220 feet northeasterly of East 205th Street, a line midway between Perry Avenue and Hull Avenue, a line 55 feet northeasterly of East 205th Street, Hull Avenue, a line 100 feet northeasterly of East 204th Street, a line 100 feet easterly of Bainbridge Avenue, East 206th Street, and a line perpendicular to the northerly street line of East 206th Street distant 315 feet westerly (as measured along the street line) from the point of intersection of the northerly street line of East 206th Street and the northwesterly street line of Perry Avenue;
 - d. a line 120 feet southwesterly of East 205th Street, a line 120 feet northwesterly of Webster Avenue, a line 100 feet northeasterly of East 204th Street, and Decatur Avenue;

- e. Bainbridge Avenue, East 201st Street, a line 110 feet northwesterly of Marion Avenue, a line perpendicular to the southeasterly street line of Perry Avenue distant 180 feet southwesterly (as measured along the street line) from the point of intersection of the southeasterly street line of Perry Avenue and the southwesterly street line of East 201st Street, Perry Avenue, a line 100 feet northeasterly of Bedford Park Boulevard, a line 100 feet southeasterly of Bainbridge Avenue, and a line perpendicular to the southeasterly street line of Bainbridge Avenue distant 195 feet southwesterly (as measured along the street line) from the point of intersection of the southeasterly street line of Bainbridge Avenue and the southwesterly street line of East 201st Street;
- f. Valentine Avenue, a line 100 feet southwesterly of East 199th Street, a line 125 feet southeasterly of Briggs Avenue, a line perpendicular to the southeasterly street line of Briggs Avenue distant 325 feet southwesterly (as measured along the street line) from the point of intersection of the southeasterly street line of Briggs Avenue, and the southwesterly street line of East 199th Street, Bainbridge Avenue, and a line 100 feet northeasterly of East 198th Street;
- g. Marion Avenue, East 199th Street, a line 80 feet northwesterly of Decatur Avenue, Oliver Place, Decatur Avenue, East 198th Street, a line 100 feet southeasterly of Decatur Avenue, a line 130 feet northeasterly of East 197th Street, Decatur Avenue, a line 150 feet southwesterly of East 198th Street, a line 90 feet northwesterly of Decatur Avenue, East 197th Street, a line 60 feet northwesterly of Decatur Avenue, a line 75 feet southwesterly of East 197th Street, Marion Avenue, and East 197th Street, a line 100 feet westerly of Marion Avenue, and East 198th
- h. a line 320 feet southwesterly of East 196th Street, a line 110 feet southeasterly of Bainbridge Avenue, a line 450 feet northeasterly of East 194th Street, Marion Avenue, East 195th Street, a line 175 feet southeasterly of Marion Avenue, a line 350 feet northeasterly of East 194th Street, a line 150 feet northwesterly of Marion Avenue, a line 260 feet northeasterly of East 194th Street, and a line midway between Briggs Avenue and Valentine Avenue;
- 9. changing from an R7-1 District to an R5D District property bounded by the westerly centerline prolongation of East 207th Street-Msgr. John C. McCarthy Place, Bainbridge Avenue, East 205th Street, a line 100 feet northeasterly of East 204th Street, a line 120 feet northwesterly of Webster Avenue, East 204th Street, a line midway between Decatur Avenue and Webster Avenue, a line 100 feet southwesterly of East 204th Street, Bainbridge Avenue, and a line midway between Rochambeau Avenue and Bainbridge Avenue;
- 10. changing from an R7-1 District to an R6B District property bounded by:

- a line 100 feet southerly of East Gun Hill Road, a line midway between Hull Avenue and Decatur Avenue, a line 305 feet northeasterly of East 209th Street, Decatur Avenue, a line 250 feet northeasterly of East 209th Street, a line 100 feet southeasterly of Decatur Avenue, a line 50 feet northeasterly of East 209th Street, Decatur Avenue, a line 75 feet northeasterly of East 209th Street, and Hull Avenue;
- b. a line 100 feet northwesterly of Bainbridge Avenue, a line midway between Rochambeau Avenue and Bainbridge Avenue, Bainbridge Avenue, a line 100 feet southwesterly of East 204th Street, a line midway between Decatur Avenue and Webster Avenue, a line 100 feet northeasterly of East Mosholu Parkway North, a line 400 feet southwesterly of East 204th Street, Bainbridge Avenue, and East Mosholu Parkway North, a line 110 feet northwesterly of Bainbridge Avenue, and Rochambeau Avenue;
- c. East 197th Street, Bainbridge Avenue, a line 150 feet southwesterly of East 197th Street, Briggs Avenue, a line 100 feet northeasterly of East 196th Street, and a line midway between Valentine Avenue and Briggs Avenue; and
- d. East 193rd Street, Marion Avenue, a line perpendicular to the northwesterly street line of Marion Avenue distant 460 feet northeasterly (as measured along the street line) from the point of intersection of the northwesterly street line of Marion Avenue and the northerly street line of East Fordham Road, Bainbridge Avenue, a line 100 feet northeasterly of Coles Lane, a line 85 feet northwesterly of Bainbridge Avenue, a line 125 feet northeasterly of Coles Lane, and Bainbridge Avenue, a line 470 feet northeasterly of Coles Lane, and Bainbridge Avenue;
- 11. changing from an R7-1 District to an R7A District property bounded by:
 - a. East Gun Hill Road, a line midway between Decatur Avenue and Webster Avenue, a line 100 feet southerly and southwesterly of East Gun Hill Road, and Putnam Place;
 - b. Van Courtlandt Avenue East, Reservoir Oval East, a line 100 feet easterly of Bainbridge Avenue, East 205th Street, Bainbridge Avenue, the westerly centerline prolongation of East 207th Street-Msgr. John C. McCarthy Place, a line midway between Rochambeau Avenue and Bainbridge Avenue, a line 100 feet southeasterly of Van Courtlandt Avenue East, a line 100 feet easterly of easterly and northeasterly of East Mosholu Parkway North, a line 110 feet northwesterly of Bainbridge Avenue, and East Mosholu Parkway North;
 - c. Bainbridge Avenue, a line 400 feet southwesterly of East 204th Street, a line

100 feet northeasterly of East Mosholu Parkway North, a line midway between Decatur Avenue and Webster Avenue, and East Mosholu Parkway North; and

- d. Valentine Avenue, a line 100 feet northeasterly of Bedford Park Boulevard, Bainbridge Avenue, a line perpendicular to the southeasterly street line of Bainbridge Avenue distant 195 feet southwesterly (as measured along the street line) from the point of intersection of the southeasterly street line of Bainbridge Avenue and the southwesterly street line of East 201st Street, a line 100 feet southeasterly of Bainbridge Avenue, a line 100 feet northeasterly of Bedford Park Boulevard, Decatur Avenue, a line perpendicular to the southeasterly street line of Decatur Avenue distant 275 feet southwesterly (as measured along the street line) from the point of intersection of the southeasterly street line of Decatur Avenue and the southwesterly street line of the southeasterly street line of Decatur Avenue and the southwesterly street line of East 201st Street, a line 120 feet northwesterly of Webster Avenue, a line 100 feet southwesterly of Bedford Park Boulevard, Marion Avenue, a line 190 feet northeasterly of East 198th Street, Bainbridge Avenue, and a line 100 feet southwesterly of Bedford Park Boulevard;
- 12. changing from an R7-1 District to an R7B District property bounded by:
 - a line 100 feet southwesterly of East Gun Hill Road, Hull Avenue, a line 75 feet a. northeasterly of East 209th Street, Decatur Avenue, a line 50 feet northeasterly of East 209th Street, a line 100 feet southeasterly of Decatur Avenue, a line 250 feet northeasterly of East 209th Street, Decatur Avenue, a line 305 feet northeasterly of East 209th Street, a line midway between Hull Avenue and Decatur Avenue, a line 100 feet southerly of East Gun Hill Road, a line midway between Decatur Avenue and Webster Avenue, the northwesterly centerline prolongation of East 210th Street, Webster Avenue, a line 130 feet northeasterly of East 205th Street, a line 100 feet southeasterly of Decatur Avenue, East 205th Street, a line 120 feet northwesterly of Webster Avenue, a line 120 feet southwesterly of East 205th Street, Decatur Avenue, a line 210 feet southwesterly of East 205th Street, a line midway between Hull Avenue and Decatur Avenue, a line 270 feet southwesterly of East 205th Street, Hull Avenue, a line 55 feet northeasterly of East 205th Street, a line midway between Perry Avenue and Hull Avenue, a line 220 feet northeasterly of East 205th Street, Perry Avenue, East 207th Street-Msgr. John C. McCarthy Place, a line 100 feet easterly of Bainbridge Avenue, Reservoir Oval East, Holt Place, Perry Avenue, a line 350 feet southwesterly of East 209th Street, a line midway between Perry Avenue and Hull Avenue, East 207th Street, a line 100 feet southeasterly of Decatur Avenue, a line 50 feet southwesterly of East 209th Street, Hull Avenue, a line 100 feet southwesterly of East 209th Street, Reservoir Oval East, a line 375 feet northeasterly of Holt Place, Perry Avenue, a line 200 feet northeasterly of East 209th Street, and a line midway between Hull Avenue and Perry Avenue; and excluding the area bounded by Hull Avenue, a

line perpendicular to the southeasterly street line of Hull Avenue distant 100 feet southwesterly (as measured along the street line) from the point of intersection of the southeasterly street line of Hull Avenue and the southwesterly street line of East 207th Street, a line midway between Hull Avenue and Decatur Avenue, and a line perpendicular to the southeasterly street line of Hull Avenue distant 450 feet southwesterly (as measured along the street line) from the point of intersection of the southeasterly street line of Hull Avenue and the southwesterly street line of street line) from the point of intersection of the southeasterly street line of Hull Avenue and the southwesterly street line of Street;

- b. a line 100 feet southerly of Van Courtlandt Avenue, a line midway between Bainbridge Avenue and Rochambeau Avenue, a line 100 feet northwesterly of Bainbridge Avenue, and a line 100 feet easterly of East Mosholu Parkway North;
- c. East 201st Street, a line 70 feet southeasterly of Briggs Avenue, a line 100 feet southwesterly of East 201st Street, a line midway between Briggs Avenue and Bainbridge Avenue, a line 100 feet northeasterly of Bedford Park Boulevard, and Valentine Avenue;
- d. Valentine Avenue, a line 100 feet southwesterly of Bedford Park Boulevard, Bainbridge Avenue, a line perpendicular to the southeasterly street line of Briggs Avenue distant 325 feet southwesterly (as measured along the street line) from the point of intersection of the southeasterly street line of Briggs Avenue and the southwesterly street line of East 199th Street, a line 125 feet southeasterly of Briggs Avenue, and a line 100 feet southwesterly of East 199th Street;
- e. Perry Avenue, a line perpendicular to the southeasterly street line of Perry Avenue distant 180 feet southwesterly (as measured along the street line) from the point of intersection of the southeasterly street line of Perry Avenue and the southwesterly street line of East 201st Street, a line 110 feet northwesterly of Marion Avenue, East 201st Street, Decatur Avenue, a line perpendicular to northwesterly street line of Decatur Avenue distant 130 feet southwesterly (as measured along the street line) from the point of intersection of the northwesterly street line of Decatur Avenue and the southwesterly street line of East 204th Street, a line midway between Marion Avenue and Decatur Avenue, and a line 100 feet northeasterly and easterly of Bedford Park Boulevard;
- f. Marion Avenue, a line 100 feet southwesterly of Bedford Park Boulevard, a line 120 feet northwesterly of Webster Avenue, East 198th Street, Decatur Avenue, Oliver Place, a line 80 feet northeasterly of Decatur Avenue, and East 199th Street;
- g. Valentine Avenue, a line 100 feet northeasterly of East 198th Street, Bainbridge Avenue, a line 190 feet northeasterly of East 198th Street, Marion Avenue, East 198th Street, a line 100 feet southeasterly of Bainbridge Avenue, a line 100 feet

southwesterly of East 198th Street, Bainbridge Avenue, East 197th Street, a line midway between Valentine Avenue and Briggs Avenue, a line 100 feet northeasterly of East 196th Street, Briggs Avenue, a line 150 feet southwesterly of East 197th Street, Bainbridge Avenue, East 196th Street, a line 100 feet northwesterly of Marion Avenue, East 197th Street, Marion Avenue, a line 75 feet southwesterly of East 197th Street, a line 60 feet northwesterly of Decatur Avenue, East 197th Street, a line 90 feet northwesterly of Decatur Avenue, a line 150 feet southwesterly of East 198th Street, Decatur Avenue, a line 130 feet northeasterly of East 197th Street, a line 100 feet southeasterly of Decatur Avenue, East 197th Street, a line midway between Decatur Avenue and Webster Avenue, East 194th Street, Decatur Avenue, a line 100 feet southwesterly of East 193rd Street, a line 150 feet northwesterly of Decatur Avenue, East 193rd Street, Bainbridge Avenue, a line 470 feet northeasterly of Coles Lane, Briggs Avenue, a line 100 feet northeasterly of East 194th Street, a line 150 feet northwesterly of Marion Avenue, a line 350 feet northeasterly of East 194th Street, a line 175 feet southeasterly of Marion Avenue, East 195th Street, Marion Avenue, a line 450 feet northeasterly of East 194th Street, a line 110 feet southeasterly of Bainbridge Avenue, a line 320 feet southwesterly of East 196th Street, a line midway between Valentine Avenue and Briggs Avenue, and a line 100 feet northeasterly of East 194th Street; and

- h. a line 125 feet northeasterly of Coles Lane, Poe Place, a line 100 feet northeasterly of Coles Lane, Bainbridge Avenue, a line perpendicular to the northwesterly street line of Marion Avenue distant 460 feet northeasterly (as measured along the street line) from the point of intersection of the northwesterly street line of Marion Avenue and the northerly street line of East Fordham Road, Marion Avenue, the westerly prolongation of a line 300 feet northerly of East Fordham Road, Bainbridge Avenue, Coles Lane, and Briggs Avenue;
- 13. changing from an C4-4 District to an R7B District property bounded by the westerly prolongation of a line 300 feet northerly of Fordham Road, Marion Avenue, and a line perpendicular to the northwesterly street line of Marion Avenue distant 280 feet northeasterly (as measured along the street line) from the point of intersection of the northwesterly street line of Marion Avenue and the northerly street line of East Fordham Road;
- 14. changing from an C8-2 District to an R7B District property bounded by a line 360 feet southerly of East Gun Hill Road, Webster Avenue, the westerly centerline prolongation of East 210th Street, and a line midway between Decatur Avenue and Webster Avenue;
- 15. changing from an R7-1 District to an R7D District property bounded by:
 - a. a line 130 feet northeasterly of East 205th Street, Webster Avenue, a line 100 feet southwesterly of East 204th Street, a line midway between Decatur Avenue and

Webster Avenue, East 204th Street, a line 120 feet northwesterly of Webster Avenue, East 205th Street, and a line 100 feet southeasterly of Decatur Avenue;

- b. East 201st Street, Webster Avenue, Botanical Square, Webster Avenue, East 197th Street, a line 100 feet southeasterly of Decatur Avenue, East 198th Street, and a line 120 feet northwesterly of Webster Avenue;
- c. East 194th Street, Webster Avenue, a line 100 feet southwesterly of East 193rd Street, and Decatur Avenue;

16. changing from an C8-2 District to an R7D District property bounded by:

- a. a line 320 feet northeasterly of the southeasterly prolongation of the northeasterly street line of East 205th Street, the southeasterly boundary line of a Rail Road right-of-way (New York and Harlem Rail Road), East Mosholu Parkway North and its southerly centerline prolongation, a line midway between Decatur Avenue and Webster Avenue, a line 100 feet southwesterly of East 204th Street, and Webster Avenue;
- b. Webster Avenue, Botanical Square and its southeasterly centerline prolongation, the southeasterly boundary line of a Rail Road right-of-way (New York and Harlem Rail Road), and Bedford Park Boulevard; and
- c. a line midway between Decatur Avenue and Webster Avenue, East 197th Street, Webster Avenue, and East 194th Street;
- 17. changing from a C8-2 District to a C4-4 District property bounded by a line 800 feet northeasterly of East Gun Hill Road, the southeasterly boundary line of a Rail Road right-of-way (New York and Harlem Rail Road), East Gun Hill Road, Newell Street, East 210th Street, Webster Avenue, a line 360 feet southwesterly of East Gun Hill Road, a line midway between Decatur Avenue and Webster Avenue, East 211th Street, and Webster Avenue;
- 18. changing from a C8-2 District to a C4-5D District property bounded by Bedford Park Boulevard, the southeasterly boundary line of a Rail Road right-of-way (New York and Harlem Rail Road), a line perpendicular to the centerline of a Rail Road right-of-way (New York and Harlem Rail Road) distant 1322 feet southwesterly (as measured along the Rail Road right-of-way) from the point of intersection of the centerline of a Rail Road right-of-way (New York and Harlem Rail Road) and the southwesterly street line of Bedford Park Boulevard, and Webster Avenue;
- 19. establishing within a proposed R5D District a C1-4 District bounded by the westerly centerline prolongation of East 207th Street-Msgr. John C. McCarthy Place, Bainbridge Avenue, East 205th Street, a line 100 feet northeasterly of East 204th Street, a line 120 feet

northwesterly of Webster Avenue, East 204th Street, a line midway between Decatur Avenue and Webster Avenue, a line 100 feet southwesterly of East 204th Street, and a line midway between Rochambeau Avenue and Bainbridge Avenue;

- 20. establishing within a proposed R7A District a C1-4 District bounded by:
 - a. East 207th Street-Msgr. John C. McCarthy Place, a line 100 feet easterly of Bainbridge Avenue, East 205th Street, and Bainbridge Avenue; and
 - b. a line midway between Marion Avenue and Decatur Avenue, Bedford Park Boulevard, Decatur Avenue, a line 100 feet northeasterly of Bedford Park Boulevard, a line 120 feet northwesterly of Webster Avenue, and a line 100 feet southwesterly of Bedford Park Boulevard;
- establishing within a proposed R7A District a C2-4 District bounded by Van Courtlandt Avenue East, Reservoir Oval East, a line 100 feet easterly of Bainbridge Avenue, East 207th Street, the westerly centerline prolongation of East 207th Street-Msgr. John C. McCarthy Place, and a line midway between Rochambeau Avenue and Bainbridge Avenue;
- 22. establishing within a proposed R7B District a C2-4 District bounded by a line 100 feet northwesterly of Decatur Avenue, a line midway between East 194th Street and East 193rd Street, Decatur Avenue, and a line 100 feet southwesterly of East 193rd Street;
- 23. establishing within a proposed R7D District a C2-4 District bounded by
 - a. a line 320 feet northeasterly of the southeasterly prolongation of the northeasterly street line of East 205th Street, the northwesterly boundary line of a Rail Road right-of-way (New York and Harlem Rail Road), a line 110 feet northeasterly of East 204th Street, a line 100 feet southeasterly of Webster Avenue, East Mosholu Parkway North and its southeasterly centerline prolongation, a line midway between Decatur Avenue and Webster Avenue, East 205th Street, a line 120 feet northwesterly of Webster Avenue, a line 130 feet northeasterly of East 205th Street, and Webster Avenue, a line 130 feet northeasterly of East 205th Street, and Webster Avenue; and
 - b. East 201st Street, Webster Avenue, Botanical Square and its southeasterly centerline prolongation, the northwesterly boundary line of a Rail Road right-of-way (New York and Harlem Rail Road), Bedford Park Boulevard, Webster Avenue, a line 100 feet southwesterly of East 193rd Street, Decatur Avenue, East 194th Street, a line midway between Decatur Avenue and Webster Avenue, East 197th Street, a line 100 feet southeasterly of Decatur Avenue, East 198th Street, a line 100 feet northwesterly of Webster Avenue, and a line 120 feet northwesterly of Webster Avenue; and

24. establishing within an existing R8 District a C2-4 District bounded by East Mosholu Parkway South, Webster Avenue, East 201st Street, and a line 120 feet northwesterly of Webster Avenue;

as shown on a diagram (for illustrative purposes only) dated September 27, 2010 and subject to the conditions of CEQR Declaration E-249.

(On December 15, 2010, Cal. No. 1, the Commission scheduled January 5, 2011 for a public hearing. On January 5, 2011, Cal. No. 29, the hearing was closed.)

For consideration.

No. 10

CD 7

N 110086 ZRX

IN THE MATTER OF an application submitted by the Department of City Planning pursuant to Section 201 of the New York City Charter, for an amendment of the Zoning Resolution of the City of New York, concerning Appendix F (Inclusionary housing designated areas).

Matter in <u>underline</u> is new, to be added; Matter with # # is defined in Section 12-10; * * indicates where unchanged text appears in the Zoning Resolution

Article II Residence District Regulations

* * *

Chapter 3 Bulk Regulations for Residential Buildings in Residence Districts

* * *

23-144 In designated areas where the Inclusionary Housing Program is applicable

In #Inclusionary Housing designated areas#, as listed in the following table, the maximum permitted #floor area ratios# shall be as set forth in Section 23-942 (In Inclusionary Housing

designated areas). The locations of such districts are specified in Section 23-922 (Inclusionary Housing designated areas).

Zoning District
R6A R7-2 R7A R7X R8A
R8A R9D
<u>R7D</u>
R6 R6A R6B R7A R7-3
R7A R8A R9A
R7D
R7-2
R7A R8A
R7A
R7A R8A R9A
R10
R9A
R7A
R7X

* * *

APPENDIX F: Inclusionary Housing Designated Areas

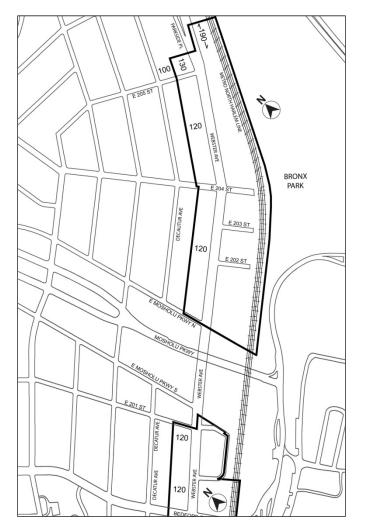
* * *

The Bronx

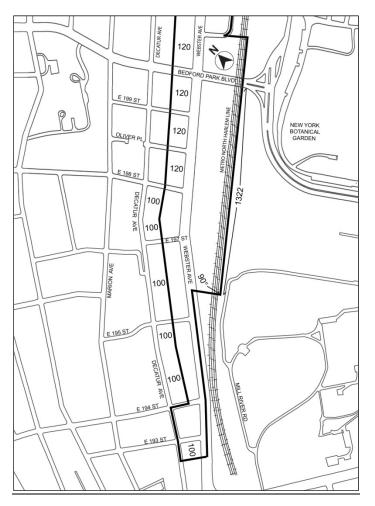
* * *

The Bronx Community District 7

In the R7D Districts within the areas shown on the following Maps 1 and 2:



Map 1. Portion of Community District 7, Bronx



Map 2. Portion of Community District 7, Bronx

(On December 15, 2010, Supplemental Cal. No. 1 the Commission scheduled January 5, 2011 for a public hearing. On January 5, 2011, Cal. No. 30, the hearing was closed.)

For consideration.

No. 11

ALDERBROOK HOUSE LANDMARK

CD 8

IN THE MATTER OF a communication dated December 22, 2010, from the Executive Director of the Landmarks Preservation Commission regarding the landmark designation of the Alderbrook House, 4715 Independence Avenue (Block 5926, Lot 76), by the Landmarks Preservation Commission on December 14, 2010 (Designation List No. 436/LP-2399).

For consideration.

No. 12

SAR ACADEMY

CD 8

IN THE MATTER OF an application submitted by the SAR Academy pursuant to Sections 105-422, 105-425, and 105-432 of the Zoning Resolution, for the grant of authorizations involving a development, enlargement or site alteration on a Tier II zoning lot or portion of a zoning lot having a steep slope or steep slope buffer, modifications of botanic environment and tree preservation and planting requirements, modification of yard, height and setback regulations, and parking location regulations, on property located at 655 West 254th Street (Block 5947, Lot 1) within the Special Natural Area District (NA-2).

Plans for the proposal are on file with the City Planning Commission and may be seen at One Fordham Plaza, Room 502, Bronx, NY 10458.

For consideration.

N 100454 ZAX

N 110182 HKX

BOROUGH OF BROOKLYN

Nos. 13 & 14

WYTHE AVENUE REZONING AND TEXT AMENDMENT

No. 13

CD 1

C 070245 ZMK

IN THE MATTER OF an application submitted by JBJ, LLC pursuant to Sections 197-c and 201 of the New York City Charter for an amendment of the Zoning Map, Section No. 12d:

- 1. changing from an M3-1 District to an M1-4/R6A District property bounded by South 2nd Street, Wythe Avenue, South 3rd Street, and a line 210 feet northwesterly of Wythe Avenue; and
- 2. establishing a Special Mixed Use District (MX-8) bounded by South 2nd Street, Wythe Avenue, South 3rd Street, and a line 210 feet northwesterly of Wythe Avenue;

as shown on a diagram (for illustrative purposes only) dated September 13, 2010 and subject to the conditions of CEQR Declaration E-261.

(On December 15, 2010, Cal. No. 2, the Commission scheduled January 5, 2011 for a public hearing. On January 5, 2011, Cal. No. 31 the hearing was continued. On January 26, 2011, Cal. No. 23, the hearing was closed.)

For consideration.

No. 14

CD 1

N 070246 ZRK

IN THE MATTER OF an application submitted by JBJ LLC, Inc. pursuant to Section 201 of the New York City Charter, for an amendment of the Zoning Resolution of the City of New York, concerning Appendix F (Inclusionary Housing Designated Areas) relating to the inclusionary housing program.

Matter in <u>underline</u> is new, to be added; Matter in strikeout is old, to be deleted; Matter within # # is defined in Section 12-10; * * * indicates where unchanged text appears in the Zoning Resolution

APPENDIX F INCLUSIONARY HOUSING DESIGNATED AREAS

The boundaries of #Inclusionary Housing designated areas# are shown on the maps listed in this Appendix F. The #Residence Districts# listed for such areas shall include #Commercial Districts# where #residential buildings# or the #residential# portion of #mixed buildings# are governed by #bulk# regulations of such #Residence Districts#.

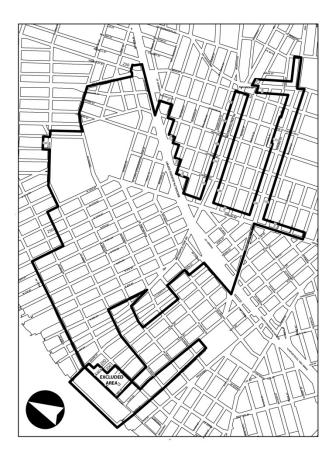
* * *

Brooklyn, Community District 1

In Waterfront Access Plan BK-1 and in the R6, R6A, R6B, R7A, R7-3 and R8 Districts within the areas shown on the following Maps 1, 2, 3 and 4*:

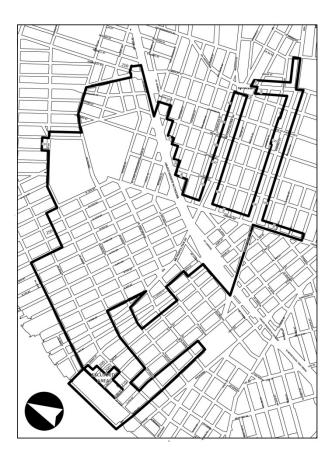
* * *

EXISTING (TO BE DELETED) Map 2 (7/29/10)



Portion of Community District 1, Brooklyn

PROPOSED (TO REPLACE EXISTING) Map 2



Portion of Community District 1, Brooklyn

* * *

(On January 5, 2011, Cal. No. 10, the Commission scheduled January 26, 2011 for a public hearing. On January 26, 2011, Cal. No. 24, the hearing was closed.)

For consideration.

No. 15

CONEY ISLAND THEATRE

CD 13

IN THE MATTER OF a communication dated December 22, 2010, from the Executive Director of the Landmarks Preservation Commission regarding the landmark designation of the Coney Island Theatre, 1301 Surf Avenue (Block 7064, Lot 16), by the Landmarks Preservation Commission on December 14, 2010 (Designation List No. 436/LP-2408).

For consideration.

BOROUGH OF MANHATTAN

Nos. 16 & 17

HARLEM RIVER POINT/1945-1951 PARK AVENUE

No. 16

CD 11

IN THE MATTER OF an application submitted by the Department of Housing Preservation and Development (HPD):

- 1) pursuant to Article 16 of the General Municipal Law of New York State for:
 - a. the designation of properties located at 1945-1957 Park Avenue (Block 1780, Lot 1), as an Urban Development Action Area; and
 - b. an Urban Development Action Area Project for such area; and
- 2) pursuant to Section 197-c of the New York City Charter for the disposition of such property to a developer to be selected by HPD;

to facilitate development of three, mixed use buildings with a total of approximately 314 dwelling units to be developed under the Department of Housing Preservation and Development's Low Income Rental Program.

N 110183 HKX

C 110096 HAM

(On January 5, 2011, Cal. No. 12, the Commission scheduled January 26, 2011 for a public hearing. On January 26, 2011, Cal. No. 26, the hearing was closed.)

For consideration.

No. 17

CD 11

C 110097 ZMM

IN THE MATTER OF an application submitted by the Department of Housing Preservation and Development pursuant to Sections 197-c and 201 of the New York City Charter for an amendment of the Zoning Map, Section No. 6a:

- 1. changing from an R7-2 District to an R8 District property bounded by the easterly prolongation of the northerly street line of East 132nd Street, the easterly street line of Harlem River Drive, East 131st Street and its easterly centerline prolongation, and the westerly boundary line of a railroad Right-Of-Way (New York Central Railroad); and
- 2. establishing within the proposed R8 District a C2-4 District bounded by the easterly prolongation of the northerly street line of East 132nd Street, a line 100 feet easterly of Park Avenue, a line 100 feet northerly of East 131st Street, Harlem River Drive, East 131st Street, and Park Avenue;

as shown on a diagram (for illustrative purposes only) dated October 12, 2010.

(On January 5, 2011, Cal. No. 13, the Commission scheduled January 26, 2011 for a public hearing. On January 26, 2011, Cal. No. 27, the hearing was closed.)

For consideration.

No. 18

500 5TH AVENUE BUILDING LANDMARK

CD 3

N THE MATTER OF a communication dated December 22, 2010, from the Executive Director of the Landmarks Preservation Commission regarding the landmark designation of the 500 Fifth Avenue Building, 500 Fifth Avenue (Block 1258, Lot 34), by the Landmarks Preservation Commission on December 14, 2010 (Designation List No. 436/LP-2427).

For consideration.

No. 19

ROGERS PEET & COMPANY LANDMARK

CD 1

IN THE MATTER OF a communication dated December 22, 2010, from the Executive Director of **the** Landmarks Preservation Commission regarding the landmark designation of the Rogers, Peet and Company Building, 258 Broadway, (Block 134, Lot 25), by the Landmarks Preservation Commission on December 14, 2010 (List No. 436/LP-2432).

For consideration.

Nos. 20 & 21

BOATHOUSE MARSH

No. 20

CD 12

IN THE MATTER OF an application submitted by Columbia University in the City of New York for the grant of an authorization pursuant to Section 62-822(a) of the Zoning Resolution to modify the location, area and minimum dimension requirements of Section 62-50 (GENERAL REQUIREMENTS FOR VISUAL CORRIDORS AND WATERFRONT PUBLIC ACCESS AREAS); in connection with a proposed 5-story, approximately 47,700 square foot building, on

N 110181 HKM

N 110184 HKM

N 100339 ZAM

property bounded by the Harlem River, Broadway, West 218th Street and Inwood Hill Park, (Block 2244, Lots 1 and 100) in an R7-2 District.

Plans for this proposal are on file with the City Planning Commission and may be seen at 22 Reade Street, Room 3N, New York, NY 10007.

For consideration.

No. 21

CD 12

N 100340 ZAM

IN THE MATTER OF an application submitted by Columbia University in the City of New York for the grant of an authorization pursuant to Section 62-822(b) of the Zoning Resolution to modify the requirements of Sections 62-513 (Permitted obstructions in visual corridors) and Section 62-60 (DESIGN REQUIREMENTS FOR WATERFRONT PUBLIC ACCESS AREAS); in connection with a proposed 5-story, approximately 47,700 square foot building, on property bounded by the Harlem River, Broadway, West 218th Street and Inwood Hill Park, (Block 2244, Lots 1 and 100) in an R7-2 District.

Plans for this proposal are on file with the City Planning Commission and may be seen at 22 Reade Street, Room 3N, New York, NY 10007.

For consideration.

50

III. PUBLIC HEARINGS

BOROUGH OF THE BRONX

No. 22

EAST CLARKE PLACE

CD 4

N 110162 HAX

PUBLIC HEARING:

IN THE MATTER OF an application submitted by the Department of Housing Preservation and Development (HPD) pursuant to Article 16 of the General Municipal Law of New York State for:

- 1. the designation of property located at 12 East Clarke Place and 27 East 169th Street (Block 2839, Lots 10 and 36) as an Urban Development Action Area; and
- 2. an Urban Development Action Area Project for such area;

to facilitate development of an 11-story building and a 13-story building with a total of approximately 108 dwelling units, to be developed under HPD's Low Income Rental Program.

(On January 26, 2011, Cal. No. 1, the Commission scheduled February 16, 2011 for a public hearing which has been duly advertised.)

Close the hearing.

No. 23

NYPD ENFORCEMENT OPERATIONS OFFICE SPACE

CD 6

N 110204 PXX

PUBLIC HEARING:

IN THE MATTER OF a Notice of Intent to acquire office space submitted by the Department of Citywide Administrative Services, pursuant to Section 195 of the New York City Charter for use of property located at 516 East Tremont Avenue (Block 2924, Lot 20) and 4231 Third

Avenue (Block 3043, Lot 67) (NYPD Parking Enforcement District, Bronx Enforcement Operations offices and parking lot).

(On February 3, 2011, the Commission duly advertised February 16, 2011 for a public hearing.)

Close the hearing.

BOROUGH OF BROOKLYN

No. 24

CARROLL STREET REZONING

CD 6

C 090225 ZMK

PUBLIC HEARING:

IN THE MATTER OF an application submitted by the Center for Negative Thinking LLC pursuant to Sections 197-c and 201 of the New York City Charter for an amendment of the Zoning Map, Section No 16a, changing from an M1-1 District to an R6B District property bounded by a line 100 feet southwesterly of President Street, a line 240 feet northwesterly of

Columbia Street, Carroll Street, and a line 375 feet northwesterly of Columbia Street, as shown on a diagram (for illustrative purposes only) dated October 25, 2010 and subject to the conditions of CEQR Declaration E-263.

(On January 26, 2011, Cal. No. 2, the Commission scheduled February 16, 2011 for a public hearing which has been duly advertised.)

Close the hearing.

No. 25

20/30 CARROLL STREET REZONING

C 110118 ZMK

PUBLIC HEARING:

CD 6

IN THE MATTER OF an application submitted by the Department of City Planning pursuant to Sections 197-c and 201 of the New York City Charter for an amendment of the Zoning Map, Section No 16a, changing from an M1-1 District to an R6B District property bounded by Carroll Street, a line 260 feet northwesterly of Columbia Street, a line midway between Carroll Street and Summit Street, and a line 380 feet northwesterly of Columbia Street, as shown on a diagram (for illustrative purposes only) dated October 25, 2010 and subject to the conditions of CEQR Declaration E-264.

(On January 26, 2011, Cal. No. 3, the Commission scheduled February 16, 2011 for a public hearing which has been duly advertised.)

Close the hearing.

No. 26

542-556 HOWARD AVENUE REZONING

CD 16

C 070579 ZMK

PUBLIC HEARING:

IN THE MATTER OF an application submitted by S& H Glazer Bros., Inc. pursuant to Sections 197-c and 201 of the New York City Charter for an amendment of the Zoning Map, Section No. 17b:

- 1. changing from a C8-2 District to an R6A District property bounded by Eastern Parkway, Howard Avenue, and Pitkin Avenue; and
- 2. establishing within the proposed R6A District a C2-4 District bounded by Eastern Parkway, Howard Avenue, and Pitkin Avenue;

as shown on a diagram (for illustrative purposes only) dated November 15, 2010, and subject to the conditions of CEQR Declaration E-260.

(On January 26, 2011, Cal. No. 4, the Commission scheduled February 16, 2011 for a public hearing which has been duly advertised.)

Close the hearing.

BOROUGH OF MANHATTAN

No. 27

C6-3A TEXT AMENDMENT

CD 1

N 110167 ZRM

PUBLIC HEARING:

IN THE MATTER OF an application submitted by the Department of City Planning, the Office of the Manhattan Borough President, and Community Board 1, Manhattan pursuant to Section 201 of the New York City Charter, for an amendment of the Zoning Resolution of the City of New York, concerning Section 111-20 (Special Bulk Provisions for Area A1 through A7) relating to the Special Tribeca Mixed Use District in Community District 1, in the Borough of Manhattan.

Matter in <u>underline</u> is new, to be added Matter in strikeout is old, to be deleted Matter within # # is defined in Section 12-10 *** indicates where unchanged text appears in the Zoning Resolution

* * *

ARTICLE XI: SPECIAL PURPOSE DISTRICTS CHAPTER 1: SPECIAL TRIBECA MIXED USE DISTRICT

* * *

111-20 SPECIAL BULK PROVISIONS FOR AREAS A1 THROUGH A7

* * *

d) Areas A4, A5, A6 and A7

Except as set forth herein, the #bulk# regulations of the underlying district shall apply.

(1) Height and setback regulations, as set forth in Section 35-24, shall be modified, as follows:

	Minimum	Maximum	Maximum
Area	base height	base height	<u>#building#</u> height
	(in ft.)	(in ft.)	(in ft.)
A4	60	70	140
A5	60	70	110
A6	60	85	120
A7	60	85	120

In For any #building# or portion thereof located within Area A4, a penthouse portion of a #building#, not exceeding ten feet in height, may be constructed within Area A4 above the maximum #building# height, provided that such penthouse portion is set back at least 25 feet from any #narrow street#.

However, for any #building# or portion thereof located both within Area A4 and within an Historic District designated by the Landmarks Preservation Commission, the underlying height and setback regulations of Section 35-24 shall apply, except that the maximum height of such #buildings# or portions thereof shall be 160 feet and the 10 foot penthouse allowance set forth in this paragraph (1) shall not apply.

In Area A4, the provisions of this paragraph, (d) (1), shall not apply to any #building# located in Historic Districts designated by the Landmarks Preservation Commission.

* * *

(On January 26, 2011, Cal. No. 5, the Commission scheduled February 16, 2011 for a public hearing which has been duly advertised.)

Close the hearing.

Nos. 28, 29 & 30

9-17 SECOND AVENUE

No. 28

CD 3

C 110140 HAM

PUBLIC HEARING:

IN THE MATTER OF an application submitted by the Department of Housing Preservation and Development (HPD):

- 1) pursuant to Article 16 of the General Municipal Law of New York State for:
 - a) the designation of property located at 9-17 Second Avenue (Block 456, Lots 27, 28, and 29); as an Urban Development Action Area; and
 - b) an Urban Development Action Area Project for such area; and
- 2) pursuant to Section 197-c of the New York City Charter for the disposition of such property, to a developer to be selected by HPD;

to facilitate the development of a 12-story mixed-use building with approximately 79 residential units.

(On January 26, 2011, Cal. No. 6, the Commission scheduled February 16, 2011 for a public hearing which has been duly advertised.)

Close the hearing.

No. 29

CD 3

C 110141 PQM

PUBLIC HEARING:

IN THE MATTER OF an application submitted by the Department of Housing Preservation and Development, pursuant to Section 197-c of the New York City Charter for the acquisition of property located at 9, 11-17 Second Avenue (Block 456, lots 27 and 28).

(On January 26, 2011, Cal. No. 7, the Commission scheduled February 16, 2011 for a public hearing which has been duly advertised.)

Close the hearing.

No. 30

CD 3

N 110165 ZRM

PUBLIC HEARING:

IN THE MATTER OF an application submitted by the Department of City Planning pursuant to Section 201 of the New York City Charter, for an amendment of the Zoning Resolution of the City of New York, concerning the Inclusionary Housing Program.

Matter in <u>underline</u> is new, to be added Matter in strikeout is old, to be deleted Matter within # # is defined in Section 12-10 *** indicates where unchanged text appears in the Zoning Resolution

* * *

23-962

Additional requirements for homeownership affordable housing

The additional requirements of this Section shall apply to #homeownership affordable housing# on a #generating site# for the entire #regulatory period#.

* * *

(f) Optional provisions for certain #new construction homeownership affordable housing#

In Community District 3, Borough of Manhattan, #HPD# may modify the requirements for #new construction homeownership affordable housing# to facilitate #development# on a site that has been disposed of pursuant to Article 16 of the General Municipal Law as set forth in this paragraph (f), inclusive.

(1) <u>#HPD# may permit a #household# to occupy a #new construction</u> <u>homeownership affordable housing unit# as rental #affordable housing# if:</u>

- (i) <u>no more than 120 days prior to the #regulatory agreement date#, such</u> <u>#household# occupied a #dwelling unit# or #rooming unit# in a</u> <u>#building# located within on the #zoning lot# of such #new construction</u> <u>homeownership affordable housing#, pursuant to a lease or occupancy</u> <u>agreement to which one or more members of such #household# was a</u> <u>party or pursuant to a statutory tenancy; and</u>
- (ii) <u>no more than 120 days prior to the #regulatory agreement date#, the</u> <u>average rent for all occupied #dwelling units# or #rooming units# in such</u> <u>#building# did not exceed 30 percent of the #low income limit# divided by</u> <u>12; and</u>
- (iii) <u>after the #regulatory agreement date#, such #building# is demolished and</u> <u>replaced with "new construction homeownership affordable housing#.</u>
- (2) <u>#HPD# may permit a #household# that is not an #eligible buyer#, but that meets</u> the requirements of paragraph (f)(1) of this section, to purchase a #new construction homeownership affordable housing unit# at #sale#, provided that such #household# is a #low income household#, #moderate income household# or #middle income household#, as applicable.

Where a #new construction homeownership affordable housing unit# is purchased at a nominal price, the #appreciated price# for such #homeownership affordable housing unit# shall be the product of the #initial price# of such #homeownership affordable housing unit# and the #appreciation index# applicable at #resale# as specified in the #guidelines#.

(fg) Special requirements for #homeownership preservation affordable housing#

* * *

(gh) Special requirements for #homeownership substantial rehabilitation affordable housing#

(On January 26, 2011, Cal. No. 8, the Commission scheduled February 16, 2011 for a public hearing which has been duly advertised.)

Close the hearing.

BOROUGH OF QUEENS

Nos. 31 & 32

162ND STREET

No. 31

CD 8

PUBLIC HEARING:

IN THE MATTER OF an application submitted by the Department of Housing Preservation and Development, pursuant to Sections 197-c and 199 of the New York City Charter and Section 5-430 *et seq.* of the New York City Administrative Code, for an amendment to the City Map involving:

- the elimination, discontinuance and closing of 162nd Street between 86th Avenue and Glenn Avenue; and
- the modification of grades necessitated thereby,

including authorization for any acquisition or disposition of real property related thereto, in accordance with Map No. 5011, dated July 9, 2010 and signed by the Borough President.

(On January 26, 2011, Cal. No. 9, the Commission scheduled February 16, 2011 for a public hearing which has been duly advertised.)

Close the hearing.

No. 32

CD 8

PUBLIC HEARING:

IN THE MATTER OF an application submitted by the Department of Housing Preservation and Development (HPD):

1) pursuant to Article 16 of the General Municipal Law of New York State for:

58

C 100228 MMQ

C 100229 HAQ

- a) the designation of property located at 161-79 86th Street (Block 9774, Lots 165, 167); as an Urban Development Action Area; and
- b) an Urban Development Action Area Project for such area; and
- 2) pursuant to Section 197-c of the New York City Charter for the disposition of such property.

to facilitate the disposition of the property through HPD's Asset Sales Program.

(On January 26, 2011, Cal. No. 10, the Commission scheduled February 16, 2011 for a public hearing which has been duly advertised.)

Close the hearing.

No. 33

COMMUNITY BOARD 6 OFFICE SPACE

CD 6

N 110203 PXQ

PUBLIC HEARING:

IN THE MATTER OF a Notice of Intent to acquire office space submitted by the Department of Citywide Administrative Services, pursuant to Section 195 of the New York City Charter for use of property located at 104-01 Metropolitan Avenue (Block 3240, Lot 41) (Queens Community Board 6 office).

(On February 3, 2011, the Commission duly advertised February 16, 2011 for a public hearing.)

Close the hearing.

	SUN	MON	TUE	WED	THU	FRI	SAT		SUN	MON	TUE	WED	THU	FRI	SAT
ANUARY	2	3 REVIEW SESSION	4	CPC 5 PUBLIC MEETING	6	7	8 HEARS		-					1	2
	9	10	11	12	13	14	15		3	4	5	6	7	8	9
	16	MARTIN LUTHER KING, JR, DAV	18	19	20	21	22	Ľ	10	INDEPENDENCE DAY 11 REVIEW SESSION	12	CPC 13 PUBLIC MEETING	14	15	16
	23	24	25	CPC 26 PUBLIC MEETING	27	28	29	R	17	SESSION 18	19		21	22	23
ſ	30	REVIEW SESSION 31		MEETING					24	25	26	срс 27	28	29	30
X			1	2	3	4	5		31	REVIEW SESSION	2	PUBLIC MEETING	4	5	6
	6	7	8	9	CHINESE NEW YEAR 10	11	12		7	RAMADAN	9	срс 10	11	12	13
FEBRUARY	13	14	15		17	18	LINCOLN'S BIRTHDAY	ISU	14	REVIEW SESSION	16	PUBLIC	18	19	20
R		REVIEW		CPC 16 PUBLIC MEETING				ğ							
FEB	20	21 PRESIDENTS' DAY	22 WASHINGTON'S BIRTHDAY	23	24	25	26	۶	21	22 REVIEW SESSION	23	PUBLIC	25	26	27
	27	28 REVIEW SESSION							28	29	30	31			
			1	CPC 2 PUBLIC MEETING	3	4	5	~					1	2	3
Т	6	7	8	9 ASH WEDNESDAY	10	11	12	BER	4	5 LABOR DAY	6 REVIEW SESSION	CPC 7 PUBLIC MEETING	8	9	10
MARCH	13	14 REVIEW SESSION	15	CPC 16 PUBLIC MEETING	17 ST. PATRICK'S DAY	18	19	SEPTEMBE	11	12	13		15	16	17
V	20	21	22	23	24	25	26	PT	18	19 REVIEW SESSION	20	CPC 21 PUBLIC MEETING	22	23	24
	27	28 REVIEW	29	CPC 30 PUBLIC MEETING	31			SI	25	26	27	28	29 ROSH HASHANAH	30	
Η		SESSION		MEETING		1	2		2		4		HASHANAH 6	7	8 10MI KIPPUR
	3	4	5	6	7	8	9	2 2	9	SESSION 10	11	MEETING 12	13	14	KIPPUR 15
E	10	11	12	CPC 13 PUBLIC MEETING	14	15	16	OBE	16	COLUMBUS DAY OBSERVED 17	18	CPC 19	20	21	22
APRI	17	REVIEW SESSION 18	19	MEETING 20	21	22	23	Ŭ	23	REVIEW SESSION 24	25	PUBLIC MEETING 26	27	28	29
	PALM SUNDAY 24	25	PASSOVER 26	срс 27	28	GOOD FRIDAY 29	30	Ō	30	31		DIWALI			
Н	EASTER 1	REVIEW SESSION	3	CPC 27 PUBLIC MEETING 4	5	6	7			REVIEW SESSION	1	срс 2	3	4	5
	8	9	10	срс 11	12	13	14	2 2	6	7	8	PUBLIC	10	11	12
MAY		REVIEW		CPC 11 PUBLIC MEETING 18	12			OVEMBER	13		ELECTION			VETERANS' DAY 18	19
	15	16	17	25		20	21	VEV		14 REVIEW SESSION	15	PUBLIC	17		
		23 REVIEW SESSION		CPC 25 PUBLIC MEETING	26	27	28	Q	20	21	22	23	24 THANKSGMING	25	26
	29	30 MEMORIAL DAY OBSERVED	31						27	28 REVIEW SESSION	29	CPC 30 PUBLIC MEETING			
JUNE				1	2	3	4						1	2	3
	5	6 REVIEW SESSION	CPC 7 PUBLIC MEETING	8	9	10	11	BER	4	5	6	7	8	9	10
	12	13		15	16	17	18	ECEMBE	11	12 REVIEW SESSION	13	CPC 14 PUBLIC MEETING	15	16	17
	19	20 REVIEW SESSION	21	CPC 22 PUBLIC MEETING	23	24	25	ECE	18	SESSION 19	20	21	22	23	24
	26	SESSION 27	28		30			ā		KWANZAA 26 BEGINS	27	HANUKKAH 28	29	30	31
									CHRISTMAS	CHRISTMAS OBSERVED					

IV. CITY PLANNING COMMISSION 2011 SCHEDULE OF MEETINGS

Review Sessions are held in Spector Hall at 22 Reade Street starting at 1:00 P.M. **Public Meetings** are held in Spector Hall at 22 Reade Street starting at 10:00 A.M.