CITY PLANNING COMMISSION DISPOSITION SHEET

WEDN 10:00 / 22 RE/	C MEETING: ESDAY, MARCH 2 A.M. SPECTOR H ADE STREET, NE	ALL	(, N.Y. 1000)7						22 R New	Reade	Stree , New	t, Roo	m 2E	Officer 7-1216				
CAL NO.	CD						C.P.C. ACTION												
1	C 100267 ZSM	2			10	1 SPR	ING S	TREE	г				Sc	Scheduled to be Heard 3/16/11					
2	N 110162 HAX	4			EA	ST CL	ARKE	PLAC	E				Favorable Report Adopted						
3	N 110204 PXX	6	NYPD	ENFC	ORCEN	IENT C	PERA		S OFF	ICE SF	PACE		n n						
4	C 110100 ZSX	6		E	EAST T	REMO	NT AF	PARTN	IENTS	6									
5	C 110101 HAX	6				"	"	1											
6	C 110103 ZSX	6				"	"	1											
7	N 070384 ZRX	10			SE	A BRE	EZE E	STATE	ES										
8	N 070385 ZAX	10				"	"						Authorization Approved						
9	N 040483 ZAX	10				"		1											
10	M 900604 (A) ZMX	10				"		I					Favorable Report Adopted						
11	C 110095 HAK	1		MAUJER/TEN EYCK/BEDFORD					" "										
12	C 100232 ZMK	15	KINGSWOOD OFFICE & RETAIL CENTER						" "										
13	C 100101 ZSM	2	433 BROADWAY																
14	C 090377 ZSM	4	332 WEST 44 TH STREET PARKIING GARAGE																
15	C 110119 ZSM	1	4 NEW YORK PLAZA																
16	C 110125 ZMM	4		CLINTON COMMONS															
17	C 110126 HAM	4				"	"	I											
COMMIS	SION ATTENDANCE		Present (P Absent (A		COMI In Fav	MISSIC /or - Y					- AB	Recu	ıse - R	2	i	ł	i	1	
			alendar Num	bers:	2	3	4	5	6	7	8	9	10	11	12	13	14	15	
	M. Burden, FAICP, C			Р	Y	Y	Y	Y	Y	Y	Y	Y	Y	Y	Y	Y	Y	Y	
	J. Knuckles, Esq., V	ice Chair	man	Р	Y	Y	Y	Y	Y	Y	Y	Y	Y	Y	Y	Y	Y	Y	
	M. Battaglia			Р	Y	Y	Y	Y	Y	Y	Y	Y	Y	Y	Y	Y	Y	Y	
Rayann Besser				Р	Y	Y	Y	Y	Y	Y	Y	Y	Y	Y	Y	Y	Y	Y	
Irwin G. Cantor, P.E. Alfred C. Cerullo, III				Р	Y	Y	Y	Y	Y	Y	Y	Y	Y	Y	Y	Y	Y	Y	
Betty Y. Chen				Р	Y	Y	Y	Y	Y	Y	Y	Y	Y	Y	Y	Y	Y	Y	
Maria M. Del Toro				P	Y	Y	Y	Y	Y	Y	Y	Y	Y	Y	Y	Y	Y	Y	
Richard W. Eaddy				P P	Y	Y	Y	Y	Y	Y	Y	Y	Y	R	Y	Y	Y	Y	
Nathan Leventhal					Y	Y	Y	Y	Y	Y	Y	Y	Y	Y	Y	Y	Y	Y	
Anna Hayes Levin						Y	Y	Y	Y	Y	Y	Y	Y	Y	Y	Y	Y	Y	
Shirley A. McRae					Y	-	-	-				•	-		-	•		<u> </u>	
Shirley A	A. McRae			Р	Y	Y	Y	Y	Y	Y	Y	Y	Y	Y	Y	Y	Y	Y	

MEETING ADJOURNED AT: 1:12 P.M.

NOTE: Commissioner Del Toro Recused on Cal. No. 11.

CITY PLANNING COMMISSION DISPOSITION SHEET

WEDN 10:00 22 RE/	C MEETING: IESDAY, MARCH A.M. SPECTOR H ADE STREET, NE	ALL W YOR	K, N.Y. 1000	7						22 R New	leade	Stree	t, Roo	m 2E	Office 7-121			
CAL CD NO. ULURP NO. NO. PROJECT NAME									C.P.C. ACTION									
18	N 110156 BDM	1, 2, 3			(CHINA	TOWN	I BID					Favorable Report Adopted					
19	C 110140 HAM	3			9-1	7 SEC		VENU	JE				" "					
20	C 110141 PQM	3				"												
21	N 110165 ZRM	3										"						
22	C 100228 MMQ	8				162 ^{NI}	^o STRE	ET							Laid	Over		
23	C 100229 HAQ	8				"	"							" "				
24	N 110203 PXQ	6		сом	ΙΜυΝΙΤ	Y ВО/	ARD 6	OFFIC	CE SP	ACE			F	Favorable Report Adopted				
25	C 110068 MMM	10					29 [™] S						Hearing Closed					
26	C 110145 ZMQ	12			SOUTI	H JAM	AICA	REZO	NING									
27	N 110146 ZRQ	12				"	"											
28	N 110213 HKQ	12		ADDISLEIGH PARK HISTORIC DISTRICT														
29	C 100118 ZMR	1																
COMMIS	SION ATTENDANCE	:	Present (P) Absent (A)		COMN In Fav						- AB	Recu	ise - R	2				
		С	alendar Numb	ers:	16	17	18	19	20	21	22	23	24					
	M. Burden, FAICP, 0			Р	Y	Υ	Y	Y	Y	Y			Y					
	J. Knuckles, Esq., \	/ice Chai	rman	Р	Y	Y	Y	Y	Y	Y			Y					
-	M. Battaglia			Р	Y	Y	Y	Y	Y	Y	L	L	Y					
Rayann Besser				Р	Y	Y	Y	Y	Y	Y	Α	Α	Y					
Irwin G. Cantor, P.E.				Р	Y	Y	Y	Y	Y	Y	I	I	Y					
Alfred C. Cerullo, III Betty Y. Chen				Р	Y	Y	Y	Y	Y	Y	D	D	Y					
Maria M. Del Toro				Р	Y	Y	Y	Y	Y	Y			Y					
Richard W. Eaddy				P P	Y	Y	Y	Y	Y	Y	0	0	Y					└───┦
Nathan Leventhal					Y	Y	Y	Y	Y	Y	V _	V _	Y					
Anna Ha	A P	v	v	v	v	v	v	E	E	v					└───┨			
Shirley A. McRae					Y Y	Y Y	Y Y	Y Y	Y Y	Y Y	R	R	Y Y					
Karen A	. Phillips, Commissi	oners		P P	Y Y	Y Y	Y Y	Y Y	Y Y	Y Y			Y Y					
					ETING	-	-		-	1	I	I	1	L	<u> </u>	I		<u>i </u>

MEETING ADJOURNED AT:

COMPREHENSIVE

CITY PLANNING CALENDAR

of

The City of New York

CITY PLANNING COMMISSION

WEDNESDAY, MARCH 2, 2011

MEETING AT 10:00 A.M. AT SPECTOR HALL 22 READE STREET NEW YORK, NEW YORK



Michael R. Bloomberg, Mayor City of New York

[No. 4]

Prepared by Yvette V. Gruel, Calendar Officer

To view the Planning Commission Calendar and/or the Zoning Resolution on the Internet, visit the Department of City Planning (DCP) home page at: nyc.gov/planning

CITY PLANNING COMMISSION

GENERAL RULES OF PROCEDURE AS PERTAINING TO PUBLIC MEETINGS

1. A quorum shall consist of seven members.

2. Final action by the Commission shall be by the affirmative vote of not less than seven members.

3. Except by unanimous consent, matters upon which public hearing are required by law shall lie over until the next meeting following the public hearing.

4. Matters not on the calendar may be considered by unanimous consent.

NOTE - Matters scheduled for public hearing by the City Planning Commission usually appear in three calendars: in Section I, (Scheduling Dates for Future Public Hearings), in Section II, (Reports), and in Section III, (Public Hearings). Matters scheduled for public hearing by Community Boards appear in a separate calendar available in the Calendar Information Office.

NOTICE--CALENDARS: City Planning Commission calendars and disposition sheets are now available on the Department of City Planning's web site (<u>www.nyc.gov/planning</u>). The availability of these documents on-line will occur earlier than the current printed documents.

If you wish to be notified of the web site availability of calendars and disposition sheets, please send your name, organization and E-mail address to the address listed below. Any individual or organization that would like to receive paper copies of the aforementioned documents will be able to do so at a fee of \$120.00 annually. Please have the certified check made out to the **City of New York -- Department of City Planning** to the attention of the Calendar Information Office, 22 Reade Street, Room 2E, New York, New York 10007-1216.

For Calendar Information: call (212) 720-3370. Note to Subscribers: Notify us of change of address including E-mail by writing to: City Planning Commission

Calendar Information Office 22 Reade Street - Room 2E New York, New York 10007-1216

B CITY PLANNING COMMISSION

22 Reade Street, New York, N.Y. 10007-1216

AMANDA M. BURDEN, FAICP, Chair KENNETH J. KNUCKLES, Esq., Vice Chairman ANGELA M. BATTAGLIA RAYANN BESSER IRWIN G. CANTOR, P.E. ALFRED C. CERULLO, III BETTY Y. CHEN MARIA M. DEL TORO RICHARD W. EADDY NATHAN LEVENTHAL ANNA HAYES LEVIN SHIRLEY A. MCRAE KAREN A. PHILLIPS, Commissioners YVETTE V. GRUEL, Calendar Officer

The regular public meetings of the Commission shall be held twice monthly on Wednesday at 10:00 a.m. in Spector Hall, 22 Reade Street, Manhattan, unless otherwise ordered.

TABLE OF CONTENTS

WEDNESDAY MARCH 2, 2011

Roll Call; Approval of Minutes.	1
I. Matters To Be Scheduled for Public Hearing	1
II. Reports	
III. Public Hearings	19
IV. Schedule of Meetings: January 1, 2011 – December 31, 2011	.43

Community Board Public Hearing Notices are available in the Calendar Information Office, Room 2E, 22 Reade Street, New York, N.Y. 10007

The next regular public meeting of the City Planning Commission is scheduled for March 16, 2011 at Spector Hall, 22 Reade Street, New York at 10:00 a.m.

iii

GENERAL INFORMATION

HOW TO PARTICIPATE:

Signing up to speak: Anyone wishing to speak on any of the items listed under "Public Hearing" in this Calendar, is requested to fill out a speaker's slip supplied at the staff desk outside the hearing chambers on the day of the hearing. Speakers on each item will be called in the order these slips are submitted, with the exception that public officials will be allowed to speak first. If a large number of people wish to speak on a particular item, statements will be taken alternating every 30 minutes between those speaking in support of the proposal and those speaking in opposition.

Length of Testimony: In order to give others an opportunity to speak, all speakers are asked to limit their remarks to three minutes.

Written Comments: If you intend to submit a written statement and/or other documents please submit 20 sets of each.

Anyone wishing to present facts or to inform the Commission of their view on an item in this calendar, but who cannot or does not wish to speak at the public hearing, may fill out the form below and return it to the desk outside the hearing chambers or mail their written comments to:

CITY PLANNING COMMISSION Calendar Information Office - Room 2E 22 Reade Street, New York, N.Y. 10007

(Extra copies of this form may be obtained in the Calendar Information Office at the above address.)

Subject				
Date of Hearing			No	
Borough		ULURP No.:	CD No.:	
Position:	Opposed _			
	In Favor			
Comments:				
Address:				
Address:		Title:		

MARCH 2, 2011

APPROVAL OF MINUTES OF the Regular Meeting of February 16, 2011

I. PUBLIC HEARINGS OF THE FOLLOWING MATTERS TO BE SCHEDULED FOR WEDNESDAY, MARCH 16, 2011 STARTING AT 10:00 A. M. AT SPECTOR HALL, 22 READE STREET NEW YORK, NEW YORK

BOROUGH OF MANHATTAN

No. 1

101 SPRING STREET

CD 2

IN THE MATTER OF an application submitted by the Judd Foundation pursuant to Sections 197-c and 201 of the New York City Charter for the grant of a special permit pursuant to Section 74-711 of the Zoning Resolution to modify the use regulations of Sections 42-11 (Use Groups 4A, 4B, 4C, 5, 6C, 6E, 7A, 9A, and 12B) and 42-14(D)(2)(b) (Special uses in M1-5A and M1-5B Districts) to allow a non-profit institution without sleeping accommodations (Use Group 4A) within an existing 5-story building on property located at 101 Spring Street (Block 498, Lot 27), in an M1-5B District, within the SoHo-Cast Iron Historic District.

Plans for this proposal are on file with the City Planning Commission and may be seen at 22 Reade Street, Room 3N, New York, NY 10007.

Resolution for adoption scheduling March 16, 2011 for a public hearing.

C 100267 ZSM

II. REPORTS

BOROUGH OF THE BRONX

No. 2

EAST CLARKE PLACE

CD 4

N 110162 HAX

IN THE MATTER OF an application submitted by the Department of Housing Preservation and Development (HPD) pursuant to Article 16 of the General Municipal Law of New York State for:

- 1. the designation of property located at 12 East Clarke Place and 27 East 169th Street (Block 2839, Lots 10 and 36) as an Urban Development Action Area; and
- 2. an Urban Development Action Area Project for such area;

to facilitate development of an 11-story building and a 13-story building with a total of approximately 108 dwelling units, to be developed under HPD's Low Income Rental Program.

(On January 26, 2011, Cal. No. 1, the Commission scheduled February 16, 2011 for a public hearing. On February 16, 2011, Cal. No. 22, the hearing was closed.)

For consideration.

No. 3

NYPD ENFORCEMENT OPERATIONS OFFICE SPACE

CD 6

N 110204 PXX

IN THE MATTER OF a Notice of Intent to acquire office space submitted by the Department of Citywide Administrative Services, pursuant to Section 195 of the New York City Charter for use of property located at 516 East Tremont Avenue (Block 2924, Lot 20) and 4231 Third Avenue (Block 3043, Lot 67) (NYPD Parking Enforcement District, Bronx Enforcement Operations offices and parking lot).

(On February 3, 2011, the Commission duly advertised February 16, 2011 for a public hearing. On February 16, 2011, Cal. No. 23, the hearing was closed.)

For consideration.

Nos. 4, 5 & 6

EAST TREMONT APARTMENTS

No. 4

CD 6

C 110100 ZSX

IN THE MATTER OF an application submitted by the Department of Housing Preservation and Development pursuant to Sections 197-c and 201 of the New York City Charter for the grant of a special permit pursuant to Section 74-681(a)(2) of the Zoning Resolution to allow that portion of the right-of-way or yard where railroad or transit use has been permanently discontinued or terminated to be included in the lot area for a proposed mixed-use development on property located at 1175 East Tremont Avenue a.k.a. 1160 Lebanon Street (Site A, Block 4007, Lot 15), in an M1-1 District.

Plans for this proposal are on file with the City Planning Commission and may be seen at 22 Reade Street, Room 3N, New York, NY 10007.

(On January 5, 2011, Cal. No. 2, the Commission scheduled January 26, 2011 for a public hearing. On January 26, 2011, Cal. No. 15, the hearing was closed.)

For consideration.

No. 5

CD 6

IN THE MATTER OF an application submitted by the Department of Housing Preservation and Development (HPD):

1) pursuant to Article 16 of the General Municipal Law of New York State for:

C 110101 HAX

- a. the designation of properties located at 1172 East Tremont Avenue (Block 3909, Lot 8) and 1160 Lebanon Street (Block 4007, Lot 15), as an Urban Development Action Area; and
- b. an Urban Development Action Area Project for such area; and
- 2) pursuant to Section 197-c of the New York City Charter for the disposition of such property to a developer to be selected by HPD;

to facilitate development of three, mixed use buildings with a total of approximately 141 dwelling units to be developed under the Department of Housing Preservation and Development's Low Income Rental Program.

(On January 5, 2011, Cal. No. 3, the Commission scheduled January 26, 2011 for a public hearing. On January 26, 2011, Cal. No. 16, the hearing was closed.)

For consideration.

No. 6

CD 6

C 110103 ZSX

IN THE MATTER OF an application submitted by the Department of Housing Preservation and Development pursuant to Sections 197-c and 201 of the New York City Charter for the grant of a special permit pursuant to Section 74-681(a)(2) of the Zoning Resolution to allow that portion of the right-of-way or yard where railroad or transit use has been permanently discontinued or terminated to be included in the lot area for a proposed mixed-use development on property located at 1172 East Tremont Avenue (Site B, Block 3909, Lot 8), in an M1-1 District.

Plans for this proposal are on file with the City Planning Commission and may be seen at 22 Reade Street, Room 3N, New York, NY 10007.

(On January 5, 2011, Cal. No. 4, the Commission scheduled January 26, 2011 for a public hearing. On January 26, 2011, Cal. No. 17, the hearing was closed.)

For consideration.

Nos. 7, 8, 9 & 10

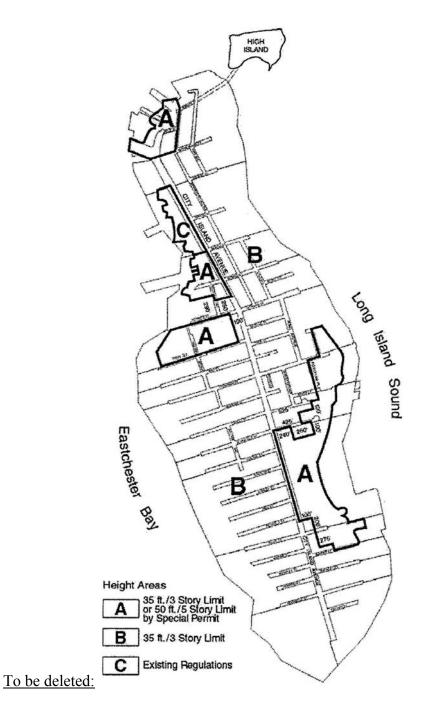
SEA BREEZE ESTATES

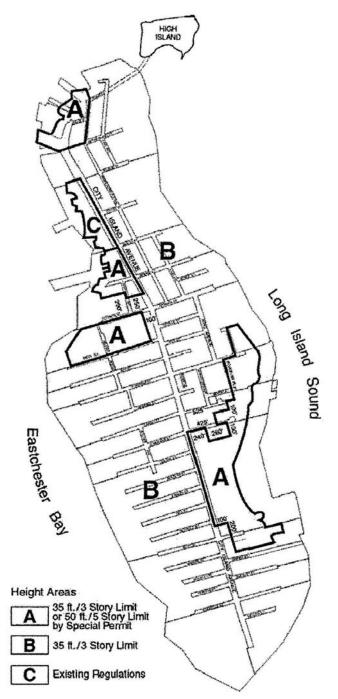
No. 7

CD 10

N 070384 ZRX

IN THE MATTER OF an application submitted by G.B.G. Inc pursuant to Sections 197-c and 201 of the New York City Charter, for an amendment of the Zoning Resolution of the City of New York, relating to Article XI, Chapter 2 (Special City Island District), Appendix A (Special City Island District – Height Areas).





To be added

(On December 1, 2010, Cal. No. 1 the Commission scheduled December 15, 2010 for a public hearing. On December 15, 2010, Cal. No. 14, the hearing was closed.)

For consideration.

No. 8

CD 10

IN THE MATTER OF an application submitted by G.B.G. Inc. for the grant of an authorization pursuant to Section 26-26 of the Zoning Resolution to modify the requirements of Section 26-22 (Requirements for Curbs and Curb Cuts), Section 26-23 (Requirements for Planting Strips and Trees), and Section 26-25 (Requirements for Open Areas Between Required Sidewalks and Buildings) to facilitate the development of two 2-story residential buildings on property located at 166-175 Marine Street (Block 5639, Lots 23 & 40, and Block 5640, Lots 90 & 150), in a C3 District, within the Special City Island District (Height Area B*).

*Note: the District Plan (Appendix A- Height Areas) is proposed to be modified by changing a portion of Area A to Area B under a related concurrent application (N 070384 ZRX) for a zoning text change.

Plans for this proposal are on file with the City Planning Commission and may be seen in Room 3N, 22 Reade Street, New York, NY 10007.

For consideration.

No. 9

CD 10

N 040483 ZAX

IN THE MATTER OF an application submitted by G.B.G. Inc. for the grant of an authorization pursuant to Section 112-106 of the Zoning Resolution to modify the height and setback requirements of Section 23-631 (Height and setback in R1, R2, R3, R4 and R5 Districts) to facilitate the development of two, 2-story residential buildings on property located at 166-175 Marine Street (Block 5639, Lots 23 & 40, and Block 5640, Lots 90 & 150), in a C3 District, within the Special City Island District (Height Area B*).

*Note: the District Plan (Appendix A- Height Areas) is proposed to be modified by changing a portion of Area A to Area B under a related concurrent application (N 070384 ZRX) for a zoning text change.

Plans for this proposal are on file with the City Planning Commission and may be seen in Room 3N, 22 Reade Street, New York, NY 10007.

For consideration.

N 070385 ZAX

No. 10

CD 10

IN THE MATTER OF an application submitted by G.B.G. Inc for a modification to Restrictive Declaration D-140 (C 900604 ZMX) involving property located at 166-175 Marine Street (Block 5639, Lots 23 and 40, and Block 5640, Lots 90 and 150), within the Special City Island District.

For consideration.

BOROUGH OF BROOKLYN

No. 11

MAUJER/TEN EYCK/BEDFORD

CD 1

C 110095 HAK

IN THE MATTER OF an application submitted by the Department of Housing Preservation and Development (HPD):

- 1) pursuant to Article 16 of the General Municipal Law of New York State for:
 - a. the designation of properties located at 37/39 Maujer Street (Block 2785, Lots 42 and 43), 33 Ten Eyck Street (Block 2791, Lot 37), 37 Ten Eyck Street (Block 2791, Lot 35.), and 356/358 Bedford Avenue (Block 2340, Lots 23, 24, 25 and 28), as an Urban Development Action Area; and
 - b. an Urban Development Action Area Project for such area; and
- 2) pursuant to Section 197-c of the New York City Charter for the disposition of such property to a developer to be selected by HPD;

to facilitate development of three, four-story buildings and one, five-story building, with a total of approximately 59 dwelling units.

9

M 900604(A) ZMX

(On January 5, 2011, Cal. No. 8, the Commission scheduled January 26, 2011 for a public hearing. On January 26, 2011, Cal. No. 21, the hearing was closed.)

For consideration.

No. 12

KINGSWOOD OFFICE & RETAIL CENTER

CD 15

C 100232 ZMK

IN THE MATTER OF an application submitted by Kingswood Partners, LLC pursuant to Sections 197-c and 201 of the New York City Charter for an amendment of the Zoning Map, Section No. 22d changing from an R5B District to a C4-4A District property bounded by a line

160 feet southerly of Avenue P, East 15th Street, a line 180 feet southerly of Avenue P, and East 14th Street, as shown on a diagram (for illustrative purposes only) dated October 25, 2010.

(On January 5, 2011, Cal. No. 9, the Commission scheduled January 26, 2011 for a public hearing. On January 26, 2011, Cal. No. 22, the hearing was closed.)

For consideration.

BOROUGH OF MANHATTAN

No. 13

433 BROADWAY

CD 2

IN THE MATTER OF an application submitted by 433 Broadway, LLC pursuant to Sections 197-c and 201 of the New York City Charter for the grant of a special permit pursuant to Section 74-781 of the Zoning Resolution to modify Section 42-14(D)(2)(b) to allow retail use (Use Group 6 uses) on portions of the ground floor and cellar of a proposed 7-story building on property located at 433 Broadway (Block 231, Lot 14), in an M1-5B District, within the SoHo-Cast Iron Historic District.

C 100101 ZSM

Plans for this proposal are on file with the City Planning Commission and may be seen in Room 3N, 22 Reade Street, New York, N.Y. 10007.

(On January 5, 2011, Cal. No. 11, the Commission scheduled January 26, 2011 for a public hearing. On January 26, 2011, Cal. No. 25, the hearing was closed.)

For consideration.

No. 14

332 WEST 44TH STREET PARKING GARAGE

CD 4

C 090377 ZSM

IN THE MATTER OF an application submitted by Central Parking Systems pursuant to Sections 197-c and 201 of the New York City Charter for the grant of a special permit pursuant to Sections 96-111, 13-562 and 74-52 of the Zoning Resolution to allow an increase from 260 parking spaces to a maximum capacity of 350 spaces, and to allow some of such spaces to be located on the roof, of an existing 3-story attended public parking garage, on property located at 332 West 44th Street (Block 1034, Lot 48), in a C6-2 District within the Special Clinton District (Preservation Area).

Plans for this proposal are on file with the City Planning Commission and may be seen in Room 3N, 22 Reade Street, New York, N.Y. 10007.

(On January 5, 2011, Cal. No. 15, the Commission scheduled January 26, 2011 for a public hearing. On January 26, 2011, Cal. No. 28, the hearing was closed.)

For consideration.

No. 15

4 NEW YORK PLAZA

CD 1

C 110119 ZSM

IN THE MATTER OF an application submitted by New York Plaza Financial Associates, LLC pursuant to Sections 197-c and 201 of the New York City Charter for the grant of a special permit pursuant to Section 13-561 of the Zoning Resolution to allow an attended accessory

parking garage with a maximum capacity of 42 spaces on a portion of the ground floor of an existing 22-story commercial building on property located at 4 New York Plaza (Block 5, Lot 10), in a C5-5 District, within the Special Lower Manhattan District.

Plans for this proposal are on file with the City Planning Commission and may be seen in Room 3N, 22 Reade Street, New York, N.Y. 10007.

(On January 5, 2011, Cal. No. 16, the Commission scheduled January 26, 2011 for a public hearing. On January 26, 2011, Cal. No. 29, the hearing was closed.)

For consideration.

Nos. 16 & 17

CLINTON COMMONS

No. 16

CD 4

C 110125 ZMM

IN THE MATTER OF an application submitted by the Department of Housing Preservation and Development pursuant to Sections 197-c and 201 of the New York City Charter for an amendment of the Zoning Map, Section No. 8c:

- 1. changing from an M1-5 District to an R8A District property bounded by a line midway between West 53rd Street and West 52nd Street, a line 375 feet easterly of Eleventh Avenue, West 52nd Street, and a line 125 feet easterly of Eleventh Avenue; and
- 2. establishing within the proposed R8A District a C2-5 District bounded by a line midway between West 53rd Street and West 52nd Street, a line 375 feet easterly of Eleventh Avenue, West 52nd Street, and a line 125 feet easterly of Eleventh Avenue;

as shown on a diagram (for illustrative purposes only) dated November 15, 2010.

(On January 5, 2011, Cal. No. 17, the Commission scheduled January 26, 2011 for a public hearing. On January 26, 2011, Cal. No. 30, the hearing was closed.)

For consideration.

No. 17

C 110126 HAM

IN THE MATTER OF an application submitted by the Department of Housing Preservation and Development (HPD):

- 1) pursuant to Article 16 of the General Municipal Law of New York State for:
 - a) the designation of property located at 533/543 West 52nd Street (Block 1801, part of Lot 1) as an Urban Development Action Area; and
 - b) an Urban Development Action Area Project for such area; and
- 2) pursuant to Section 197-c of the New York City Charter for the disposition of such property to a developer to be selected by HPD;

to facilitate development of an eleven story building, tentatively known as Clinton Commons, with approximately 103 dwelling units and commercial space.

(On January 5, 2011, Cal. No. 18, the Commission scheduled January 26, 2011 for a public hearing. On January 26, 2011, Cal. No. 31, the hearing was closed.)

For consideration.

No. 18

CHINATOWN BID

CD 1, 2 & 3

IN THE MATTER OF an application submitted by the Department of Small Business Services on behalf of the Chinatown Business Improvement District pursuant to Section 25-405 of the

Administrative Code of the City of New York, as amended, concerning the formation of the Chinatown Business Improvement District.

(On January 5, 2011, Cal. No. 14, the Commission scheduled January 26, 2011 for a public hearing. On January 26, 2011, Cal. No. 32, the hearing was closed.)

For consideration.

N 110156 BDM

CD 4

Nos. 19, 20 & 21

9-17 SECOND AVENUE

No. 19

CD 3

C 110140 HAM

IN THE MATTER OF an application submitted by the Department of Housing Preservation and Development (HPD):

- 1) pursuant to Article 16 of the General Municipal Law of New York State for:
 - a) the designation of property located at 9-17 Second Avenue (Block 456, Lots 27, 28, and 29); as an Urban Development Action Area; and
 - b) an Urban Development Action Area Project for such area; and
- 2) pursuant to Section 197-c of the New York City Charter for the disposition of such property, to a developer to be selected by HPD;

to facilitate the development of a 12-story mixed-use building with approximately 79 residential units.

(On January 26, 2011, Cal. No. 6, the Commission scheduled February 16, 2011 for a public hearing. On February 16, 2011, Cal. No. 28, the hearing was closed.)

For consideration.

No. 20

CD 3

C 110141 PQM

IN THE MATTER OF an application submitted by the Department of Housing Preservation and Development, pursuant to Section 197-c of the New York City Charter for the acquisition of property located at 9, 11-17 Second Avenue (Block 456, lots 27 and 28).

(On January 26, 2011, Cal. No. 7, the Commission scheduled February 16, 2011 for a public hearing. On February 16, 2011, Cal. No. 29, the hearing was closed.)

For consideration.

No. 21

CD 3

IN THE MATTER OF an application submitted by the Department of City Planning pursuant to Section 201 of the New York City Charter, for an amendment of the Zoning Resolution of the City of New York, concerning the Inclusionary Housing Program.

Matter in <u>underline</u> is new, to be added Matter in strikeout is old, to be deleted Matter within # # is defined in Section 12-10 *** indicates where unchanged text appears in the Zoning Resolution

* * *

23-962

Additional requirements for homeownership affordable housing

The additional requirements of this Section shall apply to #homeownership affordable housing# on a #generating site# for the entire #regulatory period#.

* * *

(f) Optional provisions for certain #new construction homeownership affordable housing#

In Community District 3, Borough of Manhattan, #HPD# may modify the requirements for #new construction homeownership affordable housing# to facilitate #development# on a site that has been disposed of pursuant to Article 16 of the General Municipal Law as set forth in this paragraph (f), inclusive.

(1) <u>#HPD# may permit a #household# to occupy a #new construction</u> <u>homeownership affordable housing unit# as rental #affordable housing# if:</u>

N 110165 ZRM

- (i) <u>no more than 120 days prior to the #regulatory agreement date#, such</u> <u>#household# occupied a #dwelling unit# or #rooming unit# in a</u> <u>#building# located on the #zoning lot# of such #new construction</u> <u>homeownership affordable housing#, pursuant to a lease or occupancy</u> <u>agreement to which one or more members of such #household# was a</u> <u>party or pursuant to a statutory tenancy; and</u>
- (ii) <u>no more than 120 days prior to the #regulatory agreement date#, the</u> <u>average rent for all occupied #dwelling units# or #rooming units# in such</u> <u>#building# did not exceed 30 percent of the #low income limit# divided by</u> <u>12; and</u>
- (iii) <u>after the #regulatory agreement date#, such #building# is demolished and</u> <u>replaced with "new construction homeownership affordable housing#.</u>
- (2) <u>#HPD# may permit a #household# that is not an #eligible buyer#, but that meets</u> the requirements of paragraph (f)(1) of this section, to purchase a #new construction homeownership affordable housing unit# at #sale#, provided that such #household# is a #low income household#, #moderate income household# or #middle income household#, as applicable.

Where a #new construction homeownership affordable housing unit# is purchased at a nominal price, the #appreciated price# for such #homeownership affordable housing unit# shall be the product of the #initial price# of such #homeownership affordable housing unit# and the #appreciation index# applicable at #resale# as specified in the #guidelines#.

(fg) Special requirements for #homeownership preservation affordable housing#

* * *

(gh) Special requirements for #homeownership substantial rehabilitation affordable housing#

(On January 26, 2011, Cal. No. 8, the Commission scheduled February 16, 2011 for a public hearing. On February 16, 2011, Cal. No. 30, the hearing was closed.)

For consideration.

BOROUGH OF QUEENS

Nos. 22 & 23

162ND STREET

No. 22

CD 8

C 100228 MMQ

C 100229 HAQ

IN THE MATTER OF an application submitted by the Department of Housing Preservation and Development, pursuant to Sections 197-c and 199 of the New York City Charter and Section 5-430 *et seq.* of the New York City Administrative Code, for an amendment to the City Map involving:

- the elimination, discontinuance and closing of 162nd Street between 86th Avenue and Glenn Avenue; and
- the modification of grades necessitated thereby,

including authorization for any acquisition or disposition of real property related thereto, in accordance with Map No. 5011, dated July 9, 2010 and signed by the Borough President.

(On January 26, 2011, Cal. No. 9, the Commission scheduled February 16, 2011 for a public hearing. On February 16, 2011, Cal. No. 31, the hearing was closed.)

For consideration.

No. 23

CD 8

IN THE MATTER OF an application submitted by the Department of Housing Preservation and Development (HPD):

- 1) pursuant to Article 16 of the General Municipal Law of New York State for:
 - a) the designation of property located at 161-79 86th Street (Block 9774, Lots 165, 167); as an Urban Development Action Area; and
 - b) an Urban Development Action Area Project for such area; and

17

2) pursuant to Section 197-c of the New York City Charter for the disposition of such property to facilitate the disposition of the property through HPD's Asset Sales Program.

(On January 26, 2011, Cal. No. 10, the Commission scheduled February 16, 2011 for a public hearing. On February 16, 2011, Cal. No. 32, the hearing was closed.)

For consideration.

No. 24

COMMUNITY BOARD 6 OFFICE SPACE

CD 6

N 110203 PXQ

IN THE MATTER OF a Notice of Intent to acquire office space submitted by the Department of Citywide Administrative Services, pursuant to Section 195 of the New York City Charter for use of property located at 104-01 Metropolitan Avenue (Block 3240, Lot 41) (Queens Community Board 6 office).

(On February 3, 2011, the Commission duly advertised February 16, 2011 for a public hearing. On February 16, 2011, Cal. No. 33, the hearing was closed.)

For consideration.

III. PUBLIC HEARINGS

BOROUGH OF MANHATTAN

No. 25

WEST 129TH STREET

CD 10

C 110068 MMM

PUBLIC HEARING:

IN THE MATTER OF an application submitted by the New York City Housing Authority pursuant to Sections 197-c and 199 of the New York City Charter, and Section 5-430 *et seq.* of the New York City Administrative Code, for an amendment to the City Map involving:

- the elimination, discontinuance and closing of a cul-de-sac in West 129th Street west of Adam Clayton Powell Jr. Boulevard;
- the establishment of West 129th Street westerly thereof; and
- the modification of grades necessitated thereby,

including authorization for any acquisition or disposition of real property related thereto, in accordance with Map No. 30226, dated November 8, 2010 and signed by the Borough President.

(On February 16, 2011, Cal. No. 1, the Commission scheduled March 2, 2011 for a public hearing which has been duly advertised.)

Close the hearing.

BOROUGH OF QUEENS

Nos. 26 & 27

SOUTH JAMAICA REZONING

No. 26

CD 12

PUBLIC HEARING:

IN THE MATTER OF an application submitted by the Department of City Planning pursuant to Sections 197-c and 201 of the New York City Charter for an amendment of the Zoning Map, Section Nos. 14d, 18c, 18d, 19a and 19b:

- 1. eliminating from within an existing R3-2 District a C1-2 District bounded by:
 - a. 110th Avenue/Brinkerhoff Avenue, 153rd Street, 111th Avenue, and a line 150 feet southwesterly of Sutphin Avenue;
 - b. 112th Avenue, a line 150 feet northeasterly of Sutphin Boulevard, 115th Avenue, Sutphin Boulevard, 115th Avenue, a line 100 feet southwesterly of Sutphin Boulevard, a line 150 feet southeasterly of Linden Boulevard, 149th Street, Linden Boulevard, a line 150 feet southwesterly of Sutphin Boulevard, the southwesterly centerline prolongation of 113th Avenue, and Sutphin Boulevard;
 - c. Foch Boulevard, a line midway between 164th Street and Guy R. Brewer Boulevard, 118th Avenue, Guy R. Brewer Boulevard, a line midway between 118th Road and 119th Avenue, and a line 150 feet southwesterly of Guy R. Brewer Boulevard;
 - d. 121st Avenue, a line 150 feet northeasterly of Sutphin Boulevard, 122nd Avenue, and Sutphin Boulevard;
 - e. a line 100 feet southerly of 123rd Avenue, 142nd Place, Rockaway Boulevard, 143rd Street, a line 100 feet southerly of Rockaway Boulevard, the easterly service road of the Van Wyck Expressway, Rockaway Boulevard, and 140th Street;
 - f. 118th Road, Merrick Boulevard, Victoria Road, Merrill Street, 119th Avenue, and a line 150 feet southwesterly of Merrick Boulevard;
 - g. Garrett Street, Farmers Boulevard, Westgate Street, a line 150 feet easterly of Farmers Boulevard, Bedell Street, Farmers Boulevard, 137th Avenue, and a line

C 110145 ZMQ

150 feet westerly of Farmers Boulevard; and

- h. a line 150 feet northerly of 140th Avenue, Southgate Street, 140th Avenue, and Bedell Street;
- eliminating from within an existing R4 District a C1-2 District bounded by 109th Avenue, Guy R. Brewer Boulevard, a line 150 feet southeasterly of 109th Avenue, and Union Hall Street;
- 3. eliminating from within an existing R3-2 District a C1-3 District bounded by 119th Avenue, a line 100 feet southwesterly of Sutphin Boulevard, a line 100 feet southeasterly of 119th Avenue, and a line midway between 147th Street and Sutphin Boulevard;
- 4. eliminating from within an existing R3-2 District a C1-4 District bounded by a line 100 feet northeasterly of Merrick Boulevard, Anderson Road, Merrick Boulevard, and Leslie Road;
- 5. eliminating from within an existing R3A District a C1-4 District bounded a line 300 feet northwesterly of Sunbury Road, a line 100 feet southwesterly of Irwin Place, Sunbury Road, and Merrick Boulevard;
- 6. eliminating from within an existing R4B District a C1-4 District bounded a line 100 feet northeasterly of Merrick Boulevard, Leslie Road, Merrick Boulevard, and Ursina Road;
- 7. eliminating from within an existing R3-2 District a C2-2 District bounded:
 - a. Phroane Avenue, a line 150 feet northeasterly of Guy R. Brewer Boulevard, Linden Boulevard, Dillon Street, a line 150 feet northwesterly of Linden Boulevard, a line 100 feet southwesterly of Guy R. Brewer Boulevard, 112th Road, and Guy R. Brewer Boulevard;
 - b. 115th Avenue, Sutphin Boulevard, 115th Avenue, a line 150 feet northeasterly of Sutphin Boulevard, 116th Avenue, a line 150 feet northeasterly of Sutphin Boulevard, 119th Avenue, Sutphin Boulevard, 119th Avenue, a line 150 feet southwesterly of Sutphin Boulevard, Foch Boulevard, a line 100 feet southwesterly of Sutphin Boulevard, 116th Avenue, 149th Street, a line 200 feet northerly of 116th Avenue, and a line 100 feet westerly of Sutphin Boulevard,
 - c. a line 150 feet northerly of Rockaway Boulevard, 147th Street, Rockaway Boulevard, 150th Street, a line 150 feet southerly of Rockaway Boulevard, and Inwood Street;
 - d. Foch Boulevard, Merrick Boulevard, 118th Road, and a line 150 feet southwesterly of Merrick Boulevard;

- e. 125th Avenue, Merrick Boulevard, a line perpendicular to the southerly street line of Merrick Boulevard distant 125 feet northwesterly (as measured along the street line) from the point of intersection of the southerly street line of Merrick Boulevard and the southwesterly street line of Belknap Street, a line 100 feet northeasterly of Mathewson Court, a line 100 feet southeasterly of Farmers Boulevard, Mathewson Court, Farmers Boulevard, and a line 100 feet southwesterly of Merrick Boulevard; and
- f. 137th Avenue, Farmers Boulevard, Bedell Street, a line 150 feet southeasterly of Farmers Boulevard, a line 100 feet northerly of 140th Avenue, Farmers Boulevard, 143rd Road, 174th Street, and a line 150 feet northwesterly of Farmers Boulevard;
- 8. eliminating from within an existing R4 District a C2-2 District bounded by108th Avenue, Sutphin Boulevard, 108th Avenue, a line 100 feet northeasterly of Sutphin Boulevard, 110th Avenue/Brinkerhoff Avenue, a line 150 feet southwesterly of Sutphin Boulevard, the southwesterly prolongation of the southeasterly street line of 109th Avenue, Sutphin Boulevard, 109th Avenue, and a line 150 feet southwesterly of Sutphin Boulevard;
- 9. eliminating from within an existing R6 District a C2-2 District bounded by a line 150 feet northerly of Rockaway Boulevard, a line perpendicular to the southwesterly street line of Sutphin Boulevard and passing through the point of intersection of a line 150 feet northerly of Rockaway Boulevard and a line 100 feet southwesterly of Sutphin Boulevard, Sutphin Boulevard, Rockaway Boulevard, and 147th Street;
- 10. eliminating from within an existing R5B District a C2-3 District bounded by a line 115 feet southeasterly of 116th Avenue, Merrick Boulevard, Foch Boulevard, a line 100 feet southwesterly of Merrick Boulevard, a line 200 feet southeasterly of 116th Avenue, and 171st Street;
- 11. changing from an R3-2 District to an R2 District property bounded by:
 - a. 137th Avenue, Eastgate Plaza, Sloan Street, 139th Avenue, Southgate Plaza, 104th Avenue, Thurston Street, and Westgate Street;
 - b. 137th Avenue, a line 100 feet westerly of Farmers Boulevard, 139th Road, and 175th Street;
 - c. the southwesterly boundary line of the Long Island Railroad right-of way (Old Southern Division), 141st Street and its easterly centerline prolongation, 184th Street, Edgewood Avenue, 140th Avenue, the northwesterly prolongation of the southwesterly street line of 180th Street, a line 100 feet northwesterly of 140th Avenue, a line 150 feet easterly of Farmers Boulevard, a line perpendicular to the

northeasterly street line of 182nd Street distant 100 feet southeasterly (as measured along the street line) from the point of intersection of the northeasterly street line of 182nd Street and the easterly street line of Farmers Boulevard, a line midway between Bedell Street and 182nd Street, a line perpendicular to the southwesterly street line of Bedell Street distant 100 feet southeasterly (as measured along the street line) from the point of intersection of the southwesterly street line of Bedell Street line of Farmers Boulevard, Bedell Street, and a line perpendicular to the southwesterly street line of Farmers Boulevard, Bedell Street, and a line perpendicular to the southwesterly street line of Westgate Street distant 160 feet southeasterly (as measured along the street line) from the point of intersection of the southwesterly street line of Farmers Boulevard, Bedell Street distant 160 feet southeasterly (as measured along the street line) from the point of intersection of Farmers Boulevard, Bedell Street distant 160 feet southeasterly (as measured along the street line) from the point of intersection of the southwesterly street line of Farmers Boulevard; and

- d. 137th Avenue, a line midway between 169th Street and 170th Street, 140th Avenue, and a line midway between 167th Street and 168th Street;
- 12. changing from a C8-1 District to an R2 District property bounded by a line 100 feet northwesterly of Merrick Boulevard, a line 260 feet northeasterly of Montauk Street, a line 100 feet southeasterly of Williamson Avenue, and Montauk Street;
- 13. changing from an R3-2 District to an R3-1 District property bounded by:
 - a. Sayres Avenue, the westerly street line of former 166th Street, Linden Boulevard, and Guy R. Brewer Boulevard;
 - b. a line midway between 113th Avenue and Linden Boulevard, 157th Street, 115th Road, and 155th Street;
 - c. Bascom Avenue, 142nd Street, a line midway between Bascom Avenue and Sutter Avenue, a line 100 feet westerly of 143rd Street, 133rd Avenue, 142nd Street, 135th Avenue, a line midway between 140th Street and 142nd Street, 133rd Avenue, a line 100 feet northeasterly of 140th Street, 130th Avenue, a line 150 feet northeasterly of 140th Street, a line perpendicular to the northeasterly street line of 140th Street distant 100 feet south easterly (as measured along the street line) from the point of intersection of the northeasterly street line of 140th Street and the southerly street line of Sutter Avenue, and 140th Street;
 - d. a line 100 feet southerly of Sutter Avenue, 145th Street, 135th Avenue, the westerly boundary line of a park and its northerly and southerly prolongations, 133rd Avenue, and a line midway between 143rd Street and 144th Street;
 - e. 137th Avenue, a line midway 167th Street and 168th Street, 140th Avenue, and Guy R. Brewer Boulevard;

- f. Eastgate Plaza, Springfield Boulevard, 144th Avenue, 185th Street, a line 465 feet southerly of 141st Avenue, a line 100 feet easterly of 185th Street, a line 100 feet southerly of 141st Avenue, a line 170 feet easterly of 185th Street, 141st Avenue and its easterly centerline prolongation, the southwesterly boundary line of the Long Island Railroad right-of way (Old Southern Division), a line perpendicular to the southwesterly street line of Westgate Street distant 160 feet southeasterly (as measured along the street line) from the point of intersection of the southwesterly street line of Westgate Street and the easterly street line of Farmers Boulevard, Westgate Street, Thurston Street, 140th Avenue, Southgate Plaza, 139th Avenue, and Sloan Street;
- 14. changing from an R2 District to an R3-2 District property bounded by a line 175 feet northwesterly of 122nd Avenue, a line 110 feet easterly of Farmers Boulevard, a line 110 feet northeasterly of Nellis Street, 122nd Avenue, a line 230 feet southwesterly of Milburn Street, a line 660 feet northwesterly of Nashville Boulevard, Nellis Street, a line 470 feet northwesterly of Nashville Boulevard, Montauk Street and its northwesterly centerline prolongation, and Farmers Boulevard;
- 15. changing from an R5B District to an R3-2 District property bounded by a line 115 feet southeasterly of 116th Avenue, Merrick Boulevard, Foch Boulevard, a line 100 feet southwesterly of Merrick Boulevard, a line 200 feet southeasterly of 116th Avenue, and 171st Street;
- 16. changing from a C8-1 District to an R3-2 District property bounded by:
 - Linden Boulevard, Guy R. Brewer Boulevard, the southwesterly prolongation of a line 100 feet southeasterly of 115th Avenue, and the southwesterly boundary line of the Long Island Railroad right-of way (Old Southern Division); and
 - b. Anderson Road, a line 120 feet northeasterly of Merrick Boulevard, a line midway between Zoller Road and Eveleth Road, and a line 100 feet northeasterly of Merrick Boulevard;
- 17. changing from an M1-1 District to an R3-2 District property bounded by:
 - a. Farmers Boulevard, Montauk Street and its northwesterly centerline prolongation, a line perpendicular to the southwesterly street line of Montauk Street distant 135 feet southeasterly (as measured along the street line) from the point of intersection of the southwesterly street line of Montauk Street and the southeasterly street line of 122nd Avenue, and the northeasterly boundary line of the Long Island Railroad right-of way (Montauk Division); and
 - b. Mars Place, Farmers Boulevard, Sidway Place, and a line 100 feet southeasterly of Eveleth Road;

18. changing from an R3-2 District to an R3A District property bounded by:

- a. 104th Avenue, Remington Street and its southeasterly centerline prolongation, 109th Avenue, 143rd Street, 110th Avenue/Brinkerhoff Avenue, a line 100 feet southwesterly of Sutphin Avenue, 111th Avenue, a line 150 feet southwesterly of Sutphin Avenue, a line 165 feet southeasterly of 111th Avenue, a line 100 feet southwesterly of Sutphin Avenue, a line 100 feet southeasterly of Linden Boulevard, a line 100 feet northeasterly of 149th Street, a line 100 feet southwesterly and westerly of Sutphin Avenue, 149th Street, 116th Avenue, a line 100 feet southwesterly of Sutphin Avenue, a line perpendicular to the northeasterly street line of 148th Street distant 165 feet northwesterly (as measured along the street line) from the point of intersection of the northeasterly street line of 148th Street and the northerly street line of Foch Boulevard, 148th Street, Foch Boulevard, a line 125 feet southwesterly of Sutphin Avenue, a line 100 feet southeasterly of Foch Boulevard, a line 100 feet southwesterly of Sutphin Avenue, a line 100 feet southeasterly of 119th Avenue, a line 150 feet southwesterly of Sutphin Avenue, 120th Avenue, a line 100 feet northeasterly of 147th Street, a line 100 feet southeasterly of 120th Avenue, a line 80 feet northeasterly of 147th Street, a line 115 feet northwesterly of 123rd Avenue, Sutphin Boulevard, a line 220 feet southeasterly of 123rd Avenue, 147th Street, a line 100 feet northerly of Rockaway Boulevard, 143rd Street, 123rd Avenue, a line 100 feet westerly of 143rd Street, a line 100 feet southerly of 123rd Avenue, 140th Street, Rockaway Boulevard, and the northeasterly service road of the Van Wyck Expressway; and excluding the area bounded by 111th Avenue, 145th Street, a line 425 feet northwesterly of Linden Boulevard, Inwood Street, a line 460 feet northwesterly of Linden Boulevard, a line midway between Inwood Street and 146th Street, a line 300 feet northwesterly of 115th Avenue, Inwood Street, a line 400 feet northwesterly of 115th Avenue, a line midway between 145th Street and Inwood Street, 115th Avenue, 144th Street, Linden Boulevard, 143rd Street, a line 300 feet northwesterly of Linden Boulevard, 144th Street, a line 340 feet northwesterly of Linden Boulevard, and a line midway between 144th Street and 145th Street;
- b. 110th Avenue/Brinkerhoff Avenue, a line midway between Union Hall Street and Guy R. Brewer Boulevard, 111th Avenue, a line perpendicular to the northwesterly street line of Claude Avenue distant 115 feet southwesterly (as measured along the street line) from the point of intersection of the northwesterly street line of Claude Avenue and the southwesterly street line of Guy R. Brewer Boulevard, Claude Avenue, a line 100 feet northeasterly of Dillon Street, Mathias Avenue, a line 100 feet southwesterly of Guy R. Brewer Boulevard, the southwesterly boundary line of the Long Island Railroad right-of way (Old Southern Division), Guy R. Brewer Boulevard, 116th Avenue, 157th Street, 116th Avenue, Barron Street, Foch Boulevard, a line 650 feet southwesterly

of 155th Street, 118th Avenue, 152nd Street, 119th Avenue, 153rd Street, a line midway between 119th Avenue and 119th Road, a line 100 feet northeasterly of Sutphin Boulevard, 115th Avenue, a line 100 feet northeasterly of Sutphin Boulevard, a line 125 feet northwesterly of 114th Road, a line 150 feet northeasterly of Sutphin Boulevard, Linden Boulevard, and a line 100 feet northeasterly of functional strength and the strength and the strength of Sutphin Boulevard; and excluding the area bounded a line midway between 113th Avenue and Linden Boulevard, 157th Street, 115th Road, and 155th Street;

c. 110th Avenue/Brinkerhoff Avenue, a line 100 feet southwesterly of Merrick Boulevard, 111th Avenue, 170th Street, Sayres Avenue, Merrick Boulevard, 113th Avenue, a line 130 feet southwesterly of Merrick Boulevard, Linden Boulevard, 170th Street, a line 200 feet southeasterly of Linden Boulevard, a line 100 feet southwesterly of Merrick Boulevard, 171st Street, a line 100 feet northwesterly of Foch Boulevard, a line midway between 170th Street and 171st Street, a line 280 feet northwesterly of Foch Boulevard, 170th Street, a line 310 feet northwesterly of Foch Boulevard, 169th Street, a line 195 feet southeasterly of 116th Avenue, 168th Street, 116th Avenue, 167th Street, Foch Boulevard, Smith Street, a line 100 feet southeasterly of Foch Boulevard, a line midway between 169th Street and 170th Street, a line 100 feet northwesterly of 118th Avenue, 170th Street, a line midway between Foch Boulevard and 118th Avenue, a line 100 feet southwesterly of Merrick Boulevard, a line 100 feet southeasterly of 119th Avenue, Merrill Street, a line midway between 119th Avenue and 119th Road and its southwesterly prolongation, a line 100 feet southwesterly of Ring Place, 120th Avenue, 172nd Street, a line midway between Victoria Drive and Amelia Road, a line 100 feet southwesterly of Merrill Street, Victoria Drive, Merrill Street, Victoria Road, a line 100 feet northeasterly of Merrill Street, a line 150 feet northwesterly of Baisley Boulevard, Merrill Street, a line 160 feet southeasterly of Brocher Road, a line 100 feet southwesterly of Merrill Street, a line 100 feet southeasterly of Brocher Road, a line 440 feet southwesterly of Merrill Street, a line 75 feet southeasterly of Brocher Road, 172nd Street, Baisley Boulevard, the southwesterly boundary line of the Long Island Railroad right-of way (Old Southern Division), 120th Avenue, Bedell Street, 168th Street, Baisley Boulevard, 167th Street, a line 190 feet northwesterly of Baisley Boulevard, 166th Street, Baisley Boulevard, Lakeview Lane, 122nd Avenue, Lake View Boulevard East, 118th Avenue, Long Street, Foch Boulevard, a line 100 feet southwesterly of Guy R. Brewer Boulevard, 118th Avenue, Guy R. Brewer Boulevard, 119th Avenue, a line 100 feet southwesterly of 164th Street, Foch Boulevard, the southwesterly boundary line of the Long Island Railroad right-of way (Old Southern Division), Guy R. Brewer Boulevard, a line 100 feet southeasterly of 115th Avenue, Marsden Street, 115th Avenue, 165th Street, Linden Boulevard, 167th Street, Sayres Avenue, a line 100 feet northeasterly of Guy R. Brewer Boulevard, 110th Road, and a line midway between Guy R. Brewer Boulevard and 164th Street;

- d. 125th Avenue, a line 620 feet southwesterly of Merrill Street, a line 75 feet northwesterly of 125th Avenue, a line 475 feet southwesterly of Merrill Street, a line 100 feet northwesterly of 125th Avenue, a line 290 feet southwesterly of Merrill Street, 124th Avenue and its northeasterly centerline prolongation, a line 290 feet northeasterly of Merrill Street, a line 100 feet northwesterly of 125th Avenue, a line 100 feet northwesterly of 125th Avenue, a line 235 feet northeasterly of Merrill Street, 125th Avenue, a line 700 feet northeasterly of 174th Place, a line midway between 125th Avenue and 126th Avenue, a line 785 feet northeasterly of 174th Place, 126th Avenue, a line 895 feet northeasterly of 174th Place, a line midway between 126th Avenue and 127th Avenue, a line 875 feet northeasterly of 174th Place, 127th Avenue, a line 100 feet northeasterly of 177th Street, 129th Avenue, a line 60 feet southwesterly of the northwesterly centerline prolongation of 178th Place, a line midway between 129th Avenue, a line 100 feet northwesterly centerline prolongation of 178th Place, a line midway between 129th Avenue, a line 100 feet northwesterly centerline prolongation of 178th Place, a line midway between 129th Avenue, a line 100 feet northwesterly centerline prolongation of 178th Place, a line midway between 129th Avenue, a line 100 feet northwesterly centerline prolongation of 178th Place, a line midway between 129th Avenue and 130th Avenue, 176th Street, 129th Avenue, a line 60 feet southwesterly of the northwesterly centerline prolongation of 178th Place, a line midway between 129th Avenue and 130th Avenue, 176th Street, 129th Avenue, 172nd Street, 126th Avenue and its southwesterly centerline prolongation, and 172nd Street;
- e. Farmers Boulevard, Mathewson Court, a line 90 feet southeasterly of Farmers Boulevard, a line 100 feet northeasterly of Mathewson Court, a line perpendicular to the southwesterly street line of Merrick Boulevard distant 125 feet northwesterly (as measured along the street line) from the point of intersection of the southwesterly street line of Merrick Boulevard and the southwesterly street line of Belknap Street, Merrick Boulevard, Belknap Street, 137th Avenue, and Westgate Street;
- f. 134th Road, Bedell Street, the northeasterly prolongation of the southeasterly street line of 134th Road, the southwesterly boundary line of the Long Island Railroad right-of way (Old Southern Division), the southwesterly centerline prolongation of 133rd Road, Garrett Street, a line 100 feet northwesterly of Farmers Boulevard, 137th Avenue, and 173rd Street;
- g. 140th Avenue, 175th Street, 139th Road, Farmers Boulevard, 140th Avenue, 182nd Street, 141st Avenue, a line 170 feet northeasterly of 185th Street, a line 100 feet southeasterly of 141st Avenue, a line 100 feet northeasterly of 185th Street, a line 465 feet southeasterly of 141st Avenue, 185th Street, 144th Avenue, Springfield Boulevard, North Conduit Avenue, and Guy R. Brewer Boulevard; and
- h. a line perpendicular to the southwesterly street line of 140th Street distant 100 feet southeasterly (as measured along the street line) from the point of intersection of the southwesterly street line of 140th Street and the southerly street line of Rockaway Boulevard, a line 100 feet northerly of Bascom Avenue, a line 100 feet westerly of 143rd Street, Bascom Avenue, 143rd Street, a line 100 feet southerly of Rockaway Boulevard, 150th Street, North Conduit Avenue, the southerly prolongation of the westerly street line of Inwood Street, 135th Avenue, 145th Street, 133rd Avenue, 145th Street, a line 100 feet southerly of Sutter Avenue, a line midway between 143rd Street and 144th Street, 133rd Avenue, the westerly

boundary line of a park and its northerly and southerly prolongations, 135th Avenue, 142nd Street, 133rd Avenue, a line 100 feet westerly of 143rd Street, a line midway between Bascom Avenue and Sutter Avenue, 142nd Street, Bascom Avenue, 140th Street, a line perpendicular to the northeasterly street line of 140th Street distant 100 feet south easterly (as measured along the street line) from the point of intersection of the northeasterly street line of 140th Street, 130th Avenue, a line 150 feet northeasterly of 140th Street, 130th Avenue, a line 100 feet northeasterly of 140th Street, 133rd Avenue, a line midway between 140th Street and 142nd Street, 135th Avenue, a line 115 feet westerly of 142nd Street, North Conduit Avenue, 140th Street, 135th Avenue, and the northeasterly service road of the Van Wyck Expressway;

- 19. changing from an R4 District to an R3A District property bounded by 109th Avenue, a line 100 feet southwesterly of Merrick Boulevard, 110th Avenue/Brinkerhoff Avenue, and a line midway between Guy R Brewer Boulevard and 164th Street;
- 20. changing from a C8-1 District to an R3A District property bounded by a line 150 feet northwesterly of Baisley Boulevard, a line 100 feet northeasterly of Merrill Street, a line perpendicular to the northeasterly street line of Merrill Street distant 90 feet northwesterly (as measured along the street line) from the point of intersection of the northeasterly street line of Merrill Street and the northwesterly street line of Baisley Boulevard, and Merrill Street;
- 21. changing from an R3-2 District to an R3X District property bounded by:
 - a. a line midway between 119th Avenue and 119th Road, 155th Street, 125th Avenue, Sutphin Boulevard, 122nd Avenue, and a line 100 feet northeasterly of Sutphin Boulevard; and
 - b. a line midway between 129th Avenue and 130th Avenue, the northwesterly centerline prolongation of 178th Place, 130th Avenue, a line 100 feet northeasterly of 178th Place, a line midway between 130th Avenue and 130th Road, a line 200 feet northeasterly of 178th Place, 130th Road, a line 260 feet northeasterly of 178th Place, Farmers Boulevard, Garrett Street, and 176th Street;
- 22. changing from an R4 District to an R4-1 District property bounded by:
 - a line 100 feet southeasterly of Liberty Avenue, a line 100 feet southwesterly of Sutphin Boulevard, Lakewood Avenue, Inwood Street, 110th Avenue/Brinkerhoff Avenue, 143rd Street, 109th Avenue, and Remington Street and its southeasterly centerline prolongation;
 - b. 108th Avenue, 155th Street, 110th Avenue/Brinkerhoff Avenue, and a line 100 feet northeasterly of Sutphin Boulevard; and

- c. 107th Avenue, 166th Street, Hendrickson Place, a line 100 feet southwesterly of Merrick Boulevard, 108th Avenue, 167th Street, 108th Road, a line perpendicular to the southerly street line of 108th Road distant 100 feet westerly (as measured along the street line) from the point of intersection of the southerly street line of 108th Road and the southwesterly street line of 169th Place, 108th Drive and its westerly centerline prolongation, a line 100 feet southwesterly of Merrick Boulevard, 109th Avenue, and a line midway between 164th Street and Guy R. Brewer Boulevard;
- 23. changing from an R4 District to an R4A District property bounded by 108th Avenue, the southwesterly boundary line of the Long Island Railroad right-of way (Old Southern Division), 110th Avenue/Brinkerhoff Avenue, and 155th Street;
- 24. changing from an R4 District to an R5 District property bounded by 108th Avenue, 160th Street, 109th Avenue, Union Hall Street, 110th Avenue/Brinkerhoff Avenue, and the southwesterly boundary line of the Long Island Railroad right-of way (Old Southern Division);
- 25. changing from an R3-2 District to an R5B District property bounded by:
 - a. Foch Boulevard, Merrick Boulevard, a line 150 feet northwesterly of Baisley Boulevard, a line 100 feet northeasterly of Merrill Street, Victoria Road, Merrill Street, a line 100 feet southeasterly of 119th Avenue, and a line 100 feet southwesterly of Merrick Boulevard; and
 - b. a line 75 feet southeasterly of Brocher Road, a line 440 feet southwesterly of Merrill Street, a line 100 feet southeasterly of Brocher Road, a line 100 feet southwesterly of Merrill Street, a line 160 feet southeasterly of Brocher Road, Merrill Street, Baisley Boulevard, 124th Avenue, a line 290 feet southwesterly of Merrill Street, a line 100 feet northwesterly of 125th Avenue, a line 185 feet southwesterly of Merrill Street, a line 75 feet northwesterly of 125th Avenue, a line 620 feet southwesterly of Merrill Street, 125th Avenue, and 172nd Street;
- 26. changing from an R4 District to an R5B District property bounded by 104th Road, a line midway between 164th Street and 164th Place, a line 100 feet northwesterly of 107th Avenue, and a line midway between Guy R. Brewer Boulevard and 164th Street;
- 27. changing from a C8-1 District to an R5B District property bounded by:
 - a. Merrick Boulevard, Baisley Boulevard, Merrill Street, a line perpendicular to the northeasterly street line of Merrill Street distant 90 feet northwesterly (as measured along the street line) from the point of intersection of the northeasterly street line of Merrill Street and the northwesterly street line of Baisley Boulevard,

a line 100 feet northeasterly of Merrill Street, and a line 150 feet northwesterly of Baisley Boulevard; and

- b. Baisley Boulevard, Merrill Street, and 124th Avenue;
- 28. changing from an R3-2 District to an R5D District property bounded by:
 - a. 110th Avenue/Brinkerhoff Avenue, a line 100 feet northeasterly of Sutphin Boulevard, Linden Boulevard, a line 150 feet northeasterly of Sutphin Boulevard, a line 125 feet northwesterly of 114th Road, a line 100 feet northeasterly of Sutphin Boulevard, 115th Avenue, a line 100 feet northeasterly of Sutphin Boulevard, 122nd Avenue, Sutphin Boulevard, 120th Avenue, a line 150 feet southwesterly of Sutphin Boulevard, a line 100 feet southeasterly of 119th Avenue, a line 100 feet southwesterly of Sutphin Boulevard, a line 100 feet southeasterly of Foch Boulevard, a line 125 feet southwesterly of Sutphin Boulevard, Foch Boulevard, 148th Street, a line perpendicular to the northeasterly street line of 148th Street distant 165 feet northwesterly (as measured along the street line) from the point of intersection of the northeasterly street line of 148th Street and the northerly street line of Foch Boulevard, a line 100 feet southwesterly of Sutphin Boulevard, 116th Avenue, 149th Street, a line 100 feet westerly of Sutphin Boulevard, a line 100 feet southwesterly of Sutphin Boulevard, a line 100 feet northeasterly of 149th Street, a line 100 feet southeasterly of Linden Boulevard, a line 100 feet southwesterly of Sutphin Boulevard, a line 165 feet southeasterly of 111th Avenue, a line 125 feet southwesterly of Sutphin Boulevard, 111th Avenue, and a line 100 feet southwesterly of Sutphin Boulevard;
 - b. Rockaway Boulevard, 140th Street, a line 100 feet southerly of 123rd Avenue, a line 100 feet easterly of 143rd Street, 123rd Avenue, 143rd Street, a line 100 feet northerly of Rockaway Boulevard, 147th Street, Rockaway Boulevard, 150th Street, a line 100 feet southerly of Rockaway Boulevard, 143rd Street, Bascom Avenue, a line 100 feet westerly of 143rd Street, a line 100 feet northerly of Bascom Avenue, a line perpendicular to the southwesterly street line of 140th Street distant 100 feet southeasterly (as measured along the street line) from the point of intersection of the southwesterly street line of 140th Street and the southerly street line of Rockaway Boulevard, and the northeasterly service road of the Van Wyck Expressway; and
 - c. the northeasterly centerline prolongation of 124th Avenue, Merrick Boulevard, Leslie Road, a line 70 feet northeasterly of Merrick Boulevard, Selover Road, a line 80 feet northeasterly of Merrick Boulevard, Anderson Road, Merrick Boulevard, a line perpendicular to the southwesterly street line of Merrick Boulevard distant 125 feet northwesterly (as measured along the street line) from the point of intersection of the southwesterly street line of Merrick Boulevard and

the southwesterly street line of Belknap Street, a line 100 feet northeasterly of Mathewson Court, a line 90 feet southeasterly of Farmers Boulevard, Mathewson Court, a line 260 feet northeasterly of 178th Place, 130th Road, a line 200 feet northeasterly of 178th Place, a line midway between 130th Avenue and 130th Road, a line 100 feet northeasterly of 178th Place, a line midway between 120th Avenue, the northwesterly centerline prolongation of 178th Place, a line midway between 129th Avenue and 130th Avenue, a line 60 feet southwesterly of the northwesterly centerline prolongation of 178th Place, 129th Avenue, a line 100 feet northeasterly of 177th Street, 127th Avenue, a line 875 feet northeasterly of 174th Place, a line midway between 126th Avenue, a line 785 feet northeasterly of 174th Place, a line midway between 125th Avenue, a line 235 feet northeasterly of 174th Place, a line 100 feet northeasterly of 174th Place, 125th Avenue, a line 235 feet northeasterly of Merrill Street, a line 100 feet northeasterly of 174th Place, 125th Avenue, a line 235 feet northeasterly of Merrill Street; a line 100 feet northwesterly of 125th Avenue, and a line 190 feet northeasterly of Merrill Street;

- 29. changing from an R3A District to an R5D District property bounded by a line 300 feet northwesterly of Sunbury Road, a line 100 feet southwesterly of Irwin Place, Sunbury Road, and Merrick boulevard;
- 30. changing from an R4 District to an R5D District property bounded by:
 - a. 108th Avenue, Sutphin Boulevard, 108th Avenue, a line 100 feet northeasterly of Sutphin Boulevard, 110th Avenue/Brinkerhoff Avenue, and a line 100 feet southwesterly of Sutphin Boulevard; and
 - b. a line 100 feet northwesterly of 109th Avenue, a line midway between Union Hall Street and Guy R. Brewer Boulevard, 109th Avenue, and Union Hall Street;
- 31. changing from an R4B District to an R5D District property bounded by Sunbury Road, a line midway between Merrick Boulevard and Irwin Place, Leslie Road, and Merrick Boulevard;
- 32. changing from a C8-1 District to an R5D District property bounded by:
 - a. Baisley Boulevard, Irwin Place and its northwesterly centerline prolongation, a line 300 feet northwesterly of Sunbury Road, Merrick Boulevard, 124th Avenue and its northeasterly centerline prolongation, and Merrill Street; and
 - b. Anderson Road, a line 100 feet northeasterly of Merrick Boulevard, Eveleth Road, and Merrick Boulevard;
- establishing within a proposed R3-1 District a C1-2 District bounded by 137th Avenue, a line 150 feet northeasterly of Guy R. Brewer Boulevard, 140th Avenue, and Guy R. Brewer Boulevard;

- 34. establishing within a proposed R3-2 District a C1-2 District bounded by a line 175 feet northwesterly of 122nd Avenue, a line 110 feet easterly of Farmers Boulevard, a line 110 feet northeasterly of Nellis Street, 122nd Avenue, Nellis Street, and Farmers Boulevard;
- 35. establishing within a proposed R2 District a C1-3 District bounded by:
 - a line 100 feet northwesterly of 140th Avenue, the southwesterly boundary line of the Long Island Railroad right-of way (Old Southern Division), 140th Avenue, and Bedell Street; and
 - b. a line 100 feet northwesterly of 140th Avenue, a line midway between Thurston Street and Southgate Street, 140th Avenue, and Thurston Street;
- 36. establishing within a proposed R3-1 District a C1-3 District bounded by a line 100 feet northwesterly of 140th Avenue, Westgate Street, Thurston Street, 140th Avenue, and the southwesterly boundary line of the Long Island Railroad right-of way (Old Southern Division);
- 37. establishing within an existing R3-2 District a C1-3 District bounded by:
 - a. Foch Boulevard, a line 100 feet southwesterly of 164th Street, 119th Avenue, Guy r. Brewer Boulevard, 118th Avenue, and a line 100 feet southwesterly of Guy R. Brewer Boulevard;
 - b. Garrett Street, Farmers Boulevard, Westgate Street, a line perpendicular to the southwesterly street line of Westgate Street distant 160 feet southeasterly (as measured along the street line) from the point of intersection of the southwesterly street line of Westgate Street and the easterly street line of Farmers Boulevard, Bedell Street, a line perpendicular to the southwesterly street line of Bedell Street distant 100 feet southeasterly (as measured along the street line) from the point of intersection of the southwesterly street line of Bedell Street and the easterly street line of Farmers Boulevard, a line midway between Bedell Street and 182nd Street, a line perpendicular to the northeasterly street line of 182nd Street distant 100 feet southeasterly (as measured along the street line) from the point of intersection of the northeasterly street line of 182nd Street and the easterly street line of Farmers Boulevard, 182nd Street, a line 150 feet easterly of Farmers Boulevard, a line 100 feet northwesterly of 140th Avenue, the northwesterly prolongation of the southwesterly street line of 180th Street, 140th Avenue, Farmers Boulevard, 139th Road, and a line 100 feet westerly of Farmers Boulevard;

- 38. establishing within a proposed R3-2 District a C1-3 District bounded by a line 100 feet northwesterly of Farmers Boulevard, a line midway between Mars Place and Sidway Place, Farmers Boulevard, and Sidway Place;
- 39. establishing within a proposed R3A District a C1-3 District bounded by:
 - a. Linden Boulevard, Meyer Avenue, and 157th Street;
 - b. a line 115 feet northwesterly of 123rd Avenue, Sutphin Boulevard, 123rd Avenue, and a line 100 feet southwesterly of Sutphin Boulevard; and
 - c. 122nd Avenue, a line 100 feet northeasterly of Guy R. Brewer Boulevard, Baisley Boulevard, 161st Place, a line 100 feet northwesterly of Baisley Boulevard, and a line 100 feet southwesterly of Guy R. Brewer Boulevard;
- 40. establishing within an existing R3X District a C1-3 District bounded by Baisley Boulevard, Guy R. Brewer Boulevard, 128th Avenue, and a line perpendicular to the northwesterly street line of 128th Avenue distant 210 feet southwesterly (as measured along the street line) from the point of intersection of the northwesterly street line of 128th Avenue and the southwesterly street line of Guy R. Brewer Boulevard;
- 41. establishing within an existing R4 District a C1-3 District bounded by 109th Avenue, Guy R. Brewer Boulevard, a line 110 feet southeasterly of 109th Avenue, and a line 100 feet southwesterly of Guy R. Brewer Boulevard;
- 42. establishing within a proposed R5B District a C1-3 District bounded by:
 - Foch Boulevard, Merrick Boulevard, Victoria Road, Merrill Street, a line 100 feet southeasterly of 119th Avenue, and a line 100 feet southwesterly of Merrick Boulevard; and
 - b. a line 120 feet southeasterly of Victoria Road, Merrick Boulevard, Baisley Boulevard, Merrill Street, 124th Avenue, a line 290 feet southwesterly of Merrill Street, a line 100 feet northwesterly of 125th Avenue, a line 475 feet southwesterly of Merrill Street, a line 75 feet northwesterly of 125th Avenue, a line 620 feet southwesterly of Merrill Street, 125th Avenue, 172nd Street, a line 75 feet southeasterly of Brocher Road, a line 440 feet southwesterly of Merrill Street, a line 100 feet southeasterly of Brocher Road, a line 100 feet southwesterly of Merrill Street, a line 100 feet southeasterly of Brocher Road, a line 100 feet southwesterly of Brocher Road, a line 100 feet southwesterly of Brocher Road, a line 100 feet southwesterly of Brocher Road, Merrill Street, a line perpendicular to the northeasterly street line of Merrill Street distant 90 feet northwesterly (as measured along the street line) from the point of intersection of the northeasterly street line of Merrill Street and the northwesterly street line of Merrill Street;

- 43. establishing within a proposed R5D District a C1-3 District bounded by:
 - a. 110th Avenue/Brinkerhoff Avenue, a line 100 feet northeasterly of Sutphin Boulevard, 111th Avenue, a line 100 feet southwesterly of Sutphin Boulevard, a line midway between 110th Road and 111th Avenue, Sutphin Boulevard, 110th Road, and a line 100 feet southwesterly of Sutphin Boulevard;
 - b. 112th Avenue, Sutphin Boulevard, 112th Avenue, a line 100 feet northeasterly of Sutphin Boulevard, Linden Boulevard, a line 150 feet northeasterly of Sutphin Boulevard, a line 125 feet northwesterly of 114th Road, a line 100 feet northeasterly of Sutphin Boulevard, 115th Avenue, Sutphin Boulevard, 115th Avenue, a line 100 feet southwesterly of Sutphin Boulevard, a line 100 feet northeasterly of 149th Street, a line 100 feet southeasterly of Linden Boulevard, and a line 100 feet southwesterly of Sutphin Boulevard;
 - c. 119th Avenue, a line 100 feet northeasterly of Sutphin Boulevard, 119th Road, and Sutphin Boulevard;
 - d. 120th Avenue, a line 100 feet northeasterly of Sutphin Boulevard, 122nd Avenue, and Sutphin Boulevard;
 - e. Rockaway Boulevard, 140th Street, a line 100 feet southerly of 123rd Avenue, 142nd Place, Rockaway Boulevard, 143rd Street, Bascom Avenue, a line 100 feet westerly of 143rd Street, a line 100 feet northerly of Bascom Avenue, a line perpendicular to the southwesterly street line of 140th Street distant 100 feet southeasterly (as measured along the street line) from the point of intersection of the southwesterly street line of 140th Street and the southerly street line of Rockaway Boulevard, and the northeasterly service road of the Van Wyck Expressway;
 - f. Baisley Boulevard, Irwin Place, a line 300 feet northwesterly of Sunbury Road, a line 100 feet southwesterly of Irwin Place, Sunbury Road, a line midway between Irwin Place and Merrick Boulevard, a line 100 feet southeasterly of Sunbury Road, and Merrick Boulevard; and
 - g. Ursina Road, a line midway between Irwin Place and Merrick Boulevard, Leslie Road, a line 70 feet northeasterly of Merrick Boulevard, Selover Road, a line 80 feet northeasterly of Merrick Boulevard, Anderson Road, a line 100 feet northeasterly of Merrick Boulevard, Eveleth Road, and Merrick Boulevard;

- 44. establishing within a proposed R5D District a C1-4 District bounded by a line 100 feet northwesterly of 109th Avenue, a line midway between Union Hall Street and Guy R. Brewer Boulevard, 109th Avenue, and Union Hall Street;
- 45. establishing within an existing R3-2 District a C2-3 District bounded by 112th Road, Guy R. Brewer Boulevard, Phroane Avenue, a line 100 feet northeasterly of Guy R. Brewer Boulevard, Sayres Avenue, Guy R. Brewer Boulevard, Linden Boulevard, and a line 100 feet southwesterly of Guy R. Brewer Boulevard; and
- 46. establishing within a proposed R5D District a C2-3 District bounded by:
 - a. 108th Avenue, a line 100 feet northeasterly of Sutphin Boulevard, 110th Avenue/Brinkerhoff Avenue, and a line 100 feet southwesterly of Sutphin Boulevard;
 - b. 111th Avenue, Sutphin Boulevard, a line 165 feet southeasterly of 111th Avenue, and a line 125 feet southwesterly of Sutphin Boulevard;
 - c. 115th Avenue, Sutphin Boulevard, 115th Avenue, a line 100 feet northeasterly of Sutphin Boulevard, 119th Avenue, a line 100 feet southwesterly of Sutphin Boulevard, a line 100 feet southeasterly of Foch Boulevard, a line 125 feet southwesterly of Sutphin Boulevard, Foch Boulevard, 148th Street, a line perpendicular to the northeasterly street line of 148th Street distant 165 feet northwesterly (as measured along the street line) from the point of intersection of the northeasterly street line of 148th Street and the northwesterly street line of Foch Boulevard, a line 100 feet southwesterly of Sutphin Boulevard, 116th Avenue, 149th Street, and a line 100 feet westerly and southwesterly of Sutphin Boulevard;
 - d. Rockaway Boulevard, 145th Street, a line 100 feet southerly of Rockaway Boulevard, and 144th Street;
 - e. a line 100 feet northerly of Rockaway Boulevard, 147th Street, Rockaway Boulevard, 150th Street, a line 100 feet southerly of Rockaway Boulevard, and Inwood Street; and
 - f. Baisley Boulevard, Merrick Boulevard, a line perpendicular to the southerly street line of Merrick Boulevard distant 125 feet northwesterly (as measured along the street line) from the point of intersection of the southerly street line of Merrick Boulevard and the southwesterly street line of Belknap Street, a line 100 feet northeasterly of Mathewson Court, a line 90 feet southeasterly of Farmers Boulevard, Mathewson Court, a line 260 feet northeasterly of 178th Place, 130th Road, a line 200 feet northeasterly of 178th Place, a line midway between 130th Avenue and 130th Road, a line 100 feet northeasterly of 178th

Place, 130th Avenue, the northwesterly centerline prolongation of 178th Place, a line midway between 129th Avenue and 130th Avenue, a line 60 feet southwesterly of the northwesterly centerline prolongation of 178th Place, 129th Avenue, a line 100 feet northeasterly of 177th Street, 127th Avenue, a line 875 feet northeasterly of 174th Place, a line midway between 126th Avenue and 127th Avenue, a line 895 feet northeasterly of 174th Place, a line midway between 126th Avenue, a line 785 feet northeasterly of 174th Place, a line midway between 125th Avenue, a line 785 feet northeasterly of 174th Place, a line midway between 125th Avenue, a line 235 feet northeasterly of Merrill Street, a line 100 feet northwesterly of 125th Avenue, a line 190 feet northeasterly of Merrill Street, 124th Avenue and its northeasterly centerline prolongation, and Merrill Street;

as shown in a diagram (for illustrative purposes only dated November 29, 2010 and subject to the conditions of CEQR Declaration E-266.

(On February 16, 2011, Cal. No. 2, the Commission scheduled March 2, 2011 for a public hearing which has been duly advertised.)

Close the hearing.

No. 27

CD 12

N 110146 ZRQ

PUBLIC HEARING:

IN THE MATTER OF an application submitted by the Department of City Planning pursuant to Section 201 of the New York City Charter for an amendment of the Zoning Resolution of the City of New York, relating to Article VI, Chapter 3 (Special Regulations Applying to FRESH Food Stores) and Article 1, Chapter 1 (Title, Establishment of Controls and Interpretation of Regulations).

PROPOSED TEXT AMENDMENT TO FRESH FOOD STORES IN COMMUNITY DISTRICT 12, BOROUGH OF QUEENS

Matter in <u>underline</u> is new, to be added; Matter in strikeout is old, to be deleted; Matter within # # is defined in Section 12-10; * * indicates where unchanged text appears in the Zoning Resolution

ARTICLE 1: GENERAL PROVISIONS

Chapter 1

Title, Establishment of Controls and Interpretation of Regulations

* * *

11-151

Special requirements for properties in the Borough of Queens

- (a) The following site, Block 9898, Lots 1 and 117, shall be subject to the provisions of Section 11-15 (Environmental Requirements) governing (E) designations. The City Environmental Quality Review (CEQR) Declarations for these sites shall be listed in Appendix C (City Environmental Quality Review (CEQR) Environmental Designations) of the Zoning Resolution.
- (b) The following special requirements shall apply to a #development#, #enlargement# or change of #use# for properties in the Borough of Queens located within the areas described in the following paragraphs (a)(1) through (e)(5) of this Section:
 - (a)(1) The regulations of an R4 District shall apply within an area bounded by Liberty Avenue, 170th Street, a line 100 feet southeasterly of Liberty Avenue, and a line 100 feet southwesterly of 168th Place.
 - (b)(2) The regulations of a C8-1 District shall apply within an area bounded by Liberty Avenue, a line 100 feet southwesterly of 168th Place, a line 150 feet northwesterly of 104th Avenue, and Merrick Boulevard.
 - (c)(3) The regulations of an M1-1 District shall apply within an area bounded by Liberty Avenue, Sutphin Boulevard, 105th Avenue, a line 50 feet southwesterly of 148th Street, a line 100 feet northwesterly of 105th Avenue, and a line 150 feet northeasterly of Sutphin Boulevard.
 - (d)(4) The regulations of an R6 District with a C2-2 District overlay shall apply within an area bounded by 163rd Street, a line perpendicular to 163rd Street passing through a point distant 109.42 feet as measured along the easterly #street line# of 163rd Street from the intersection of the southeasterly line of Hillside Avenue and the northeasterly line of 163rd Street, a line 86 feet northeasterly of 163rd Street, a line perpendicular to 163rd Street passing through a point 146.92 feet distant as measured along the easterly #street line# of 163rd Street from the intersection of the southeasterly line of Hillside Avenue and the northeasterly line of 163rd Street.

(e)(5) The regulations of a C8-1 District shall apply within an area bounded by Hillside Avenue, a line 388 feet westerly of 144th Street, a line 100 feet northwesterly of 88th Avenue, a line 100 feet northeasterly of 139th Street, a line 120 feet northwesterly of 88th Avenue, a line 60 feet northeasterly of 139th Street, a line 70 feet southeasterly of Hillside Avenue, and 139th Street; and within an area bounded by Queens Boulevard, Hillside Avenue, 139th Street, a line 100 feet southeasterly of Hillside Avenue, a line midblock between 139th Street and Queens Boulevard, a line perpendicular to Queens Boulevard passing through a point distant 140 feet as measured along the northeasterly #street line# of Queens Boulevard from the intersection of the southeasterly line of Hillside Avenue and the northeasterly line of Queens Boulevard.

However, in the event that the Chairperson of the City Planning Commission, based on consultation with the Department of Environmental Protection of the City of New York, provides a certificate of no effect to the Department of Buildings with regard to industrial air emissions for an area described in this Section, the regulations of the zoning districts designated on the #zoning map# shall apply to any #development#, #enlargement# or change of #use# within such area, to the extent permitted under the terms of the certificate of no effect.

* * *

Article VI Special Regulations Applicable to Certain Areas

Chapter 3 Special Regulations Applying to FRESH Food Stores

63-02

Applicability

The regulations of all other chapters of this Resolution are applicable, except as superseded, supplemented or modified by the provisions of this Chapter. In the event of a conflict between the provisions of this Chapter and other regulations of this Resolution, the provisions of this Chapter shall control.

- (a) The provisions of this Chapter shall apply to all #commercial# and #manufacturing districts# in the following areas, except as provided in paragraph (b) of this section:
 - (4) In the Borough of Queens, #Special Downtown Jamaica District#, and portions of Community District 12 outside of the #Special Downtown Jamaica District#, except those portions shown on Map 5 in Appendix A of this Chapter;
 * * *

63-25

Required Accessory Off-street Parking Spaces in Certain Districts

: *

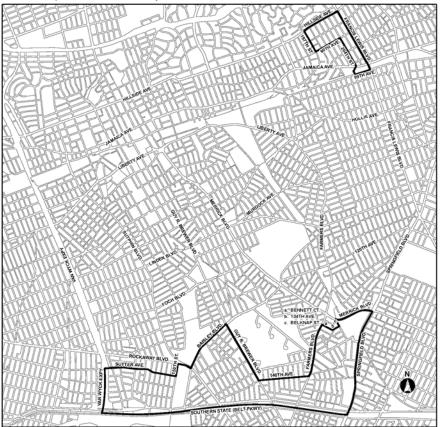
(b) In the Borough of Brooklyn, in those portions of Community District 5 located south of Flatlands Avenue and east of the centerline prolongation of Schenck Avenue, and in the Borough of Queens, where applicable in Community District 12 outside of the #Special Downtown Jamaica District#, a #FRESH food store# shall provide #accessory# off-#street# parking spaces as required for #uses# in parking category B in the applicable #Commercial# and #Manufacturing Districts#.

Appendix A FRESH Food Store Designated Areas: Excluded Portions

* * *

Map 5.

Excluded portions of Community District 12, Queens



(On February 16, 2011, Cal. No. 3, the Commission scheduled March 2, 2011 for a public hearing which has been duly advertised.)

Close the hearing.

No. 28

ADDISLEIGH PARK HISTORIC DISTRICT

CD 12

N 110213 HKQ

PUBLIC HEARING:

IN THE MATTER OF a communication dated February 10, 2011 from the Executive Director of the Landmarks Preservation Commission regarding the landmark designation of Addisleigh Park Historic District, designated by the Landmarks Preservation Commission on February 1, 2011 (List No. 438, LP No. 2405). The Historic District consists of the properties bounded by a line beginning at the southeast corner of Merrick Boulevard and 111th Road, extending easterly along the southern curb line of 111th Road, southerly along the western curb line of 172nd Street to a point in said curb line form by its intersection with a line extending westerly from the northern property line of 172-01 Sayres Avenue, easterly across 172nd Street and along the northern property lines of 172-01 to 172-19 Sayres Avenue, across 173rd Street and along the northern property lines of 173-01 to 173-09 Sayres Avenue, northerly along the western property lines of 111-36 to 111-14 174th Street, easterly along the northern property line of 111-14 174th Street to the western curb line of 174th Street, southerly along said curb line to a point formed by its intersection with a line extending westerly from the northern property line of 111-23 174th Street, easterly across 174th Street and along said property line, northerly along the western property lines of 111-20 and 111-18 175th Street, easterly along the northern property line of 111-18 175th Street, southerly along the western curb line of 175th Street to a point in said curb line formed by its intersection with a line extending easterly from the northern property line of 111-28 175th Street, westerly along said property line, southerly along the eastern property line of 111-28 175th Street, westerly along the southern property line of 111-24 175th Street. southwesterly along the southeastern property line of 111-29 174th Street, westerly along the southern property line of 111-29 174th Street and across 174th Street to the western curb line of 174th Street, southerly along said curb line, crossing Sayres Avenue and continuing along the western curb line of Marne Place to a point in said curb line formed by the intersection of a line extending westerly from the northern property line of 174-05 Adelaide Road, easterly across Marne Place and long the northern property lines of 174-05 to 174-21 Adelaide Road, northerly along the western property line of 174-27 Adelaide Road, easterly along the northern property line of 174-27 Adelaide Road, southerly along the western curb line of 175th Street (crossing Adelaide Road) to a point in said curb line formed by its intersection with a line extending westerly from the northern property line of 112-39 175th Street, easterly across 175th Street and along said property line, northerly along the western property lines of 112-50 to 112-28 175th Place, easterly along the angled northern property line of 112-28 175th Place, across 175th Place and continuing easterly along the northern property line of 112-37 175th Place, southerly along the eastern property lines of 112-37 to 112-49 175th Place, easterly along the northern property line of 112-26 176th Street to the western curb line of 176th Street, southerly along said curb line

to a point formed by its intersection with a line extending westerly from the northern property line of 112-31 176th Street, easterly across 176th Street and along said property line, northerly along the western property lines of 112-24 to 112-04 177th Street, easterly along the northern property line of 112-04 177th Street and across 177th Street to its eastern curb line, northerly along said curb line, easterly along the southern curb line of 112th Avenue, southerly along the eastern property lines of 112-03 and 112-07 177th Street, easterly along the northern property line of 112-08 178th Street, across 178th Street to its eastern curb line, northerly along said curb line, easterly along the southern curb line of 112th Avenue, southerly along the eastern property line of 112-07 178th Street, easterly along the northern property line of 112-06 178th Place, across 178th Place and the northern property line of 112-05 178th Place, southerly along the eastern property lines of 112-05 and 112-09 178th Place, easterly along the northern property line of 112-14 179th Street, across 179th Street to its eastern curb line, northerly along said curb line to a point formed by its intersection with a line extending westerly from the northern property line of 112-11 179th Street, easterly along said property line, southerly along the eastern property lines of 112-11 179th Street to 112-55 179th Street, easterly along the northern property lines of 179-11 and 179-17 Murdock Avenue to the western curb line of 180th Street, southerly along said curb line and across Murdock Avenue to the southwest corner of Murdock Avenue and 180th Street, easterly across 180th Street and along the southern curb line of Murdock Avenue, southerly along the eastern property lines of 114-01 to 115-09 180th Street, westerly along the southern property line of 115-09 180th Street to the eastern curb line of 180th Street, northerly along said curb line to a point formed by its intersection with a line extending easterly from the southern property line of 114-84 180th Street, westerly along the southern property line of 114-84 180th Street, southerly along the eastern property lines of 114-87 to 115-33 179th Street, westerly along the southern property line of 115-33 179th Street, and across 179th Street to the northwest corner of 179th Street and Linden Boulevard, northwesterly along the northeastern curb line of Linden Boulevard, northerly along the eastern curb line of 178th Place to a point formed by its intersection with a line extending easterly from the southern property line of 114-74 178th Place, westerly across 178th place and along the southern property lines of 114-74 178th Place, 178-12 and 178-02 114th Road and across 178th Street to the northwest corner of 178th Street and Linden Boulevard, northwesterly along the northeastern curb line of Linden Boulevard to the southeast corner of Linden Boulevard and 114th Road, northerly across 114th Road to the northern curb line of 114th Road, easterly along said curb line to a point formed by its intersection with a line extending southerly from the western property line of 177-15 114th Road, northerly along said property line, westerly along the southern property line of 114-52 178th Street, southwesterly along the southeastern property line of 177-05 Linden Boulevard (aka 177-05 to 177-13 Linden Boulevard) to the northeastern curb line of Linden Boulevard, northwesterly along said curb line, northerly along the eastern curb line of 177th Street to a point formed by its intersection with a line extending easterly from the southern property line of 114-34 177th Street, westerly across 177th Street and along said property line, southerly along a portion of the eastern property line of 114-34 177th Street, westerly along a portion of the southern property line of 114-34 177th Street, northerly along the western property lines of 114-34 to 114-20 177th Street, westerly along the southern property line of 114-15 176th Street and across 176th Street to the western curb line of 176th Street, southerly along said curb line and across Linden Boulevard to the southern curb line of Linden Boulevard, easterly along said curb line (following its southward curve) to the southwest corner of Linden Boulevard and 177th Street, southerly along the western curb line of 177th Street to a point formed by its intersection with a line extending easterly from the southern property line of 176-16 Linden Boulevard, westerly along said property line, southerly along the eastern property lines of 114-45 (aka 114-45 to 114-49) to 114-83 176th Street to the northern curb line of 115th Avenue, westerly along said curb line, across 176th Street and 175th Place to a point formed by its intersection with a line extending southerly from the western property line of 114-78 175th Place, northerly along the western property lines of 114-78 to 114-34 175th Place and across Linden Boulevard to the northern curb line of Linden Boulevard, westerly along said curb line, across 175th Street, 174th Street, and Murdock Avenue to the northeast corner of Murdock Avenue and Marne Place, northerly along the eastern curbline of Marne Place to a point formed by its intersection with a line extending easterly from the northern property line of 172-01 Linden Boulevard, westerly across Marne Place and along said property line and the southern property line of St. Alban's Memorial Park to the eastern curb line of Merrick Boulevard, and northerly along said curb line to the point of the beginning.

(On February 16, 2011, the Commission duly advertised March 2, 2011 for a public hearing.)

Close the hearing.

BOROUGH OF STATEN ISLAND

No. 29

UNION AVENUE REZONING

CD 1

C 100118 ZMR

PUBLIC HEARING:

IN THE MATTER OF an application submitted by 647-649 Washington Avenue, LLC pursuant to Sections 197-c and 201 of the New York City Charter for an amendment of the Zoning Map, Section No. 20c by changing from an M1-1 District to an R3A District property bounded by the southerly boundary line of a Railroad Right-Of-Way, Union Avenue, Leyden Avenue, and Harbor Road, as shown on a diagram (for illustrative purposes only) dated November 15, 2010 and subject to the conditions of CEQR Declaration E-265.

(On February 16, 2011, Cal. No. 4, the Commission scheduled March 2, 2011 for a public hearing which has been duly advertised.)

Close the hearing.

П	SUN	MON	TUE	WED	THU	FRI	SAT		SUN	MON	TUE	WED	THU	FRI	SAT
JANUARY	2	REVIEW 3	4	CPC 5 PUBLIC MEETING	6	7	8 HEAR'S							1	2
	9	SESSION 10	11	12 12	13	14	15		3		5	6	7	8	9
	16	17 MARTIN LUTHER KING, JR, DAV	18	19	20	21	22	Ľ	10	INDEPENDENCE DAY 11 REVIEW	12	CPC 13 PUBLIC MEETING	14	15	16
	23	24	25	CPC 26 PUBLIC MEETING	27	28	29	12	17	REVIEW SESSION 18	19		21	22	23
	30	REVIEW SESSION 31		MEETING					24	25	26	срс 27	28	29	30
FEBRUARY			1	2	3	4	5		31	REVIEW SESSION	2	CPC 27 PUBLIC MEETING 3	4	5	6
	6	7	8	9	CHINESE NEW YEAR 10	11	12		7	RAMADAN 8	9	CPC 10	11	12	13
	13	14	15		17	18	LINCOLN'S BIRTHDAY	ISC	14	REVIEW SESSION	16	PUBLIC	18	19	20
		REVIEW		PUBLIC				ğ							
	20	21 PRESIDENTS' DAY	22 WASHINGTON'S BIRTHDAY	23	24	25	26	۶	21	22 REVIEW SESSION	23	PUBLIC MEETING	25	26	27
	27	28 REVIEW SESSION							28	29	30	31			
MARCH			1	CPC 2 PUBLIC MEETING	3	4	5						1	2	3
	6	7	8	9 ASH WEDNESDAY	10	11	12	BEF	4	5 LABOR DAY	6 REVIEW SESSION	CPC 7 PUBLIC	8	9	10
	13	14 REVIEW SESSION	15	CPC 16 PUBLIC MEETING	17 ST. PATRICK'S DAY	18	19	PTEMBER	11	12	13	14	15	16	17
	20	21	22	23	24	25	26	EPT	18	19 REVIEW SESSION	20	CPC 21 PUBLIC MEETING	22	23	24
	27	28 REVIEW SESSION	29	CPC 30 PUBLIC MEETING	31		-	SI	25	26	27	28	29 ROSH HASHANAH	30	
Η		SESSION		MEETING		1	2		2		4	CPC 5	HASHANAH 6	7	8 10MI KIPPUR
APRIL	3	4	5	6	7	8	9	×	9	REVIEW SESSION 10	11	PUBLIC MEETING	13	14	KIPPUR 15
	10	11	12	сес 13	14	15	16	OBE	16	COLUMBUS DAY OBSERVED 17	18	срс 19	20	21	22
	17	REVIEW SESSION 18	19	CPC 13 PUBLIC MEETING 20	21	22	23	E	23	REVIEW SESSION 24	25	PUBLIC MEETING 26	27	28	29
	PALM SUNDAY 24	25	PASSOVER 26	срс 27	28	GOOD FRIDAY	30	Ŏ	30	31		DIWALI			
Н	EASTER 1	REVIEW SESSION	3	CPC 27 PUBLIC MEETING 4	5	6	7		_	REVIEW SESSION	1	срс 2	3	4	5
MAY	8	- 9	10		12	13	14	2 2	6	7	8	PUBLIC	10	11	12
		REVIEW		CPC 11 PUBLIC MEETING				ABE		î	ELECTION			VETERANS' DAY	
	15	16	17	18	19	20	21	OVEMBER	13	14 REVIEW SESSION	15	PUBLIC	17	18	19
	22	23 REVIEW SESSION	24	CPC 25 PUBLIC MEETING	26	27	28	Q	20	21	22	23	24 THANKSGMING	25	26
	29	30 MEMORIAL DAY OBSERVED	31						27	28 REVIEW SESSION	29	CPC 30 PUBLIC MEETING			
JUNE				1	2	3	4						1	2	3
	5	6 REVIEW SESSION	CPC 7 PUBLIC MEETING	8	9	10	11	3ER	4	5	6	7	8	9	10
	12	13		15	16	17	18	CEMBE	11	12 REVIEW SESSION	13	CPC 14 PUBLIC MEETING	15	16	17
	19	20 REVIEW SESSION	21	CPC 22 PUBLIC MEETING	23	24	25	<u>ш</u>	18	SESSION 19	20	21	22	23	24
	26	SESSION 27	28		30					KWANZAA 26 BEGINS	27	HANUKKAH 28	29	30	31
ш									CHRISTMAS	CHRISTMAS OBSERVED					

IV. CITY PLANNING COMMISSION 2011 SCHEDULE OF MEETINGS

Review Sessions are held in Spector Hall at 22 Reade Street starting at 1:00 P.M. **Public Meetings** are held in Spector Hall at 22 Reade Street starting at 10:00 A.M.