CITY PLANNING COMMISSION DISPOSITION SHEET

PUBLIC MEETING: WEDNESDAY, MAY 25, 2011 10:00 A.M. SPECTOR HALL 22 READE STREET, NEW YORK 10007 Yvette V. Gruel, Calendar Officer 22 Reade Street, Room 2E New York, New York 10007-1216 (212) 720-3370

III	A.M. SPECTOR H ADE STREET, NE		K 10007								York -720 (York	1000	7-1216	5				
CAL NO.	ULURP NO.	CD NO.		PROJECT NAME									C.P.C. ACTION							
1	C 110250 HAK	16	TRUXTON RESIDENCE								Scheduled to be Heard 6/7/11									
2		10,11		WESTCHESTER SQUARE BID										Favorable Report Adopted						
3	C 110169 PPK	2		BROOKLYN NAVY YARD										11 11						
4	C 070210 ZMQ	7			;	SOLO	W CEN	ITER					п п							
5	C 100342 ZMQ	13			LIN	NDEN	BOUL	EVARI)				Fav. Report Adopted as Modified							
6	C 080440 MMQ	14			ļ	ALMED	DA AVI	ENUE					Favorable Report Adopted							
7	C 080482 ZMR	3			V	VOODE	ROW F	LAZA							"	"				
8	N 080483 ZRR	3				"	"								"	"				
9	N 110040 RAR	3				"	"							Autho	orizatio	on Ap	proved	t		
10	N 080484 RAR	3				"	"						11 11							
11	N 080485 RAR	3		н н								ппп								
12	N 110238 ZAR	1	1	MARKHAM GARDENS SENIOR HOUSING									н							
13	N 110133 ZAR	2		167 NEVADA AVENUE								" "								
14	C 080491 ZMK	1		TEDDY'S BAR AND GRILL									Hearing Closed							
15	C 100175 ZMQ	7		TD BANK									" "							
16	C 110207 ZMQ	2		SU	NNYSII	DE/WC	ODSI	DE RE	ZONI	NG			11 11							
17	N 110208 ZRQ	2			" "									11 11						
COMMIS	SSION ATTENDANCE	i:	Present (P Absent (A		COMMISSION VOTING RECORD: In Favor - Y Oppose - N Abstain - AB Recu									use - R						
		•	alendar Numl		2	3	4	5	6	7	8	9	10	11	12	13				
Amanda	M. Burden, FAICP, 0		alendar Numi	P	Y	Y	Y	Y	Y	Y	Y	Y	Y	Y	12 Y	13 Y				
Kenneth	J. Knuckles, Esq., V	ice Chai	rman	P	Y	Y	Y	Y	Y	Y	Y	Y	Y	Y	Y	Y				
Angela I	M. Battaglia			Р	Υ	Υ	Υ	Υ	Υ	Υ	Υ	Υ	Υ	Υ	Υ	Υ				
Rayann	Besser			Р	Υ	Υ	Υ	Υ	Υ	Υ	Υ	Υ	Υ	Υ	Υ	Υ				
Irwin G.	Cantor, P.E.			Р	Υ	Υ	Υ	N	Υ	Υ	Υ	Υ	Υ	Υ	Υ	Υ				
	. Cerullo, III			Р	Υ	Υ	Υ	Υ	Υ	Υ	Υ	Υ	Υ	Υ	Υ	Υ				
Betty Y.				Р	Υ	Υ	Υ	Υ	Υ	Υ	Y	Υ	Υ	Υ	Υ	Υ				
	. Del Toro			Р	Υ	Υ	Υ	Υ	Υ	Υ	Υ	Υ	Υ	Υ	Υ	Υ				
	W. Eaddy			Р	Υ	Υ	Υ	Υ	Υ	Υ	Υ	Υ	Υ	Υ	Υ	Υ				
	Leventhal			Р	Υ	Υ	Υ	Υ	Υ	Υ	Υ	Υ	Υ	Υ	Υ	Υ				
	ayes Levin A. McRae			Р	Υ	Υ	Υ	Υ	Υ	Υ	Υ	Υ	Υ	Υ	Υ	Υ				
1	A. MCKae . Phillips, Commission	ners		Р	Υ	Υ	Υ	Υ	Y	Y	Υ	Υ	Υ	Υ	Υ	Υ	-			
Mai Ell A	. i ililips, collillissi	Р	Υ	Υ	Υ	N	Υ	Υ	Υ	Υ	Υ	Υ	Υ	Υ	<u> </u>					

MEETING ADJOURNED AT: 11:47 A.M.

CITY PLANNING COMMISSION DISPOSITION SHEET

PUBLIC MEETING: WEDNESDAY, MAY 25, 2011 10:00 A.M. SPECTOR HALL 22 READE STREET, NEW YORK 10007 Yvette V. Gruel, Calendar Officer 22 Reade Street, Room 2E New York, New York 10007-1216 (212) 720-3370

11	A.M. SPECTOR H ADE STREET, NE		K 10007								York) 720-		York	10007	7-1216	•			
CAL NO.	ULURP NO.	CD NO.				PROJ	ECT N	AME						(C.P.C.	ACTIC)N		
18	N 110209 ZRQ	2		SUNNYSIDE/WOODSIDE REZONING									Hearing Closed						
19	C 110225 PPQ	2		GOTHAM CENTER									11 11						
20	C 110228 PCQ	2		FDNY WAREHOUSE									и и						
21	C 110229 PCQ	2		FDNY TRANSMITTER								11 11							
22	C 960011 MMR	1		DE HART AVENUE BRIDGE								п п							
23	C 960021 MMR	1		EATON PLACE BRIDGE									" "						
COMMIS	SSION ATTENDANCE		Present (P) Absent (A)		COMMISSION VOTING RECORD: In Favor - Y Oppose - N Abstain - AB Recuse - R														
		C	alendar Numb	ore.															
Amanda	M. Burden, FAICP,		alchaal Name	C13.															
Kenneth	J. Knuckles, Esq., \	/ice Chai	rman																
Angela I	M. Battaglia																		
Rayann																			
	Cantor, P.E.																		
	. Cerullo, III																		
Betty Y.																			
	. Del Toro W. Eaddy																		
	Leventhal				-														
	ayes Levin		-																
	A. McRae																		
_	. Phillips, Commissi	oners																	
						1			l	1	l	l			l		· '		

MEETING ADJOURNED AT:

COMPREHENSIVE CITY PLANNING CALENDAR

of

The City of New York

CITY PLANNING COMMISSION

WEDNESDAY, MAY 25, 2011

MEETING AT 10:00 A.M. AT SPECTOR HALL
22 READE STREET
NEW YORK, NEW YORK



Michael R. Bloomberg, Mayor
City of New York

[No. 10]

Prepared by Yvette V. Gruel, Calendar Officer

To view the Planning Commission Calendar and/or the Zoning Resolution on the Internet, visit the Department of City Planning (DCP) home page at:

nyc.gov/planning

A

CITY PLANNING COMMISSION

GENERAL RULES OF PROCEDURE AS PERTAINING TO PUBLIC MEETINGS

- 1. A quorum shall consist of seven members.
- 2. Final action by the Commission shall be by the affirmative vote of not less than seven members.
- 3. Except by unanimous consent, matters upon which public hearing are required by law shall lie over until the next meeting following the public hearing.
 - 4. Matters not on the calendar may be considered by unanimous consent.

NOTE - Matters scheduled for public hearing by the City Planning Commission usually appear in three calendars: in Section I, (Scheduling Dates for Future Public Hearings), in Section II, (Reports), and in Section III, (Public Hearings). Matters scheduled for public hearing by Community Boards appear in a separate calendar available in the Calendar Information Office.

NOTICE--CALENDARS: City Planning Commission calendars and disposition sheets are now available on the Department of City Planning's web site (<u>www.nyc.gov/planning</u>). The availability of these documents on-line will occur earlier than the current printed documents.

If you wish to be notified of the web site availability of calendars and disposition sheets, please send your name, organization and E-mail address to the address listed below. Any individual or organization that would like to receive paper copies of the aforementioned documents will be able to do so at a fee of \$120.00 annually. Please have the certified check made out to the **City of New York -- Department of City Planning** to the attention of the Calendar Information Office, 22 Reade Street, Room 2E, New York, New York 10007-1216.

For Calendar Information: call (212) 720-3370.

Note to Subscribers: Notify us of change of address including E-mail by writing to:

City Planning Commission
Calendar Information Office
22 Reade Street - Room 2E
New York, New York 10007-1216

В

CITY PLANNING COMMISSION

22 Reade Street, New York, N.Y. 10007-1216

AMANDA M. BURDEN, FAICP, Chair

KENNETH J. KNUCKLES, Esq., Vice Chairman

ANGELA M. BATTAGLIA

RAYANN BESSER

IRWIN G. CANTOR, P.E.

ALFRED C. CERULLO, III

BETTY Y. CHEN

MARIA M. DEL TORO

RICHARD W. EADDY

NATHAN LEVENTHAL

ANNA HAYES LEVIN

SHIRLEY A. MCRAE

KAREN A. PHILLIPS, Commissioners

YVETTE V. GRUEL, Calendar Officer

The regular public meetings of the Commission shall be held twice monthly on Wednesday at 10:00 a.m. in Spector Hall, 22 Reade Street, Manhattan, unless otherwise ordered.

TABLE OF CONTENTS

WEDNESDAY MAY 25, 2011

Roll Call; Approval of Minutes	1
I. Matters To Be Scheduled for Public Hearing.	1
II. Reports	2
III. Public Hearings	9
IV. Schedule of Meetings: January 1, 2011 – December 31, 2011	. 27

Community Board Public Hearing Notices are available in the Calendar Information Office, Room 2E, 22 Reade Street, New York, N.Y. 10007

The next regular public meeting of the City Planning Commission is scheduled for June 7, 2011 at Spector Hall, 22 Reade Street, New York at 10:00 a.m.

GENERAL INFORMATION

HOW TO PARTICIPATE:

Signing up to speak: Anyone wishing to speak on any of the items listed under "Public Hearing" in this Calendar, is requested to fill out a speaker's slip supplied at the staff desk outside the hearing chambers on the day of the hearing. Speakers on each item will be called in the order these slips are submitted, with the exception that public officials will be allowed to speak first. If a large number of people wish to speak on a particular item, statements will be taken alternating every 30 minutes between those speaking in support of the proposal and those speaking in opposition.

Length of Testimony: In order to give others an opportunity to speak, all speakers are asked to limit their remarks to three minutes.

Written Comments: If you intend to submit a written statement and/or other documents please submit 20 sets of each.

Anyone wishing to present facts or to inform the Commission of their view on an item in this calendar, but who cannot or does not wish to speak at the public hearing, may fill out the form below and return it to the desk outside the hearing chambers or mail their written comments to:

CITY PLANNING COMMISSION Calendar Information Office - Room 2E 22 Reade Street, New York, N.Y. 10007

(Extra copies of this form may be obtained in the Calendar Information Office at the above address.)

Subject _				
Date of Hea	nring	Calendar	No	
Borough _		ULURP No.:	CD No.:	
Position:	Opposed _			
	In Favor			
Comments:				
Name:				
Organizatio	n (if any)			
Addrage:		Title		

MAY 25, 2011

APPROVAL OF MINUTES OF the Regular Meeting of May 11, 2011

I. PUBLIC HEARINGS OF THE FOLLOWING MATTERS TO BE SCHEDULED FOR TUESDAY, JUNE 7, 2011

STARTING AT 10:00 A. M. AT SPECTOR HALL, 22 READE STREET NEW YORK, NEW YORK

BOROUGH OF BROOKLYN

No. 1

TRUXTON RESIDENCE

CD 16 C 110250 HAK

IN THE MATTER OF an application submitted by the Department of Housing Preservation and Development (HPD):

- 1) pursuant to Article 16 of the General Municipal Law of New York State for:
 - a) the designation of property located at 21 Truxton Street (Block 1542, Lot 44), as an Urban Development Action Area; and
 - b) an Urban Development Action Area Project for such area; and
- 2) pursuant to Section 197-c of the New York City Charter for the disposition of such property to a developer to be selected by HPD;

to facilitate development of a five-story building with approximately 48 units, to be developed under the Department of Housing Preservation and Development's Supportive Housing Loan Program.

Resolution for adoption scheduling June 7, 2011 for a public hearing.

II. REPORTS

BOROUGH OF THE BRONX

No. 2

WESTCHESTER SQUARE BID

CD 10 & 11 N 110261 BDX

IN THE MATTER OF an application submitted by the Department of Small Business Services on behalf of the Westchester Square Business Improvement District pursuant to Section 25-405 of the Administrative Code of the City of New York, as amended, concerning the formation of the Westchester Square Business Improvement District.

(On April 13, 2011, Cal. No. 1, the Commission scheduled April 27, 2011 for a public hearing. On April 27, 2011, Cal. No. 4, the hearing was closed.)

For consideration.

BOROUGH OF BROOKLYN

No. 3

BROOKLYN NAVY YARD

CD 2 C 110169 PPK

IN THE MATTER OF an application submitted by the NYC Department of Small Business Services (SBS), pursuant to Section 197-c of the New York City Charter, for disposition to the Brooklyn Navy Yard Development Corporation (BNYDC) of city-owned property located in the Brooklyn Navy Yard at 63 Flushing Avenue, Unit 300, (Block 2023, Lots 1 and 150), Community District 2, pursuant to zoning.

(On April 13, 2011, Cal. No. 2, the Commission scheduled April 27, 2011 for a public hearing. On April 27, 2011, Cal. No. 5, the hearing was closed.)

For consideration.

BOROUGH OF QUEENS

No. 4

SOLOW CENTER

CD 7 C 070210 ZMQ

IN THE MATTER OF an application submitted by Mark E. Solow pursuant to Sections 197-c and 201 of the New York City Charter for an amendment of the Zoning Map, Section No. 10a:

- 1. changing from an M1-1 District to an R6 District property bounded by a line 100 feet northerly of Northern Boulevard, a line 100 feet easterly of Prince Street, Northern Boulevard, and Prince Street; and
- 2. establishing within the proposed R6 District a C2-2 District bounded by a line 100 feet northerly of Northern Boulevard, a line 100 feet easterly of Prince Street, Northern Boulevard, and Prince Street;

as shown on a diagram (for illustrative purposes only) dated January 3, 2011, and subject to the conditions of CEQR Declaration E-269.

(On April 13, 2011, Cal. No. 3, the Commission scheduled April 27, 2011 for a public hearing. On April 27, 2011, Cal. No. 6, the hearing was closed.)

For consideration.

No. 5

LINDEN BOULEVARD

CD 13 C 100342 ZMQ

IN THE MATTER OF an application submitted by Jamaica Associates Inc. pursuant to Sections 197-c and 201 of the New York City Charter for an amendment of the Zoning Map, Section No. 19a, by establishing within an existing R3-2 District a C1-3 District bounded by a line 100 feet northerly of Linden Boulevard, a line 90 feet easterly of 226th Street, Linden Boulevard, and 226th Street, as shown on a diagram (for illustrative purposes only) dated January 3, 2011, and subject to the conditions of CEQR Declaration E-270.

(On March 30, 2011, Cal. No. 4, the Commission scheduled April 13, 2011 for a public hearing. On April 13, 2011, Cal. No. 14, the hearing was closed. On May 11, 2011, Cal. No. 18, the item was laid over.)

For consideration.

No. 6

ALMEDA AVENUE

CD 14 C 080440 MMQ

IN THE MATTER OF an application submitted by the Department of Transportation and the Department of Design and Construction, pursuant to Sections 197-c and 199 of the New York City Charter, for an amendment to the City Map involving:

- the establishment of Almeda Avenue between Barbadoes Drive and the United States Pierhead and Bulkhead Line:
- the delineation of a sewer easement; and
- the extinguishment of a portion of record street,

including authorization for any acquisition or disposition of real property related thereto, in accordance with Map No. 5006, dated June 15, 2010 and signed by the Borough President.

(On April 13, 2011, Cal. No. 4, the Commission scheduled April 27, 2011 for a public hearing. On April 27, 2011, Cal. No. 7, the hearing was closed.)

For consideration.

BOROUGH OF STATEN ISLAND

Nos. 7, 8, 9, 10 & 11

WOODROW PLAZA

No. 7

CD 3 C 080482 ZMR

IN THE MATTER OF an application submitted by Ottavio Savo and Leonello Savo & Woodrow Plaza, LLC pursuant to Sections 197-c and 201 of the New York City Charter for an amendment of the Zoning Map, Section No. 33a, by establishing within an existing R3X District a C2-2 District bounded by a line 100 feet southerly of the former southerly street line of Spar Avenue, a line 440 feet easterly of Rossville Avenue, Woodrow Road and Rossville Avenue, as shown in a diagram (for illustrative purposes only) dated February 28, 2011, and subject to the conditions of CEQR Declaration E-275.

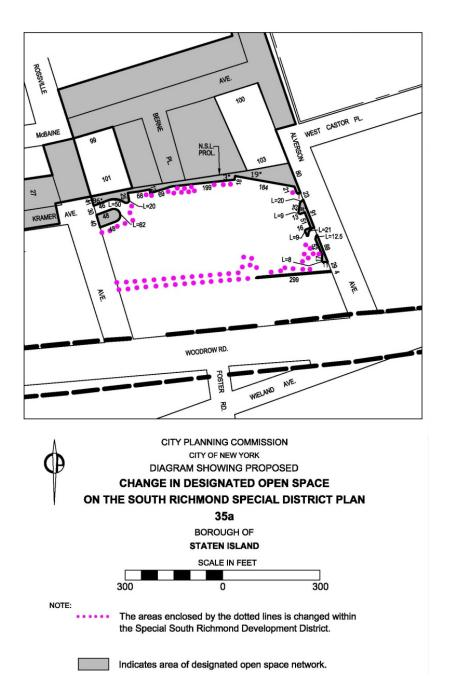
(On April 13, 2011, Cal. No. 5, the Commission scheduled April 27, 2011 for a public hearing. On April 27, 2011, Cal. No. 8, the hearing was closed.)

For consideration.

No. 8

CD 3 N 080483 ZRR

IN THE MATTER OF an application submitted by Ottavio Savo and Leonello Savo & Woodrow Plaza, LLC pursuant to Sections 197-c and 201 of the New York City Charter for an amendment of the Zoning Resolution of the City of New York, concerning the Special South Richmond Development District (Article X, Chapter 7), Appendix A, relating to the modification of designated open space boundaries.



(On April 13, 2011, Cal. No. 6, the Commission scheduled April 27, 2011 for a public hearing. On April 27, 2011, Cal. No. 9, the hearing was closed.)

For consideration.

No. 9

CD 3 N 110040 RAR

IN THE MATTER OF an application submitted by Ottavio Savo and Leonello Savo & Woodrow Plaza, LLC for the grant of authorizations pursuant to Section 107-64 for removal of trees and Section 107-65 for modification of existing topography to facilitate the development of two new commercial buildings at 1243 and 1275 Woodrow Road (Block 6145, Lots 13 & 16) within the Special South Richmond Development District (SSRDD).

Plans for this proposal are on file with the City Planning Commission and may be seen at the Staten Island Office of the Department of City Planning, 130 Stuyvesant Place, 6th floor, Staten Island, New York, 10301.

For consideration.

No. 10

CD 3 N 080484 RAR

IN THE MATTER OF an application submitted by Ottavio Savo and Leonello Savo & Woodrow Plaza, LLC for the grant of an authorization pursuant to Section 107-65 for modification of existing topography to facilitate site alterations for a reconfigured group parking facility at 645 Rossville Avenue (Block 6145, Lots 40 & 300) within the Special South Richmond Development District (SSRDD).

Plans for this proposal are on file with the City Planning Commission and may be seen at the Staten Island Office of the Department of City Planning, 130 Stuyvesant Place, 6th floor, Staten Island, New York, 10301.

For consideration.

No. 11

CD 3 N 080485 RAR

IN THE MATTER OF an application submitted by Ottavio Savo and Leonello Savo & Woodrow Plaza, LLC for the grant of an authorization pursuant to Section 107-68 for modification of group parking facility and access regulations to facilitate the development of two new commercial buildings at 1243 and 1275 Woodrow Road (Block 6145, Lots 13 & 16) within the Special South Richmond Development District (SSRDD).

Plans for this proposal are on file with the City Planning Commission and may be seen at the Staten Island Office of the Department of City Planning, 130 Stuyvesant Place, 6th floor, Staten Island, New York, 10301.

For consideration.

No. 12

MARKHAM GARDENS SENIOR HOUSING

CD 1 N 110238 ZAR

IN THE MATTER OF an application submitted by the New York City Housing Authority for the grant of an authorization pursuant to Section 23-631(i) of the Zoning Resolution to modify the requirements of Section 23-631 (Height and setback in R1, R2, R3, R4 and R5 Districts) to facilitate the development of a 5-story non-profit residence for the elderly, on property located on Block 169, Lots 1-10, 12-16, 19-23, 26-31 & 35, in an R3-2 District.

Plans for this proposal are on file with the City Planning Commission and may be seen in Room 3N, 22 Reade Street, New York, N.Y. 10007.

For consideration.

No. 13

167 NEVADA AVENUE

CD 2 N 110133 ZAR

IN THE MATTER OF an application submitted by David Flynn for the grant of authorization pursuant to Section 105-421 and Section 105-425 of the Zoning Resolution involving modification of topographic features on Tier I sites and modification of botanic environment and tree preservation and planting requirements to facilitate development of a single-family residence with an accessory in-ground swimming pool, paved patio and retaining wall at 167 Nevada Avenue (Block 952, Lot 267) within the Special Natural Area District (NA-1).

Plans for this proposal are on file with the City Planning Commission and may be seen at the Staten Island Office of the Department of City Planning, 130 Stuyvesant Place, 6th floor, Staten Island, New York, 10301.

For consideration.

III. PUBLIC HEARINGS

BOROUGH OF BROOKLYN

No. 14

TEDDY'S BAR AND GRILL

CD 1 C 080491 ZMK

PUBLIC HEARING:

IN THE MATTER OF an application submitted by The Glef, Ltd. pursuant to Sections 197-c and 201 of the New York City Charter for an amendment of the Zoning Map, Section No 12c, by establishing within an existing R6B District a C2-4 District bounded by a line midway between North 9th Street and North 10th Street, Berry Street, North 7th Street, and a line 100 feet northwesterly of Berry Street, as shown on a diagram (for illustrative purposes only) dated February 28, 2011.

(On May 11, 2011, Cal. No. 1, the Commission scheduled May 25, 2011 for a public hearing which has been duly advertised.)

Close the hearing.

BOROUGH OF QUEENS

No. 15

TD BANK

CD 7 C 100175 ZMQ

PUBLIC HEARING:

IN THE MATTER OF an application submitted by TD Bank, NA pursuant to Sections 197-c and 201 of the New York City Charter for an amendment of the Zoning Map, Section No. 7d, by establishing within an existing R3A District a C1-2 district bounded by 14th Avenue, Cross Island Parkway Service Road South, a line 100 feet northerly of 15th Avenue, and 148th Street, as

shown on a diagram (for illustrative purposes only) dated February 14, 2011, and subject to the conditions of CEQR Declaration E-271.

(On May 11, 2011, Cal. No. 2, the Commission scheduled May 25, 2011 for a public hearing which has been duly advertised.)

Close the hearing.

Nos. 16, 17, & 18

SUNNYSIDE/WOODSIDE REZONING

No. 16

CD 1 C 110207 ZMQ

PUBLIC HEARING:

IN THE MATTER OF an application submitted by the Department of City Planning pursuant to Sections 197-c and 201 of the New York City Charter for an amendment of the Zoning Map, Section Nos. 9b and 9d:

- 1. eliminating from within an existing R5 District a C1-2 District bounded by:
 - a. a line 150 feet northerly of Queens Boulevard, 41st Street, Queens Boulevard, 40th Street, a line 150 southerly of Queens Boulevard, and a line midway between 39th Place and 39th Street;
 - b. a line 150 northerly of 47th Avenue, 40th Street, 47th Avenue, and a line midway between 39th Place and 39th Street;
 - c. a line 150 northwesterly of Greenpoint Avenue, 42nd Street, Greenpoint Avenue, 43rd Street, 47th Avenue, a line 150 feet southeasterly of Greenpoint Avenue, 48th Avenue, and 41st Street;
 - d. a line 150 feet northerly of 48th Avenue, 44th Street, 48th Avenue, and 43rd Street; and
 - e. 47th Avenue, 48th Street, a line 150 feet southerly of 47th Avenue, and 47th Street;

- 2. eliminating from within an existing R6 District a C1-2 District bounded by a line 150 feet northeasterly of 39th Avenue, a line midway between 61st Street and 62nd Street, a line 150 feet northeasterly of Roosevelt Avenue, 63rd Street, a line 150 northeasterly of 39th Avenue, 65th Street, a line 150 feet southerly of Roosevelt Avenue, a line 150 southeasterly of 61st Street, Woodside Avenue, 60th Street, Roosevelt Avenue, 59th Street, a line 150 feet northwesterly of Roosevelt Avenue, the northeasterly boundary line of the Long Island Railroad right-of-way (Main Line), and 61st Street;
- 3. eliminating from within an existing R7-1 District a C1-2 District bounded by:
 - a. a line 150 northerly of Queens Boulevard, 44th Street, Queens Boulevard, and 41st Street; and
 - b. a line 150 northerly of 47th Avenue, 44th Street, 47th Avenue, and 43rd Street;
- 4. eliminating from within an existing R5 District a C2-2 District bounded by Queens Boulevard, 41st Street, a line 150 feet southerly of Queens Boulevard, and 40th Street;
- 5. eliminating from within an existing R6 District a C2-2 District bounded by:
 - a. a line 150 northerly of 43rd Avenue, 52nd Street, a line 150 northwesterly of Roosevelt Avenue, Skillman Avenue, 55th Street, Roosevelt Avenue, 43rd Avenue, 51st Street, Roosevelt Avenue, 50th Street, 43rd Avenue, and a line midway between 50th Street and 49th Street;
 - b. Woodside Avenue, 58th Street, a line 150 northeasterly of Woodside Avenue, 59th Street, Roosevelt Avenue, and 57th Street; and
 - c. a line 100 feet northerly of Roosevelt Avenue, 69th Street, 38th Avenue, a line 100 feet easterly of 69th Street, a line 100 feet northerly of Roosevelt Avenue, 70th Street and its northerly centerline prolongation, a line 150 feet southerly of Roosevelt Avenue, 65th Place, and 65th Street;
- 6. eliminating from within an existing R7-1 District a C2-2 District bounded by:
 - a. Queens Boulevard, 44th Street, a line 150 feet southerly of Queens Boulevard, and 41st Street; and
 - b. 43rd Avenue, 50th Street, a line 100 feet northwesterly of Roosevelt Avenue, and a line midway between 50th Street and 49th Street
- 7. changing from an R7-1 District to an R4 District property bounded by Skillman Avenue L. Mumford Way, 48th Street, a line 190 feet southerly of 43rd Avenue, a line midway

- between 48th Street and 47th Street, a line 200 feet northerly of Queens Boulevard, and a line 72 feet westerly of 47th Street;
- 8. changing from a C4-2 District to an R4 District property bounded by a line 200 feet northerly of Queens Boulevard, a line midway between 47th Street and 48th Street, a line 96 feet northerly of Queens Boulevard, 47th Street, a line 45 feet northerly of Queens Boulevard, and a line 72 feet westerly of 47th Street;
- 9. changing from an M1-1 District to an R4 District property bounded by a line 100 feet northerly of 39th Avenue Middleburg Avenue, 48th Street, 39th Avenue Middleburg Avenue, and a line 200 feet westerly of 48th Street;
- 10. changing from an R4 District to an R4-1 District property bounded by the northerly boundary line of the Long Island Rail Road Railroad right-of-way (Main Line), a line 125 feet westerly of 54th Street, a line 100 feet northerly of 39th Avenue, 55th Street and its northerly centerline prolongation, the northeasterly boundary line of the Long Island Rail Road Railroad right-of-way (Main Line), 57th Street, a line 100 feet southerly of 39th Avenue, a line midway between 57th Street and 58th Street, a line 500 feet southerly of 39th Avenue, a line midway between 54th Street and 55th Street, and Woodside Avenue;
- 11. changing from an R6 District to an R4-1 District property bounded by:
 - a. 37th Avenue, 64th Street, a line 100 feet northerly of 39th Avenue, and a line midway between 62nd Street and 61st Street; and
 - b. a line perpendicular to the easterly street line of 63rd Street distant 100 feet southerly (as measured along the street line) from the point of intersection of the southerly street line of Roosevelt Avenue and the easterly street line of 63rd Street, a line midway between 63rd Street and 64th Street, a line 100 southerly of Roosevelt Avenue, a line 530 feet northerly of Woodside Avenue, 65th Place, a line 240 feet southerly of Roosevelt Avenue, 67th Street, a 390 feet northerly Woodside Avenue, a line midway between 65th Place and Burrough Place, a line 110 feet northerly of Woodside Avenue, 64th Street, Trimble Road, and 63rd Street;
- 12. changing from an R4 District to an R5B District property bounded by:
 - a. a line 380 feet southerly of 39th Avenue-Middleburg Avenue, a line midway between 49th Street Heiser Street and 50th Street, a line 100 feet southerly of 39th Avenue-Middleburg Avenue, 50th Street, a line 150 feet southerly of 39th Avenue-Middleburg Avenue, a line midway between 50th Street and 51st Street, a line 100 feet southerly of 39th Avenue Middleburg Avenue, 51st Street, a line 250 feet northerly of Skillman Avenue, a line midway between 51st Street and 52nd Street,

- a line 320 feet northerly of Skillman Avenue, 52^{nd} Street, a line 100 feet northerly of Skillman Avenue, and 49^{th} Street; and
- b. Barnett Avenue, a line 100 feet easterly of 52nd Street, a line 100 feet northerly of 39th Avenue, Woodside Avenue, a line midway between 54th Street and 55th Street, a line 500 feet southerly of 39th Avenue, a line midway between 57th Street and 58th Street, a line 100 feet southerly of 39th Avenue, the northeasterly boundary line of the Long Island Rail Road Railroad right-of-way (Main Line), a line 150 feet northerly of Roosevelt Avenue, a line 150 feet northerly of Woodside Avenue, 58th Street, Woodside Avenue, 57th Street, Roosevelt Avenue, Skillman Avenue, 54th Street, 39th Drive, 52nd Street, 39th Avenue, and 52nd Street;
- 13. changing from an R5 District to an R5B District property bounded by:
 - a. Skillman Avenue, 40th Street, a line 200 feet northerly of 43rd Avenue, 39th Place, a line 125 feet southerly of 43rd Avenue, and a line midway between 39th Place and 39th Street;
 - b. a line 100 feet southerly of Queens Boulevard, 50th Street, 47th Avenue, and 49th Street; and
 - c. a line 100 feet southerly of 37th Avenue, 61st Street, a line 100 feet northerly of Roosevelt Avenue, the northeasterly boundary line of the Long Island Rail Road Railroad right-of-way (Main Line), 58th Street, 38th Avenue, and a line midway between 57th Street and 58th Street;
- 14. changing from an R6 District to an R5B District property bounded by a line 150 feet northerly of Woodside Avenue, a line 150 feet northerly of Roosevelt Avenue, the northeasterly boundary line of the Long Island Rail Road Railroad right-of-way (Main Line), a line 100 feet northerly of Roosevelt Avenue, a line perpendicular to the easterly street line of 60th Street distant 150 northerly (as measured along the street line) from the point of intersection of the easterly street line of 60th Street and the northerly street line of Roosevelt Avenue, 60th Street, a line perpendicular to the westerly street line of 60th Street distant 100 feet northerly (as measured along the street line) from the point of intersection of the westerly street line of 60th Street and the northerly street line of Roosevelt Avenue, a line midway between 59th Street and 60th Street, a line 100 feet northerly of Roosevelt Avenue, 59th Street, a line 100 feet northerly of Woodside Avenue, and 58th Street;
- 15. changing from an R7-1 District to an R5B District property bounded by Skillman Avenue-Lewis Mumford Way, a line 72 feet westerly of 47th Street, a line 100 feet southerly of Skillman Avenue Lewis Mumford Way, and 43rd Street;
- 16. changing from an R4 District to an R5D District property bounded by:

- a. a line 175 feet northerly of Skillman Avenue, a line midway between 48th Street-Gosman Avenue and 48th Street Heiser Street, Skillman Avenue, and 48th Street-Gosman Avenue; and
- b. a line 100 feet northerly of Skillman Avenue, 52nd Street, Skillman Avenue, and a line midway between 50st Street and 51th Street;
- 17. changing from an R5 District to an R5D District property bounded by:
 - a. a line 100 feet southerly of Queens Boulevard, a line midway between 41st Street and 40th Street, 47th Avenue, 41st Street, a line 200 feet southerly of 47th Avenue, 40th Street, 47th Avenue, and a line midway between 39th Place and 39th Street; and
 - b. a line 100 feet southeasterly of Greenpoint Avenue, 44th Street, 48th Avenue, and 43rd Street;
- 18. changing from an R6 District to an R5D District property bounded by:
 - a. Skillman Avenue, the southerly centerline prolongation of 54th Street, a line 100 feet northwesterly of Roosevelt Avenue, 52nd Street, a line 65 feet northerly of 43rd Avenue, a line 100 feet westerly of 52nd Street, a line 100 feet southerly of Skillman Avenue, and a line 100 feet easterly of 51st Street;
 - b. 37th Avenue, a line midway between 61st Street and 62nd Street, a line 100 feet northerly of 39th Avenue, 64th Street, 37th Avenue, the northeasterly boundary line of the New York Conn. Rail Road Railroad right-of-way, a line 100 feet northerly of Roosevelt Avenue, 65th Street, a line 100 feet northerly of 39th Avenue, a line midway between 64th Street and 65th Street, 39th Avenue, 64th Street, a line 100 feet northerly of Roosevelt Avenue, and 61st Street; and
 - c. a line 100 feet southerly of Roosevelt Avenue, the northeasterly boundary line of the New York Conn. Rail Road Railroad right-of-way, Woodside Avenue, 64th Street, a line 110 feet northerly Woodside Avenue, a line midway between 65th Place and Burrough Place, a line 390 feet northerly of Woodside Avenue, 67th Street, a line 240 feet southerly of Roosevelt Avenue, 65th Place, and a line 530 feet northerly of Woodside Avenue;
- 19. changing from an R7-1 District to an R5D District property bounded by:
 - a. Skillman Avenue, a line midway between 49th Street and 50th Street, 43rd Avenue, and 48th Street; and

- b. a line 100 feet northerly of Skillman Avenue, 54th Street, Skillman Avenue, and 52nd Street;
- 20. changing from an R5 District to an R6A District property bounded by:
 - a. a line 100 feet southerly of Queens Boulevard, 41st Street, 47th Avenue, and a line midway between 41st Street and 40th Street; and
 - b. 47th Avenue, 48th Street, a line 100 feet southerly of Queens Boulevard, 49th Street, a line 300 feet southerly of 47th Avenue, 48th Street, a line 100 feet southerly of 47th Avenue, 44th Street, a line 100 feet southeasterly of Greenpoint Avenue, 43rd Street, 48th Avenue, 40th Street, a line 200 feet southerly of 47th Avenue, and 41st Street;
- 21. changing from an R7-1 District to an R6A District property bounded by a line 100 feet southerly of Queens Boulevard, 44th Street, 47th Avenue, and 41st Street;
- 22. changing from a C4-2 District to an R6A District property bounded by a line 100 feet southerly of Queens Boulevard, Greenpoint Avenue, 48th Street, 47th Avenue, and 44th Street;
- 23. changing from an M1-1 District to an R6A District property bounded by Barnett Avenue, a line 200 feet westerly of 48th Street, and 39th Avenue Middleburg Avenue;
- 24. changing from an R4 District to an R7A District property bounded by a line 175 feet northerly of Skillman Avenue, 49th Street Heiser Street, a line 100 feet northerly of Skillman Avenue, a line midway between 50th Street and 51st Street, Skillman Avenue, and a line midway between 48th Street Gosman Avenue and 48th Street Heiser Street;
- changing from an R5 District to an R7A District property bounded by Skillman Avenue, 41st Street, a line 100 feet northerly of Queens Boulevard, a line midway between 39th Place and 39th Street, a line 125 feet southerly of 43rd Avenue, 39th Place, a line 200 feet northerly of 43rd Avenue, and 40th Street;
- changing from an R6 District to an R7A District property bounded by Skillman Avenue, a line 100 feet easterly of 51st Street, a line 100 feet southerly of Skillman Avenue, a line 100 feet westerly of 52nd Street, 43rd Avenue, a line midway between 49th Street and 50th Street, a line 100 feet southerly of Skillman Avenue, and 51st Street;
- 27. changing from an R7-1 District to an R7A District property bounded by:
 - a. Skillman Avenue, 43rd Street, a line 100 feet southerly of Skillman Avenue-L. Mumford Way, a line 72 feet westerly of 47th Street, a line 200 feet northerly of

- Queens Boulevard, 44th Street, a line 100 feet northerly of Queens Boulevard, and 41st Street;
- b. 43rd Avenue, 50th Street, a line 100 northwesterly of Roosevelt Avenue, a line 100 feet northerly of Queens Boulevard, 48th Street, a line 200 feet northerly of Queens Boulevard, a line midway between 47th Street and 48th Street, a line 190 feet southerly of 43rd Avenue, and 48th Street; and
- c. Skillman Avenue, 51st Street, a line 100 feet southerly of Skillman Avenue, and a line midway between 49th Street and 50th Street;
- 28. changing from a C4-2 District to an R7A District property bounded by:
 - a. a line 200 feet northerly of Queens Boulevard, a line 72 feet westerly of 47th Street, a line 100 feet northerly of Queens Boulevard, and 44th Street; and
 - b. a line 200 feet northerly of Queens Boulevard, 48th Street, a line 100 feet northerly of Queens Boulevard, and a line midway between 47th Street and 48th Street:
- 29. changing from an R5 District to an R7X District property bounded by a line 100 feet northerly of Queens Boulevard, 41st Street, a line 100 feet southerly of Queens Boulevard, and a line midway between 39th Place and 39th Street;
- 30. changing from an R7-1 District to an R7X District property bounded by a line 100 feet northerly of Queens Boulevard, 44th Street, a line 100 feet southerly of Queens Boulevard, and 41st Street;
- 31. changing from a C4-2 District to a C4-5X District property bounded by a line 100 feet northerly of Queens Boulevard, a line 72 feet westerly of 47th Street, a line 45 feet northerly of Queens Boulevard, 47th Street, a line 96 feet northerly of Queens Boulevard, a line midway between 47th Street and 48th Street, a line 100 feet northerly of Queens Boulevard, 48th Street, Greenpoint Avenue, a line 100 feet southerly of Queen Boulevard, and 44th Street;
- 32. changing from a C8-1 District to a C4-5X District property bounded by Queens Boulevard, 50th Street, a line 100 feet southerly of Queens Boulevard, and 48th Street;
- 33. establishing within an existing R4 District a C1-3 District bounded by 39th Avenue Middleburg Avenue, 51st Street, a line 100 feet southerly of 39th Avenue Middleburg Avenue, and a line midway between 51st Street and 50th Street;
- 34. establishing within a proposed R5D District a C1-3 District bounded by:

- a. a line 100 feet northerly of 47th Avenue, 40th Street, 47th Avenue, and a line midway between 39th Place and 39th Street;
- b. a line 100 feet northerly of 48th Avenue, a line midway between 43rd Street and 44th Street, 48th Avenue, and 43rd Street;
- c. a line 100 feet northerly of Skillman Avenue, a line midway between 51st Street and 52nd Street, Skillman Avenue, and a line midway between 50th Street and 51st Street;
- d. a line 100 feet northerly of 39th Avenue, a line midway between 61st Street and 62nd Street, 39th Avenue, and 61st Street;
- e. a line 100 feet northerly of 39th Avenue, 64th Street, 39th Avenue, and 63rd Street;
- f. a line 100 feet northerly of Woodside Avenue, 68th Street, Woodside Avenue, 67th Street; and
- g. a line 100 feet northerly of Woodside Avenue, 70th Street, Woodside Avenue, and 69th Street;
- 35. establishing within an existing R6 District a C1-3 District bounded by the northeasterly boundary line of the Long Island Rail Road Railroad right-of-way (Main Line), Woodside Avenue, and the southerly centerline prolongation of 62nd Street;
- 36. establishing within a proposed R6A District a C1-3 District bounded by:
 - a. a line 100 feet northerly of 47th Avenue, 43rd Street, 47th Avenue, and 42nd Street; and
 - b. a line 170 feet northerly of 47th Avenue, a line midway between 47th Street and 48th Street, a line 100 feet northerly of 47th Avenue, 48th Street, a line 100 feet southerly of 47th Avenue, 47th Street, 47th Avenue, 46th Street, a line 100 feet northerly of 47th Street, and a line midway between 46th Street and 47th Street;
- 37. establishing within a proposed R7A District a C1-3 District bounded by:
 - a. a line 100 feet northerly of 43rd Avenue, a line midway between 44th Street and 45th Street, a line 100 feet southerly of 43rd Avenue, 44th Street, a line 50 feet southerly of 43rd Avenue, 43rd Street, a line 150 feet southerly of 43rd Avenue, 42nd Street, a line 100 feet southerly of 43rd Avenue, 41st Street, 43rd Avenue, and 44th Street:
 - b. 43rd Avenue, 46th Street, a line 100 feet southerly of 43rd Avenue, and 45th Street;

- c. a line 100 feet northerly of Skillman Avenue, 49th Street, Skillman Avenue, and a line midway between 48th Street Gosman Avenue and 49th Street Heiser Street; and
- d. a line 100 feet northerly of Skillman Avenue, a line midway between 51st Street and 50th Street, Skillman Avenue, and 50th Street;
- 38. establishing within a proposed R5B District a C1-4 District bounded by a line 125 feet northerly of Woodside Avenue, 59th Street, a line 100 feet northerly of Woodside Avenue, and a line midway between 59th Street and 58th Street;
- 39. establishing within a proposed R5D District a C1-4 District bounded by:
 - a. a line 75 feet northerly of 43rd Avenue, 49th Street, a line 100 feet northerly of 43rd Avenue, a line midway between 50th Street and 49th Street, 43rd Avenue, and a line midway between 49th Street and 48th Street;
 - b. 39th Avenue, a line midway between 61st Street and 62nd Street, 280 feet southerly of 39th Avenue, 62nd Street, a line 100 feet northerly of Roosevelt Avenue, and 61st Street:
 - c. 39th Avenue, 64th Street, a line 100 feet northerly of Roosevelt Avenue, and a line midway between 63rd Street and 62nd Street; and
 - d. 38th Avenue, a line 100 feet easterly of 69th Street, a line 100 feet northerly of Roosevelt Avenue, and 69th Street;
- 40. establishing within an existing R6 District a C1-4 District bounded by:
 - a. 43rd Avenue, 51st Street, Roosevelt Avenue, and 50th Street;
 - b. a line 65 feet northerly of 43rd Avenue, 52nd Street, a line 100 feet northwesterly of Greenpoint Avenue, the southerly centerline prolongation of 54th Street, Skillman Avenue, 55th Street, Roosevelt Avenue, 43rd Avenue, and a line 100 feet westerly of 52nd Street; and
 - c. Woodside Avenue, 58th Street, a line 100 feet northerly of Woodside Avenue, 59th Street, a line 100 feet northerly of Roosevelt Avenue, a line midway between 59th Street and 60th Street, a line perpendicular to the westerly street line of 60th Street distant 100 feet northerly (as measured along the street line) from the point of intersection of the northerly street line of Roosevelt Avenue and the westerly street line of 60th Street, 60th Street, a line perpendicular to the easterly street line of 60th Street distant 150 feet distant northerly (as measured along the street line)

from the point of intersection of the northerly street line of Roosevelt Avenue and the easterly street line of 60th Street, a line 100 feet northerly of Roosevelt Avenue, 64th Street, 39th Avenue, a line midway between 64th Street and 65th Street, a line 100 feet northerly of 39th Avenue, 65th Street, a line 100 feet northerly of Roosevelt Avenue, 70th Street and its northerly prolongation, a line 100 feet southerly of Roosevelt Avenue, a line midway between 64th Street and 63rd Street, a line perpendicular to the easterly street line of 63rd Street distant 100 feet southerly (as measured along the street line) from the point of intersection of the southerly street line of Roosevelt Avenue and the easterly street line of 63rd Street, 63rd Street, a line 100 feet southerly of Roosevelt Avenue, a line 150 westerly of 61st Street, Woodside Avenue, Roosevelt Avenue, and 57th Street;

- 41. establishing within a proposed R6A District a C1-4 District bounded by a line 145 feet northerly of 48th Avenue, 41st Street, a line perpendicular to the easterly street line of 41st Street distant 125 feet northerly (as measured along the street line) from the point of intersection of the easterly street line of 41st Street and the northwesterly street line of Greenpoint Avenue, a line midway between 41st Street and 42nd Street, a line perpendicular to the westerly street line of 42nd Street distant 105 feet northerly (as measured along the street line) from the point of intersection of the westerly street line of 42nd Street and the northwesterly street line of Greenpoint Avenue, 42nd Street, Greenpoint Avenue, 43rd Street, a line 100 feet northerly of 47th Avenue, a line 100 feet northwesterly of Greenpoint Avenue, a line midway between 44th Street and 45th Street, a line 100 feet southerly of Queens Boulevard, 45th Street, a line 100 feet northwesterly of Greenpoint Avenue, a line midway between 45th Street and 46th Street, a line 100 feet southerly of Queens Boulevard, Greenpoint Avenue, 48th Street, a line 150 feet southeasterly of Greenpoint Avenue, a line midway between 47th Street and 48th Street, a line perpendicular to the easterly street line 47th Street distant 190 feet southerly (as measured along the street line) from the point of intersection of the easterly street line of 47th Street and the southeasterly street line of Greenpoint Avenue, 47th Street, a line perpendicular to the easterly street line of 46th Street distant 75 feet southerly (as measured along the street line) from the point of intersection of the easterly street line of 46th Street and the southeasterly street line of Greenpoint Avenue, 46th Street, 47th Avenue, 45th Street, a line 100 feet southerly of 47th Avenue, 44th Street, a line 100 feet southeasterly from Greenpoint Avenue, 43rd Street, a line perpendicular to the westerly street line of 43rd Street distant 150 feet southerly (as measured along the street line) from the point of intersection of the westerly street line of 43rd Street and the southeasterly street line of Greenpoint Avenue, a line midway between 43rd Street and 42nd Street, a line perpendicular to the easterly street line of 42nd Street distant 75 feet southerly (as measured along the street line) from the point of intersection of the easterly street line of 42nd Street and the southeasterly street line of Greenpoint Avenue, 42nd Street, 48th Avenue, and a line midway between 41st Street and 40th Street;
- 42. establishing within a proposed R7A District a C1-4 District bounded by:

- a. a line 100 feet northerly of 43rd Avenue, 50th Street, a line 100 northwesterly of Roosevelt Avenue, a line midway between 50th Street and 49th Street, a line 75 feet southerly of 43rd Avenue, 49th Street, 43rd Avenue, and a line midway between 49th Street and 50th Street; and
- b. a line 65 feet northerly of 43rd Avenue, a line 100 feet westerly of 52nd Street, 43rd Avenue, and 51st Street; and
- 43. establishing within a proposed R7X District a C1-4 District bounded by a line 100 feet northerly of Queens Boulevard, 44th Street, a line 100 feet southerly of Queens Boulevard, and a line midway between 39th Place and 39th Street;

as shown in a diagram (for illustrative purposes only) dated February 28, 2011 and subject to the conditions of CEQR Declaration E-272.

(On May 11, 2011, Cal. No. 3, the Commission scheduled May 25, 2011 for a public hearing which has been duly advertised.)

Close the hearing.

No. 17

CD 2 N 110208 ZRQ

PUBLIC HEARING:

IN THE MATTER OF an application submitted by the Department of City Planning pursuant to Section 201 of the New York City Charter, for an amendment of the Zoning Resolution of the City of New York, concerning Appendix F (Inclusionary Housing Designated Areas), relating to the extension of the Inclusionary Housing Program to proposed R7X and C4-5X districts.

Matter in underline is new, to be added;

Matter in strikeout is to be deleted;

Matter with # # is defined in Section 12-10:

* * indicates where unchanged text appears in the Zoning Resolution

* * *

APPENDIX F

Inclusionary Housing Designated Areas

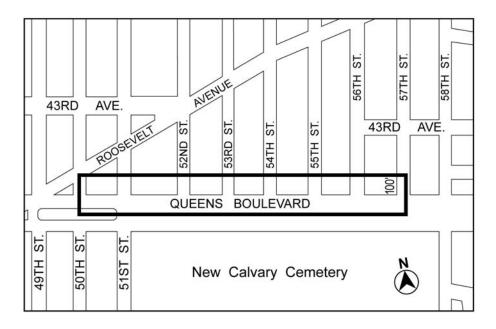
* * *

Queens

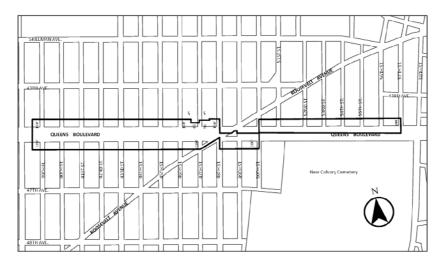
Queens Community District 2

In the R7X Districts within the areas shown on the following Maps 1 and 2:

Map 1 – (Existing map 1 to be deleted)



Map1 – (NEW Map 1, Showing the Extension of the Existing Inclusionary Housing District)



Portion of Community District 2, Queens

* * *

(On May 11, 2011, Cal. No. 4, the Commission scheduled May 25, 2011 for a public hearing which has been duly advertised.)

Close the hearing.

No. 18

CD 2 N 110209 ZRQ

PUBLIC HEARING:

IN THE MATTER OF an application submitted by the Department of City Planning pursuant to Section 201 of the New York City Charter, for an amendment of the Zoning Resolution of the City of New York, concerning Article 1, Chapter 4 (Sidewalk Cafe Regulations), relating to the types of sidewalk cafés permitted along portions of Skillman Avenue and Queens Boulevard located in Community District 2, Borough of Queens.

Matter in <u>underline</u> is new, to be added;

Matter in strikeout is old, to be deleted;

Matter within # # is defined in Section 12-10;

* * * indicates where unchanged text appears in the Zoning Resolution (1/10/80)

Article 1 – General Provisions

* * *

Chapter 4 Sidewalk Cafe Regulations

* * *

14-41

Locations Where Certain Sidewalk Cafes Are Not Permitted

No #enclosed# or #unenclosed sidewalk cafes# shall be permitted on any of the following #streets#, portions of #streets# and areas, except that #small sidewalk cafes# may be permitted pursuant to the provisions of Section 14-43 (Locations Where Only Small Sidewalk Cafes Are Permitted).

* * *

Oueens:

82nd Street - from 34th Avenue to 41st Avenue Austin Street - from Yellowstone Boulevard to Ascan Avenue Junction Boulevard - from Northern Boulevard to 41st Avenue Roosevelt Avenue - from Union Street to Prince Street. Skillman Avenue- from 43rd Street to 56th Street

14-42

Locations Where Enclosed Sidewalk Cafes Are Not Permitted

* * *

14-43

Locations Where Only Small Sidewalk Cafes Are Permitted

#Small sidewalk cafes# may be located wherever #sidewalk cafes# are permitted, pursuant to Section 14-011 (Sidewalk cafe locations). In addition, only #small sidewalk cafes# shall be allowed on the following #streets#, subject to the underlying zoning.

* * *

Queens:

Queens Boulevard-from a line 100 feet west of 39th Place to 48th Street

Skillman Avenue- from 45th Street to a line 100 feet east of 46th Street, south side only

Skillman Avenue- from 48th Street to 52nd Street

- * #Small sidewalk cafes# are not allowed on 14th Street
- ** #Small sidewalk cafes# are not allowed on 86th Street within the #Special Madison Avenue District#

* * *

(On May 11, 2011, Cal. No. 5, the Commission scheduled May 25, 2011 for a public hearing which has been duly advertised.)

Close the hearing.

No. 19

GOTHAM CENTER

CD 2 C 110225 PPQ

PUBLIC HEARING:

IN THE MATTER OF an application submitted by the Department of Citywide Administrative Services (DCAS), pursuant to Section 197-c of the New York City Charter, for a change to the amount of public parking required in connection with development pursuant to the disposition of one city-owned property located at 28-10 Queens Plaza South (Block 420) pursuant to zoning.

(On May 11, 2011, Cal. No. 6, the Commission scheduled May 25, 2011 for a public hearing which has been duly advertised.)

Close the hearing.

No. 20

FDNY WAREHOUSE

CD 2 C 110228 PCQ

PUBLIC HEARING:

IN THE MATTER OF an application submitted by the Fire Department and the Department of Citywide Administrative Services, pursuant to Section 197-c of the New York City Charter for the site selection and acquisition of property located at 34-24 Hunters Point Boulevard (Block 256, p/o lot 21) for use as a warehouse.

(On May 11, 2011, Cal. No. 7, the Commission scheduled May 25, 2011 for a public hearing which has been duly advertised.)

Close the hearing.

No. 21

FDNY TRANSMITTER

CD 2 C 110229 PCQ

PUBLIC HEARING:

IN THE MATTER OF an application submitted by the Fire Department and the Department of Citywide Administrative Services, pursuant to Section 197-c of the New York City Charter for the site selection and acquisition of property located at 32-02 Queens Boulevard (Block 249, p/o lot 1004) for use as a backup radio transmitter.

(On May 11, 2011, Cal. No. 8, the Commission scheduled May 25, 2011 for a public hearing which has been duly advertised.)

Close the hearing.

BOROUGH OF STATEN ISLAND

No. 22

DE HART AVENUE BRIDGE

CD 1 C 960011 MMR

PUBLIC HEARING:

IN THE MATTER OF an application, submitted by the Department of Transportation, pursuant to Sections 197-c and 199 of the New York City Charter, for an amendment to the City Map involving:

• The modification of grades in De Hart Avenue between Walloon Street and Richmond Terrace, in accordance with Map No. 4147 dated May 14, 1993 and signed by the Borough President.

(On May 11, 2011, Cal. No. 9, the Commission scheduled May 25, 2011 for a public hearing which has been duly advertised.)

Close the hearing.

No. 23

EATON PLACE BRIDGE

CD 1 C 960021 MMR

PUBLIC HEARING:

IN THE MATTER OF an application, submitted by the Department of Transportation, pursuant to Sections 197-c and 199 of the New York City Charter, for an amendment to the City Map involving:

• The modification of street lines and grades in John Street and Eaton Place between Innis Street and Richmond Terrace,

in accordance with Map No. 4148 dated January 21, 1998, revised February 11, 2009, and signed by the Borough President.

(On May 11, 2011, Cal. No. 10, the Commission scheduled May 25, 2011 for a public hearing which has been duly advertised.)

Close the hearing.

IV. CITY PLANNING COMMISSION 2011 SCHEDULE OF MEETINGS

	SUN	MON	TUE	WED	THU	FRI	SAT		SUN	MON	TUE	WED	THU	FRI	SAT
Н	2	REVIEW 3	4	CPC 5	6	7	8 NEW 1 VEAR'S 1 DAY		3011	Mort	102	WED.		1	2
≿	9	SESSION 10	11	MEETING 12	13	14	15		3	1000 A CO.	5	6	7	8	9
UARY	16	MARTIN LUTHER KING, JR. DAY	18	19	20	21	22	77	10	INDEPENDENCE DAY 11 REVIEW SESSION	12	CPC 13	14	15	16
AN	23	24 REVIEW SESSION	25	CPC 26 PUBLIC MEETING	27	28	29	F	17	SESSION 18		MEETING 20	21	22	23
Г	30	31		MEETING					31 24	25 REVIEW SESSION	26	CPC 27 PUBLIC MEETING	28	29	30
П			1	2	CHINESE NEW YEAR	4	5		,	1st DAY RAMADAN	2	3	4	5	6
JARY	6	7	8	9	10	11	12 LINCOLN'S BIRTHDAY	TS	7	8 REVIEW SESSION	9	CPC 10 PUBLIC MEETING	11	12	13
₹U/	13	14 REVIEW SESSION	15	CPC 16 PUBLIC MEETING	17	18	19	Jan	14		16	17	18	19	20
FEBRI	20	PRESIDENTS' DAY	22 WASHINGTON'S BIRTHDAY	23	24	25	26	₽	21	22 REVIEW SESSION	23	CPC 24 PUBLIC MEETING	25	26	27
	27	28 REVIEW SESSION							28	29	30	31			
			1	CPC 2 PUBLIC MEETING	3	4	5	~					1	2	3
프	6	7	8	ASH WEDNESDAY	10	11	12	MBE	4	LABOR DAY	REVIEW SESSION	CPC 7 PUBLIC MEETING	8	9	10
MARC	13	14 REVIEW SESSION	15	CPC 16 PUBLIC MEETING	17 ST. PATRICK'S DAY	18	19	111	11	12	13	14	15	16	17
Š	20	21	22	23	24	25	26	EPTI	18	19 REVIEW SESSION	20	CPC 21 PUBLIC MEETING	22	23	24
Ш	27	28 REVIEW SESSION	29	CPC 30 PUBLIC MEETING	31			S	25	26	10000	28	ROSH Hashanah	30	
						1	2		2	REVIEW SESSION	4	CPC 5 PUBLIC MEETING	6	7	8 1 YOMI KIPPUR
_	3	4	5	6	7	8	9	BER	9	COLUMBUS DAY OBSERVED		12	13	14	15
APRI	10	11 REVIEW SESSION	12	CPC 13 PUBLIC MEETING	14	15	16	<u> </u>	16	17 REVIEW SESSION	18	CPC 19 PUBLIC MEETING	20	21	22
٧	PALM SUNDAY		19 PASSOVER	20	21	GOOD FRIDAY	23	00	23	24	25	26 DIWALI	27	28	29
Ц	24 EASTER	REVIEW SESSION	26	CPC 27 PUBLIC MEETING	28	29	30		30	REVIEW SESSION					
Ш	1	2	3	4	5	6	7	ER			1	CPC 2 PUBLIC MEETING	3	4	5
>	8	REVIEW SESSION	10	CPC 11 PUBLIC MEETING	12	13	14	lω	6		ELECTION DAY	9		VETERANS' DAY	12
MA	15	16	17	18	19	20	21	OVEM	13	REVIEW SESSION	15	PUBLIC MEETING	17	18	19
	22	REVIEW SESSION	24	CPC 25 PUBLIC MEETING	26	27	28	NO NO	20	2000	22	23	24 THANKSGMING	25	26
Ц	29	MEMORIAL DAY OBSERVED	31						27	28 REVIEW SESSION	29	CPC 30 PUBLIC MEETING			
	-		7	1	2	3	4	2				-	1	2	3
Ę	5		CPC 7 PUBLIC MEETING	8	9	10		ECEMBER	4		6	- 00	8		10
5	12	13	14		16	17	18	JEN.	11	REVIEW SESSION	13	CPC 14 PUBLIC MEETING	15	16	17
٦	19	REVIEW SESSION		CPC 22 PUBLIC MEETING 29	30	24	25	DEC	18			21 HANUKKAH 28	22	23	31
Ш	26	27	28	29	30				CHRISTMAS	KWANZAA 26 BEGINS CHRISTMAS OBSERVED	27	28	29	30	31

Review Sessions are held in Spector Hall at 22 Reade Street starting at 1:00 P.M. **Public Meetings** are held in Spector Hall at 22 Reade Street starting at 10:00 A.M.