CITY PLANNING COMMISSION DISPOSITION SHEET

PUBLIC MEETING:
WEDNESDAY, OCTOBER 23, 2013
10:00 A.M. SPECTOR HALL
22 READE STREET, NEW YORK, NY 10007

Yvette V. Gruel, Calendar Officer 22 Reade Street, Room 2E New York, New York 10007-1216 (212) 720-3370

22 RE	ADE STREET, NE	W YORI	K, NY 10007							(212	720-	3370						
CAL NO.	ULURP NO.	CD NO.	PROJECT NAME								C.P.C. ACTION							
1	C 110102 ZSX	8	ST. PATRICK'S HOME							Scheduled to be Heard 11/6/13				/6/13				
2	C 140051 ZSX	8				"	"								"	"		
3	C 140044 PQX	4				ART	SBRID	GE							"	"		
4	C 140045 HAX	4				"	"								"	"		
5	C 140018 PPQ	7	D	ISPO	SITION	OF C	ITY-O\	WNED	PROP	ERTY	,				"	"		
6	C 140017 PPQ	7	D	ISPO	SITION	OF C	ITY-O\	WNED	PROP	ERTY	,				"	"		
7	C 140079 ZMQ	9, 10			ozo	NE PA	ARK RI	EZONI	NG						"	"		
8	N 140094 PXK	3		510	GATE	S AVE	NUE C	OFFICI	E SPA	CE				Favor	able R	eport	Adopt	ed
9	C 080322 ZMK	4	RHE	INGO	LD RE	ZONIN	G ANI) TEX	Т АМЕ	NDME	NT				"	"		
10	C 070250 MMK	4					"	1							"	"		
11	N 110179 ZRK	4				"	"								"	"		
12	N 130181 RCR	3			5851 A	ND 58	55 AM	BOY F	ROAD					Cert	ificatio	on Ap _l	proved	i
13	N 130386 RCR	3		92 NEWTON STREET " "														
14	C 140001 ZMM	4		FULTON HOUSES Hearing Closed														
15	C 130040 MMK	2		LONG ISLAND UNIVERSITY " "														
16	C 140063 ZSK	13	SEAS	SEASIDE PARK AND COMMUNITY ARTS CENTER " "														
17	17 N 140064 ZRK 13 " " " "																	
COMMIS	SSION ATTENDANCE		Present (P) Absent (A))	COMN In Fav	MISSIC or - Y	OV VO	TING F pose -	RECOF N AI	RD: ostain	- AB	Recu	ıse - F	₹				
		С	alendar Numb	ers:	8	9	10	11	12	13								
Amanda	M. Burden, FAICP, C			Р	Y	Υ	Υ	Υ	Υ	Υ								
Kenneth	J. Knuckles, Esq., V	ice Chair	rman	Р	Υ	Υ	Υ	Υ	Υ	Υ								
Angela I	M. Battaglia			Р	Υ	R	R	R	Υ	Υ								
Rayann				Р	Υ	Υ	Υ	Υ	Υ	Υ								
	Cantor, P.E.			Р	Υ	Υ	Υ	Υ	Υ	Υ								
Alfred C. Cerullo, III					Υ	Υ	Υ	Υ	Υ	Y								
Betty Y. Chen					Υ	Υ	Υ	Υ	Υ	Υ								<u> </u>
	R. De La Uz			Р	Υ	Υ	Υ	Υ	Υ	Υ					<u> </u>			↓
	Del Toro			Α											_			<u> </u>
-	I. Douek W. Eaddy			Р	Υ	Υ	Υ	Υ	Υ	Υ					-		—	
	w. Eaddy iyes Levin			Р	Υ	Υ	Y	Υ	Y	Y					-			
	Marin, Commissione	ers		Р	Υ	Υ	Υ	Υ	Υ	Υ					-		-	┼
Jilando	maini, commissione			Р	Υ	Υ	Υ	Υ	Υ	Υ								

MEETING ADJOURNED AT: 3:55 P.M.

PUBLIC MEETING:
WEDNESDAY, OCTOBER 23, 2013
10:00 A.M. SPECTOR HALL
22 PEADE STREET, NEW YORK, NY 10007

Yvette V. Gruel, Calendar Officer 22 Reade Street, Room 2E New York, New York 10007-1216 (212) 720-3370

22 RE	ADE STREET, NE	W YOR	K, NY 10007	,						(212	2) 720-	3370						
CAL NO.	ULURP NO.	CD NO.	PROJECT NAME C.P.C. ACTION															
18	C 140065 ZMK	13	SEAS	SEASIDE PARK AND COMMUNITY ARTS CENTER Hearing Closed														
19	C 140066 PPK	13				"									"	"		
20	C 140067 PQK	13				"	,								ıı	ıı		
COMMIS	SSION ATTENDANCE	≣:	Present (P Absent (A		COM In Fa	MISSIC vor - Y	ON VO	TING I pose -	RECOI N A	RD: bstain	- AB	Recu	ıse - R					
		•) - No															
Amanda	M. Burden, FAICP,		alendar Numb	oers:														
	n J. Knuckles, Esq., \		rman															
Angela I	M. Battaglia																	
Rayann	Besser																	
	Cantor, P.E.																	
	. Cerullo, III																	
Betty Y.																		
Michelle R. De La Uz						1												
	. Del Toro					1												
	I. Douek W. Eaddy			_		1												
	ayes Levin					1												
	Marin, Commission	ers				1												
Thanks mainly commissioners						1	1	1	1	1	1	1	1	Ī	1	1	1	1

MEETING ADJOURNED AT:

COMPREHENSIVE CITY PLANNING CALENDAR

of

The City of New York

CITY PLANNING COMMISSION

WEDNESDAY, OCTOBER 23, 2013

MEETING AT 10:00 A.M. AT SPECTOR HALL
22 READE STREET
NEW YORK, NEW YORK



Michael R. Bloomberg, Mayor
City of New York

[No. 19]

Prepared by Yvette V. Gruel, Calendar Officer

To view the Planning Commission Calendar and/or the Zoning Resolution on the Internet, visit the Department of City Planning (DCP) home page at:

nyc.gov/planning

A

CITY PLANNING COMMISSION

GENERAL RULES OF PROCEDURE AS PERTAINING TO PUBLIC MEETINGS

- 1. A quorum shall consist of seven members.
- 2. Final action by the Commission shall be by the affirmative vote of not less than seven members.
- 3. Except by unanimous consent, matters upon which public hearing are required by law shall lie over until the next meeting following the public hearing.
- 4. Matters not on the calendar may be considered by unanimous consent.

NOTE - Matters scheduled for public hearing by the City Planning Commission usually appear in three calendars: in Section I, (Scheduling Dates for Future Public Hearings), in Section II, (Reports), and in Section III, (Public Hearings). Matters scheduled for public hearing by Community Boards appear in a separate calendar available in the Calendar Information Office.

NOTICE--CALENDARS: City Planning Commission calendars and disposition sheets are now available on the Department of City Planning's web site (www.nyc.gov/planning).

If you wish to be notified of the web site availability of calendars and disposition sheets, please send your name, organization and E-mail address to the address listed below.

City Planning Commission

Calendar Information Office 22 Reade Street - Room 2E New York, New York 10007-1216

For Additional Calendar Information: call (212) 720-3370.

В

CITY PLANNING COMMISSION

22 Reade Street, New York, N.Y. 10007-1216

AMANDA M. BURDEN, FAICP, Chair

KENNETH J. KNUCKLES, Esq., Vice Chairman

ANGELA M. BATTAGLIA

RAYANN BESSER

IRWIN G. CANTOR, P.E.

ALFRED C. CERULLO, III

BETTY Y. CHEN

MICHELLE R. DE LA UZ

MARIA M. DEL TORO

JOSEPH I. DOUEK

RICHARD W. EADDY

ANNA HAYES LEVIN

ORLANDO MARIN, Commissioners

YVETTE V. GRUEL, Calendar Officer

The regular public meetings of the Commission shall be held twice monthly on Wednesday at 10:00 a.m. in Spector Hall, 22 Reade Street, Manhattan, unless otherwise ordered.

TABLE OF CONTENTS

WEDNESDAY, OCTOBER 23, 2013

Roll Call; Approval of Minutes	1
I. Matters to Be Scheduled for Public Hearing on November 6, 2013	1
II. Reports	27
III. Public Hearings	34
IV. Schedule of Meetings: January 1, 2013 – December 31, 2013	46
V. Schedule of Meetings: January 1, 2014 – December 31, 2014	47

Community Board Public Hearing Notices are available in the Calendar Information Office, Room 2E, 22 Reade Street, New York, N.Y. 10007

The next regular public meeting of the City Planning Commission is scheduled for November 6, 2013 at 10:00 a.m.

GENERAL INFORMATION

HOW TO PARTICIPATE:

Signing up to speak: Anyone wishing to speak on any of the items listed under "Public Hearing" in this Calendar, is requested to fill out a speaker's slip supplied at the staff desk outside the hearing chambers on the day of the hearing. Speakers on each item will be called in the order these slips are submitted, with the exception that public officials will be allowed to speak first. If a large number of people wish to speak on a particular item, statements will be taken alternating every 30 minutes between those speaking in support of the proposal and those speaking in opposition.

Length of Testimony: In order to give others an opportunity to speak, all speakers are asked to limit their remarks to three minutes.

Written Comments: If you intend to submit a written statement and/or other documents please submit 20 sets of each.

Anyone wishing to present facts or to inform the Commission of their view on an item in this calendar, but who cannot or does not wish to speak at the public hearing, may fill out the form below and return it to the desk outside the hearing chambers or mail their written comments to:

CITY PLANNING COMMISSION Calendar Information Office - Room 2E 22 Reade Street, New York, N.Y. 10007

(Extra copies of this form may be obtained in the Calendar Information Office at the above address.)

Subject _				
			No	
Borough _		ULURP No.:	CD No.:	
Position:	Opposed _			
	In Favor			
Comments:				
Organizatio	on (if any)			
A ddragg		Title		

OCTOBER 23, 2013

APPROVAL OF MINUTES OF the Regular Meeting of October 9, 2013

I. PUBLIC HEARINGS OF THE FOLLOWING MATTERS TO BE SCHEDULED FOR WEDNESDAY, NOVEMBER 6, 2013 STARTING AT 10:00 A. M. AT SPECTOR 22 READE STRET NEW YORK, NEW YORK

BOROUGH OF THE BRONX

Nos. 1 & 2

ST. PATRICK'S HOME

No. 1

CD 8 C 110102 ZSX

IN THE MATTER OF an application submitted by St. Patrick's Home for the Aged and Infirm pursuant to Sections 197-c and 201 of the New York City Charter for the grant of a special permit pursuant to Section 74-90 of the Zoning Resolution to allow a 4-story enlargement of an existing 8-story nursing home on property located at 66 Van Cortlandt Park South (Block 3252, Lot 76) in an R7-1 District.

Plans for this proposal are on file with the City Planning Commission and may be seen in Room 3N, 22 Reade Street, New York, NY 10007.

Resolution for adoption scheduling November 6, 2013 for a public hearing.

No. 2

CD 8 C 140051 ZSX

IN THE MATTER OF an application submitted by St. Patrick's Home for the Aged and Infirm pursuant to Sections 197-c and 201 of the New York City Charter for the grant of a special permit pursuant to Section 74-90 of the Zoning Resolution to legalize a 260-bed nursing home

within an existing 8-story building on property located at 66 Van Cortlandt Park South (Block 3252, Lot 76) in an R7-1 District.

Plans for this proposal are on file with the City Planning Commission and may be seen in Room 3N, 22 Reade Street, New York, NY 10007.

Resolution for adoption scheduling November 6, 2013 for a public hearing.

Nos. 3 & 4

ARTSBRIDGE

No. 3

CD 4 C 140044 PQX

IN THE MATTER OF an application submitted by the Department of Housing Preservation and Development, pursuant to Section 197-c of the New York City Charter, for the acquisition of property located at 1448 Plimpton Avenue (Block 2874, Lot 27).

Resolution for adoption scheduling November 6, 2013 for a public hearing.

No. 4

CD 4 C 140045 HAX

IN THE MATTER OF an application submitted by the Department of Housing Preservation and Development (HPD):

- 1) pursuant to Article 16 of the General Municipal Law of New York State for:
 - a) the designation of property located at 1446-1458 Plimpton Avenue (Block 2874, Lots 3, 6, 8 and part of 10) as an Urban Development Action Area; and
 - b) an Urban Development Action Area Project for such area; and
- 2) pursuant to Section 197-c of the New York City Charter for the disposition of Block 2874, Lots 3, 6, 8, 27 and part of 10, to a developer to be selected by HPD;

to facilitate the construction of a seven-story senior residence with approximately 61 dwelling units and community facility space.

Resolution for adoption scheduling November 6, 2013 for a public hearing.

BOROUGH OF QUEENS

No. 5

DISPOSITION OF CITY-OWNED PROPERTY

CD 7 C140018 PPQ

IN THE MATTER OF an application submitted by the Department of Citywide Administrative Services (DCAS), pursuant to Section 197-c of New York City Charter, for the disposition of four (4) city-owned properties located at Block 5281, Lot 113, Block 4971, Lot 32, Block 3935, Lot 101 and Block 4699, Lot 32, pursuant to zoning.

Resolution for adoption scheduling November 6, 2013 for a public hearing.

No. 6

DISPOSITION OF CITY-OWNED PROPERTY

CD 7 C140017 PPQ

IN THE MATTER OF an application submitted by the Department of Citywide Administrative Services (DCAS), pursuant to Section 197-c of New York City Charter, for the disposition of one city-owned property located at 135-15 40th Road (Block 5036, Lot 50), pursuant to zoning.

Resolution for adoption scheduling November 6, 2013 for a public hearing.

No. 7

OZONE PARK REZONING

CD 9 & 10 C 140079 ZMQ

IN THE MATTER OF an application submitted by the City of New York Department of City Planning pursuant to Sections 197-c and 201 of the New York City Charter for the amendment of the Zoning Map, Section Nos. 18a, 18b, 18c and 18d:

A. CD 9

- 1. eliminating from within an existing R4A District a C1-2 District bounded by a line 150 feet northwesterly of Liberty Avenue, 135th Street, a line 100 feet northwesterly of Liberty Avenue, and 133rd Street;
- 2. eliminating from within an existing R5 District a C1-2 District bounded by:
 - a. a line 150 feet southeasterly of Atlantic Avenue, a line midway between 83rd Street and 84th Street, a line 280 feet southeasterly of Atlantic Avenue, 84th Street, a line 100 feet northwesterly of 95th Avenue, and 83rd Street:
 - b. a line 100 feet northwesterly of 101st Avenue, 99th Street, a line 100 feet southeasterly of 101st Avenue, and 93rd Street; and
 - c. a line 150 feet northwesterly of Liberty Avenue, Van Wyck Expressway, Liberty Avenue, 133rd Street, a line 100 feet northwesterly of Liberty Avenue, and 135th Street;
- 3. eliminating from within an existing R3-1 District a C2-2 District bounded by:
 - a. 91st Avenue, a line 100 feet northeasterly of Rockaway Boulevard, 77th Street, and Rockaway Boulevard; and
 - b. a line 150 feet northeasterly of Rockaway Boulevard, a line 150 feet northerly of Atlantic Avenue, 81st Street, Atlantic Avenue, Rockaway Boulevard, and 79th Street;
- 4. eliminating from within an existing R4-1 District a C2-2 District bounded by:
 - a. a line 100 feet southeasterly of 101st Avenue, 103rd Street, a line 150 southeasterly of 101st Avenue, and a line midway between 102nd Street and 101st Street;

- b. a line 150 feet northwesterly of 101^{st} Avenue, a line midway between 105^{th} Street and 106^{th} Street, a line 100 feet northwesterly of 101^{st} Avenue, and 102^{nd} Street; and
- c. a line 100 feet southeasterly of 101st Avenue, a line midway between 112th Street and 113th Street, a line 150 feet southeasterly of 101st Avenue, and 105th Street;
- 5. eliminating from within an existing R4A District a C2-2 District bounded by:
 - a. a line 150 feet northwesterly of 101st Avenue, 127th Street, a line 100 feet northwesterly of 101st Avenue, and a line midway between 10th Street and 106th Street;
 - b. a line 150 feet northwesterly of 101st Avenue, 132nd Street, a line 100 feet northwesterly of 101st Avenue, and 130th Street;
 - c. a line 100 feet southeasterly of 101^{st} Avenue, 132^{nd} Street, a line 150 feet southeasterly of 101^{st} Avenue, and 130^{th} Street; and
 - d. a line 100 feet southeasterly of 101st Avenue, 127th Street, a line 150 southeasterly of 101st Avenue, and a line midway between 113th Street and 112th Street;
- 6. eliminating from within an existing R5 District a C2-2 District bounded by:
 - a. Rockaway Boulevard, Atlantic Avenue, a line 150 feet southerly of Rockaway Boulevard, 75th Street, a line 100 feet northerly of 93rd Avenue, Eldert Lane, a line 150 feet northerly of 91st Avenue, and a line 100 feet easterly of Eldert Lane;
 - b. a line 150 feet northwesterly of 101st Avenue, 86th Street, Rockaway Boulevard, 87th Street, a line 150 feet northeasterly of Rockaway Boulevard, 88th Street, a line 150 feet northwesterly of 101st Avenue, 89th Street, Rockaway Boulevard, 88th Street, a line midway between 101st Avenue and 102nd Avenue, 81st Street, a line 150 feet southeasterly of 101st Avenue, 77th Street, Liberty Avenue, and Drew Street;
 - c. a line 150 feet northwesterly of 101^{st} Avenue, 102^{nd} Street, a line 100 feet northwesterly of 101^{st} Avenue, 127^{th} Street, a line 100 feet southeasterly of 101^{st} Avenue, 105^{th} Street, 101^{st} Avenue, 103^{rd} Street, a line 100 feet southeasterly of 101^{st} Avenue, a line midway between 102^{nd} Street and

- 101st Street, a line 150 feet southeasterly of 101st Avenue, 101st Street, 101st Avenue, and 100th Street; and
- d. a line 100 feet northwesterly of 101st Avenue, 132nd Street, a line 100 feet southeasterly of 101st Avenue, and 130th Street;
- 7. changing from an R5 District to an R4-1 District property bounded by:
 - a. 95th Avenue, 78th Street, a line 100 feet southeasterly of 97th Avenue, a line midway between 77th Street and 78th Street, a line 100 feet northwesterly of 101st Avenue, a line midway between 76th Street and 77th Street, a line 100 feet southeasterly of 97th Avenue, and 76th Street;
 - b. a line 100 feet southeasterly of 95th Avenue, a line 100 feet southwesterly of Rockaway Boulevard, Digby Place, 97th Avenue, 84th Street, a line 100 feet southwesterly of 97th Avenue, a line 100 feet southwesterly of Rockaway Boulevard, 85th Street, a line 300 feet northwesterly of 101st Avenue, 86th Street, a line 100 feet northwesterly of 101st Avenue, a line midway between 81st Street and 82nd Street, a line 100 feet southeasterly of 97th Avenue, 81st Street, 97th Avenue, and a line midway between 80th Street and 81st Street;
 - c. Atlantic Avenue, 86th Street, 95th Avenue, 85th Street, a line 100 feet northeasterly of Rockaway Boulevard, 95th Avenue, 83rd Street, a line 175 feet southeasterly of Atlantic Avenue, and 82nd Street;
 - d. a line 200 feet southeasterly of 95th Avenue, 89th Street, a line 100 feet southeasterly of 95th Avenue, a line midway between 89th Street and 90th Street, a line 50 feet southeasterly of 95th Avenue, 90th Street, 95th Avenue, a line midway between 91st Street and 92nd Street, a line 75 feet northwesterly of 97th Avenue, 91st Street, a line 100 feet southeasterly of 97th Avenue, 92nd Street, a line 100 feet southeasterly of 95th Avenue, a line midway between 93rd Street and 94th Street, 95th Avenue, 96th Street, Atlantic Avenue, a line 115 feet northeasterly of 96th Street, a line 190 feet northwesterly of 95th Avenue, 97th Street, a line 260 feet northwesterly of 95th Avenue, a line 100 feet northeasterly of 97th Street, 95th Avenue, 98th Street, a line 100 feet northwesterly of 101st Avenue, 88th Street, a line 450 feet southeasterly of 97th Avenue, a line midway between 87th Street and 88th Street, a line 350 feet southeasterly of 97th Avenue, 87th Street, a line 50 feet northeasterly of Rockaway Boulevard, a line midway between 86th Street and 87th Street, a line 150 feet southeasterly of 97th Avenue, and 86th Street;

- e. a line 100 feet southeasterly of 101st Avenue, 88th Street, 102nd Avenue, 89th Street, 102nd Road, 90th Street, a line 100 feet southwesterly of Rockaway Boulevard, 103rd Avenue, and a line 200 feet southwesterly of 86th Street:
- f. a line 100 feet southeasterly of 101st Avenue, a line midway between 97th Street and 98th Street, 103rd Avenue, 92nd Street, a line 100 feet northeasterly of Rockaway Boulevard, and 90th Street;
- g. a line 100 feet northwesterly 103rd Avenue, 114th Street, a line 90 feet northwesterly of 103rd Avenue, 127th Street, 103rd Avenue, and a line midway between 101st Street and 102nd Street; and
- h. a line 100 feet southeasterly of 101st Avenue, a line midway between 102nd Street and 101st Street, a line 150 feet southeasterly of 101st Avenue, and 101st Street;
- 8. changing from a C8-1 District to an R4-1 District property bounded by 82nd Street, a line 100 feet northeasterly of Rockaway Boulevard, and a line 175 feet southeasterly of Atlantic Avenue;
- 9. changing from an R5 District to an R4B District property bounded by:
 - a. Rockaway Boulevard, 75th Street, a line 100 feet southwesterly of Rockaway Boulevard, a line midway between 75th Street and 76th Street, a line perpendicular to the westerly street line of 76th Street distant 115 feet southerly (as measured along the street line) from the point of intersection of the southwesterly street line of Rockaway Boulevard and the westerly street line of 76th Street, 76th Street, a line 100 feet southwesterly of Rockaway Boulevard, 78th Street, Atlantic Avenue, 78th Street, a line 100 feet southwesterly of Rockaway Boulevard, a line midway between 80th Street and 81st Street, a line 50 feet northwesterly of 95th Avenue, 81st Street, 95th Avenue, 76th Street, a line 100 feet northwesterly of 97th Avenue, 75th Street, a line 120 feet northwesterly of 101st Avenue, Drew Street, 95th Avenue, and Eldert Lane; and
 - b. a line 100 feet southeasterly of 97th Avenue, a line midway between 78th Street and 80th Street, a line 300 feet northwesterly of 101st Avenue, a line midway between 80th Street and 81st Street, a line 100 feet southeasterly of 97th Avenue, a line midway between 81st Street and 82nd Street, a line 100 feet northwesterly of 101st Avenue, and a line midway between 77th Street and 78th Street;

- 10. changing from an R5 District to an R5B District property bounded by:
 - a. a line 100 feet northwesterly of 97th Avenue, 76th Street, a line 100 feet southeasterly of 97th Avenue, a line midway between 76th Street and 77th Street, a line 100 feet northwesterly of 101st Avenue, and 75th Street;
 - b. 95th Avenue, 82nd Street, a line 100 feet southeasterly of 95th Avenue, a line midway between 80th Street and 81st Street, 97th Avenue, 81st Street, a line 100 feet southeasterly of 97th Avenue, a line midway between 80th Street and 81st Street, a line 300 feet northwesterly of 101st Avenue, a line midway between 78th Street and 80th Street, a line 100 feet southeasterly of 97th Avenue, and 78th Street; and
 - c. a line 100 feet southeasterly of 101st Avenue, 81st Street, Liberty Avenue, and 77th Street;
- 11. changing from an R3-1 District to an R6B District property bounded by 79th Street, a line perpendicular to the westerly street line of 80th Street distant 70 feet northerly (as measured along the street line) from the point of intersection of the northwesterly street line of Atlantic Avenue and the westerly street line of 80th Street, 80th Street, a line perpendicular to the easterly street line of 80th Street distant 80 feet northerly (as measured along the street line) from the point of intersection of the northwesterly street line of Atlantic Avenue and the easterly street line of 80th Street, a line midway between 80th Street and 81st Street, Atlantic Avenue, and Rockaway Boulevard;
- 12. changing from an R5 District to an R6B District property bounded by:
 - a. Rockaway Boulevard, Atlantic Avenue, 78th Street, a line 100 feet southwesterly of Rockaway Boulevard, 76th Street, a line perpendicular to the westerly street line of 76th Street distant 115 feet southerly (as measured along the street line) from the point of intersection of the westerly street line of 76th Street and the southwesterly street line of Rockaway Boulevard, a line midway between 75th Street and 76th Street, a line 100 feet southwesterly of Rockaway Boulevard, and 75th Street;
 - b. a line 100 feet southerly of Rockaway Boulevard, 81st Street, a line 50 feet northwesterly of 95th Avenue, and a line midway between 80th Street and 81st Street;
 - c. a line 175 feet southeasterly of Atlantic Avenue, 83rd Street, a line 100 feet northwesterly of 95th Avenue, and a line 100 feet northeasterly of Rockaway Boulevard;

- d. 95th Avenue, a line 100 feet northeasterly of Rockaway Boulevard, 85th Street, 97th Avenue, 86th Street, a line 150 feet southeasterly of 97th Avenue, a line midway between 86th Street and 87th Street, a line 50 feet northeasterly of Rockaway Boulevard, 87th Street, a line 350 feet southeasterly of 97th Avenue, a line midway between 87th Street and 88th Street, a line 450 feet southeasterly of 97th Avenue, 88th Street, a line 100 feet northwesterly of 101st Avenue, 132nd Street, a line 100 feet southeasterly of 101st Avenue, 101st Street, 101st Avenue, 100th Street, a line 100 feet southeasterly of 101st Avenue, 90th Street, a line 100 feet northeasterly of Rockaway Boulevard, 92nd Street, 103rd Avenue, a line 100 feet southwesterly of Rockaway Boulevard, 90th Street, 102nd Road, 89th Street, 102nd Avenue, 88th Street, a line 100 feet southeasterly of 101st Avenue, 77th Street, Liberty Avenue, Drew Street, a line 120 feet northwesterly of 101st Avenue, 75th Street, a line 100 feet northwesterly of 101st Avenue, 86th Street, a line 300 feet northwesterly of 101st Avenue, 85th Street, a line 100 feet southwesterly of Rockaway Boulevard, a line 100 feet southeasterly of 97th Avenue, 84th Street, Rockaway Boulevard, and the southeasterly centerline prolongation of 83rd Street;
- e. a line 100 feet northwesterly of Liberty Avenue, the Van Wyck Expressway, Liberty Avenue, and 133rd Street; and
- f. Digby Place, a line 100 feet southwesterly of Rockaway Boulevard, and 97th Avenue:
- 13. changing from a C8-1 District to an R6B District property bounded by Atlantic Avenue, 82nd Street, a line 175 feet southeasterly of Atlantic Avenue, a line 100 feet northeasterly of Rockaway Boulevard, a line 100 feet northwesterly of 95th Avenue, 83rd Street, Rockaway Boulevard, 84th Street, 97th Avenue, a line 100 feet southwesterly of Rockaway Boulevard, 82nd Street, 95th Avenue, 81st Street, a line 100 feet southwesterly of Rockaway Boulevard, a line 100 feet southeasterly of Atlantic Avenue, and 78th Street;
- 14. changing from an M1-2 District to an R6B District property bounded by 101st Avenue, 101st Street, a line 100 feet southeasterly of 101st Avenue, and 100th Street;
- 15. establishing within an existing R5 District a C1-3 District bounded by 95th Avenue, a line midway between 93rd Street and 94th Street, a line 100 feet southeasterly of 95th Avenue, and a line midway between 91st Street and 92nd Street:

- 16. establishing within an existing R3-1 District a C2-3 District bounded by 91st Avenue, a line 100 feet northeasterly of Rockaway Boulevard, 77th Street, and Rockaway Boulevard;
- 17. establishing within an existing R4A District a C2-3 District bounded by a line 100 feet southeasterly of 101st Avenue, Lefferts Boulevard, a line 150 feet southeasterly of 101st Avenue, and a line midway between Lefferts Boulevard and 118th Street;
- 18. establishing within an existing R5 District a C2-3 District bounded by Atlantic Avenue, 88th Street, a line 100 feet southeasterly of Atlantic Avenue, and 86th Street;
- 19. establishing within a proposed R6B District a C2-3 District bounded by:
 - a. Rockaway Boulevard, 79th Street, a line perpendicular to the westerly street line of 80th Street distant 70 feet northerly (as measured along the street line) from the point of intersection of the northwesterly street line of Atlantic Avenue and the westerly street line of 80th Street, 80th Street, a line perpendicular to the easterly street line of 80th Street distant 80 feet northerly (as measured along the street line) from the point of intersection of the northwesterly street line of Atlantic Avenue and the easterly street line of 80th Street, a line midway between 80th Street and 81st Street, Atlantic Avenue, 82nd Street, a line 175 feet southeasterly of Atlantic Avenue, 83rd Street, 95th Avenue, a line 100 feet northeasterly of Rockaway Boulevard, 85th Street, 97th Avenue, 86th Street, a line 150 feet southeasterly of 97th Avenue, a line midway between 86th Street and 87th Street, a line 50 feet northeasterly of Rockaway Boulevard, 87th Street, a line 350 feet southeasterly of 97th Avenue, a line 75 feet northeasterly of Rockaway Boulevard, a line midway between 87th Street and 88th Street, a line 450 feet southeasterly of 97th Avenue, a line 75 feet northeasterly of Rockaway Boulevard, 88th Street, a line 100 feet northwesterly of 101st Avenue, 90th Street, 101st Avenue, 91st Street, a line 100 feet northwesterly of 101st Avenue, 93rd Street, 101st Avenue, 94th Street, a line 100 feet northwesterly of 101st Avenue, 99th Street, a line 100 feet southeasterly of 101st Avenue, 90th Street, a line 100 feet northeasterly of Rockaway Boulevard, 91st Street, Rockaway Boulevard, 103rd Avenue, a line 100 feet southwesterly of Rockaway Boulevard, 90th Street, 102nd Road, 89th Street, Rockaway Boulevard, 88th Street, a line 100 feet southeasterly of 101st Avenue, 77th Street, Liberty Avenue, Drew Street, a line 120 feet northwesterly of 101st Avenue, 75th Street, a line 100 feet northwesterly of 101st Avenue, 86th Street, a line 300 feet northwesterly of 101st Avenue, 85th Street, a line 100 feet southerly of Rockaway Boulevard, a line 100 feet southeasterly of 97th Avenue, 84th Street, 97th Avenue, Digby Place, a

line 100 feet southwesterly of Rockaway Boulevard, 82nd Street, 95th Avenue, 81st Street, a line 50 feet northwesterly of 95th Avenue, a line midway between 80th Street and 81st Street, a line 100 feet southwesterly of Rockaway Boulevard, a line 100 feet southeasterly of Atlantic Avenue, 78th Street, Atlantic Avenue, 78th Street, a line 100 feet southwesterly of Rockaway Boulevard, 76th Street, a line perpendicular to the westerly street line of 76th Street distant 115 feet southerly (as measured along the street line) from the point of intersection of the westerly street line of 76th Street and the southwesterly street line of Rockaway Boulevard, a line midway between 75th Street and 76th Street, a line 100 feet southwesterly of Rockaway Boulevard, and 75th Street;

- b. a line 100 feet northwesterly of 101^{st} Avenue, 132^{nd} Street, a line 100 feet southeasterly of 101^{st} Avenue, 105^{th} Street, 101^{st} Avenue, 103^{rd} Street, a line 100 feet southeasterly of 101^{st} Avenue, and 100^{th} Street; and
- c. a line 100 feet northwesterly of Liberty Avenue, Van Wyck Expressway, Liberty Avenue, and 133rd Street;

B. CD 10

- 1. eliminating from within an existing R3-2 District a C1-2 District bounded by:
 - a. a line 150 feet northwesterly of Liberty Avenue, 127th Street, Liberty Avenue, a line 150 feet southeasterly of Liberty Avenue, 123rd Street, Liberty Avenue, and 123rd Street; and
 - b. Liberty Avenue, Van Wyck Expressway, a line 150 feet southeasterly of Liberty Avenue, and 134th Street;
- 2. eliminating from within an existing R4 District a C1-2 District bounded by:
 - a. a line 150 feet northerly of Rockaway Boulevard, a line 150 feet northerly of Liberty Avenue, 98th Street, a line 150 feet southerly of Rockaway Boulevard, a line 150 feet southerly of Liberty Avenue, Cross Bay Boulevard, 107th Avenue, a line midway between 93rd Street and Cross Bay Boulevard, a line 150 feet southerly of Liberty Avenue, 93rd Street, Liberty Avenue, and Woodhaven Boulevard;
 - b. a line 150 feet northwesterly of Liberty Avenue, 118th Street, a line 150 feet southeasterly of Liberty Avenue, and 111th Street;

- c. a line 150 feet northwesterly of 111th Avenue, a line 100 feet northeasterly of Lefferts Boulevard, a line 150 feet southeasterly of 111th Avenue, 118th Street, 111th Avenue, and Lefferts Boulevard;
- d. 109th Avenue, 107th Street, a line 150 feet northerly of Rockaway Boulevard, 108th Street, a line 150 feet southerly of Rockaway Boulevard, Centreville Street, Rockaway Boulevard, and the southeasterly centerline prolongation of 106th Street;
- e. 134th Avenue, the northerly centerline prolongation of 94th Street, Linden Boulevard, 95th Street, a line 150 feet southerly of Linden Boulevard, and Cross Bay Boulevard; and
- f. Pitkin Avenue, 86th Street, a line 150 feet southerly of Pitkin Avenue, and 84th Street:
- 3. eliminating from within an existing R5 District a C1-2 District bounded by:
 - a. a line 265 feet northerly of Liberty Avenue, 98th Street, a line 150 feet northwesterly of Liberty Avenue, and a line midway between 98th Street and 97th Street; and
 - b. a line perpendicular to the southwesterly street line of 94th Street distant 225 feet southeasterly (as measured along the street line) from the point of intersection of the southeasterly street line of 103rd Avenue and the southwesterly street line 94th Street, 94th Street, and Rockaway Boulevard;
- 4. eliminating from within an existing R3-2 District a C2-2 District bounded by:
 - a. a line 100 feet northwesterly of Liberty Avenue, 131st Street, 103rd Avenue, 133rd Street, Liberty Avenue, 134th Street, a line 150 feet southeasterly of Liberty Avenue, 127th Street, Liberty Avenue, and 127th Street; and
 - b. Linden Boulevard, 114th Street, Rockaway Boulevard, 118th Street, 115th Avenue, a line midway between Lefferts Boulevard and 120th Street, a line 150 feet northerly of Rockaway Boulevard, 120th Street, a line 150 feet southerly of Rockaway Boulevard, and a line 275 feet westerly of 114th Street:
- 5. eliminating from within an existing R4 District a C2-2 District bounded by:
 - a. Liberty Avenue, 77th Street, a line 100 feet southerly of Liberty Avenue, and 75th Street;

- b. Liberty Avenue, 93rd Street, a line 150 feet southerly of Liberty Avenue, and 87th Street;
- c. a line 100 feet northwesterly of Liberty Avenue, 111th Street, a line 150 feet southeasterly of Liberty Avenue, a line midway between 102nd Street and 101st Street, Liberty Avenue, and 103rd Street;
- d. a line 150 feet northerly of Rockaway Boulevard, 110th Street, Rockaway Boulevard, and 109th Street; and
- e. a line 150 feet northerly of Rockaway Boulevard, 113th Street, Linden Boulevard, Rockaway Boulevard, and 111th Street;
- 6. eliminating from within an existing R5 District a C2-2 District bounded by:
 - a. 103^{rd} Avenue, 93^{rd} Street, Rockaway Boulevard, 94^{th} Street, a line 150 feet northerly of Rockaway Boulevard, Woodhaven Boulevard, Rockaway Boulevard, 94^{th} Street, Liberty Avenue, 93^{rd} Street, a line 150 feet northerly of Liberty Avenue, and 92^{rd} Street; and
 - b. a line 150 feet northwesterly of Liberty Avenue, 111th Street, a line 100 feet northwesterly of Liberty Avenue, 103rd Street, Liberty Avenue, and 102nd Street;
- 7. changing from an R3-2 District to an R3A District property bounded by:
 - a. a line 100 feet southeasterly of Liberty Avenue, 133rd Street, a line 130 feet southeasterly of Liberty Avenue, 134th Street, a line 120 feet southeasterly of Liberty Avenue, 135th Street, a line 100 feet southeasterly of Liberty Avenue, the centerline of the northeasterly service road of Van Wyck Expressway, 105th Avenue and its northeasterly centerline prolongation, 133rd Street, 107th Avenue, and 123rd Street; and
 - b. a line 100 feet southerly of Rockaway Boulevard, a line midway between 118th Street and Lefferts Boulevard, a line 240 feet southerly of Rockaway Boulevard, a line midway between Lefferts Boulevard and 120th Street, Hawtree Creek Road, 135th Avenue, 115th Street, a line 100 feet southerly of 135th Avenue, and 114th Street:
- 8. changing from an R4 District to an R3A District property bounded by 133rd Avenue, a northeasterly boundary line of the Long Island Rail Road right-of-way (Rockaway Beach Division), Pitkin Avenue, and 97th Street;

- 9. changing from a C8-1 District to an R3A District property bounded by a line 100 feet southerly of Rockaway Boulevard, 114th Street, a line 500 feet southerly of 133rd Avenue, and a line 100 feet westerly of 114th Street;
- 10. changing from an R3-2 District to an R3X District property bounded by a line 100 feet southerly of 135th Avenue, 115th Street, a line 200 feet southerly of 135th Avenue, a line midway between 115th Street and 116th Street, a line 180 feet northerly of 149th Avenue, 116th Street, a line 100 feet northerly of 149th Avenue, 117th Street, a line 150 feet southerly 135th Avenue, 118th Street, 135th Avenue, a line midway between 118th Street and Lefferts Boulevard, 149th Avenue, a line midway between Lefferts Boulevard and 120th Street and its southerly prolongation, Southern Parkway, and 114th Street and its southerly centerline prolongation;
- 11. changing from an R4 District to an R3X District property bounded by Pitkin Avenue, a northeasterly boundary line of the Long Island Rail Road right-of-way (Rockaway Beach Division), North Conduit Avenue, Albert Road, a line 200 feet westerly of 95th Street, a line 90 feet southerly of Albert Road, Cross Bay Boulevard, 149th Avenue, a line 100 feet easterly of Cross Bay Boulevard and its southerly prolongation, a line 100 feet northerly of 149th Avenue, and 97th Street;
- 12. changing from an R3-2 District to an R4-1 District property bounded by a line 150 feet northwesterly of Liberty Avenue, 127th Street, a line 100 feet northwesterly of Liberty Avenue, and 123rd Street;
- 13. changing from an R4 District to an R4-1 District property bounded by:
 - a. Liberty Avenue, a northwesterly boundary line of Bayside Cemetery and its northeasterly and southwesterly prolongations, 80th Street, Pitkin Avenue, a line midway between 80th Street and 79th Street, a line 260 feet northerly of Sutter Avenue, 79th Street, a line 160 feet northerly of Sutter Avenue, a line midway between 78th Street and 79th Street, Glenmore Avenue, and 79th Street;
 - b. a line 100 feet southwesterly of Pitkin Avenue, 81st Street, Sutter Avenue, Pitkin Avenue, 86th Street, 133rd Avenue, a line midway between 85th Street and 86th Street, a line 160 feet southerly of 133rd Avenue, 85th Street, Dumont Avenue, 83rd Street, a northeasterly and easterly boundary line of Joseph P. Addabbo Memorial Park and its southeasterly and northeasterly prolongations, 133rd Avenue, 81st Street, a northerly and northeasterly boundary line of Joseph P. Addabbo Memorial Park and its easterly and northwesterly prolongations, and 80th Street;

- c. Sutter Avenue, Cross Bay Boulevard, a line 90 feet southerly of 133rd Avenue, Silver Road, Cross Bay Boulevard, Gold Road, a line 525 feet southeasterly from Sitka Street, Desarc Road, a line 200 feet northwesterly of Redding Street, a line perpendicular to the southwesterly street line of Desarc Road distant 160 feet northwesterly (as measured along the street line) from the point of intersection of the southwesterly street line of Desarc Road and the northwesterly street line of Redding Street, Pitkin Avenue, a line 100 feet northwesterly of Redding Street, a line 100 feet northeasterly of Albert Road and its northwesterly prolongation, a line 200 feet southeasterly of Redding Street, Albert Road, 149th Avenue, North Conduit Avenue, 88th Street, Pitkin Avenue, a line 360 feet northwesterly of Sitka Street, Desarc Road, 133rd Avenue, a line perpendicular to the northeasterly street line of Gold Road distant 180 feet southeasterly (as measured along the street line) from the point of intersection of the northeasterly street line of Gold Road and the easterly street line of 89th Street, Silver Road, a line 130 feet southerly of Sutter Avenue, Gold Road, a line 175 feet northerly of 133rd Avenue, and 88th Street;
- d. a line 100 feet southeasterly of Liberty Avenue, a line midway between 109th Street and 110th Street, 107th Avenue, 108th Street, a line 375 feet northwesterly of 107th Avenue, a line midway between 106th Street and 107th Street, a line 175 feet northwesterly of 107th Avenue, 105th Street, 107th Avenue, a line 200 feet southeasterly of 107th Avenue, a line midway between 105th Street and 106th Street, a line 100 feet northeasterly of Rockaway Boulevard, and 104th Street;
- e. a line 100 feet southerly of Liberty Avenue, 118th Street, a line 200 feet southeasterly of Liberty Avenue, a line midway between Lefferts Boulevard and 120th Street, a line 100 feet northwesterly of 107th Avenue, a line midway between 122nd Street and 123rd Street, a line 200 feet southeasterly of Liberty Avenue, 123rd Street, a line 100 feet northwesterly of 109th Avenue, 122nd Street, 107th Avenue, 121st Street, a line 125 feet northwesterly of 109th Avenue, 120th Street, 107th Avenue, and 117th Street;
- f. a line 100 feet southwesterly of Rockaway Boulevard, Centreville Street, a line 100 feet southerly of Rockaway Boulevard, 108th Street, Linden Boulevard, 107th Street, a line 180 feet southerly of Sutter Avenue, 106th Street, a line 170 feet southerly of Sutter Avenue, 105th Street, a line perpendicular to the southeasterly street line of Centreville Street distant 250 feet southwesterly (as measured along the street line) from the point of intersection of the southerly street line of Sutter Avenue and the southeasterly street line of Centreville Street, Centreville Street, and 103rd Street;

- g. 109th Avenue, a line midway between 109th Street and 110th Street, a 120 feet northerly of Rockaway Boulevard, 109th Street, a line 100 feet northerly of Rockaway Boulevard, and 107th Street;
- h. a line 350 feet northwesterly of 111th Avenue, 113th Street, a line 80 feet northerly of Rockaway Boulevard, and a line midway between 111th Street and 112th Street;
- i. Albert Road, North Conduit Avenue, a northeasterly boundary line of the Long Island Rail Road right-of-way (Rockaway Beach Division), Nassau Expressway, and a line 120 feet easterly of 95th Street and its southerly prolongation; and
- j. a line 150 feet northerly of Liberty Avenue, 118th Street, a line 100 feet northerly of Liberty Avenue, and 111th Street;
- 14. changing from an R5 District to an R4-1 District property bounded by:
 - a. 103^{rd} Avenue, a line 100 feet southeasterly of Rockaway Boulevard, 92^{nd} Street, a line 100 feet northerly of Liberty Avenue, and 88^{th} Street;
 - b. 103rd Avenue, 98th Street, a line 100 feet southeasterly of 103rd Avenue, 97th Street, a line 200 feet southeasterly of 103rd Avenue, a line midway between 96th Street and 97th Street, a line 150 northerly of Liberty Avenue, 96th Street, a line 150 feet northeasterly of Rockaway Boulevard, Cross Bay Boulevard, a line 100 feet northeasterly of Rockaway Boulevard, a line midway between 93rd Street and 94th Street, a line 100 feet southerly of 103rd Avenue, and 93rd Street; and
 - c. 103rd Avenue, 131st Street, a line 100 feet northwesterly of Liberty Avenue, 127th Street, a line 150 feet northwesterly of Liberty Avenue, 123rd Street, a line 200 feet northwesterly of Liberty Avenue, a line midway between 120th Street and 121st Street, a line 280 feet southeasterly of 103rd Avenue, 120th Street, a line 200 feet northwesterly of Liberty Avenue, a line midway between Lefferts Boulevard and 120th Street, a line 220 feet southerly of 103rd Avenue, Lefferts Boulevard, a line 300 feet northwesterly of Liberty Avenue, a line midway between Lefferts Boulevard and 118th Street, a line 200 feet northwesterly of Liberty Avenue, 118th Street, a line 150 feet northwesterly of Liberty Avenue, 111th Street, a line 100 feet northwesterly of Liberty Avenue, 102nd Street, Liberty Avenue, and 101st Street;
- 15. changing from a C4-2 District to an R4-1 District property bounded by:

- a. a line 200 feet northwesterly of Liberty Avenue, a line midway between Lefferts Boulevard and 118th Street, a line 300 feet northwesterly of Liberty Avenue, Lefferts Boulevard, a line 400 feet southeasterly of 103rd Avenue, a line midway between Lefferts Boulevard and 118th Street, a line 480 feet southeasterly of 103rd Avenue, and 118th Street;
- b. a line 200 feet northwesterly of Liberty Avenue, 120th street, a line 150 feet northwesterly of Liberty Avenue, and a line midway between Lefferts Boulevard and 120th Street;
- a line 200 feet northwesterly of Liberty Avenue, 123rd Street, a line 100 feet northwesterly of Liberty Avenue, and a line midway between 120th Street and 121st Street;
- d. a line 100 feet southeasterly of Liberty Avenue, 123rd Street, a line 200 feet southeasterly of Liberty Avenue, and a line midway between 122nd Street and 123rd Street; and
- e. a line 100 feet southeasterly of Liberty Avenue, a line midway between Lefferts Boulevard and 120th Street, a line 200 feet southeasterly of Liberty Avenue, and 118th Street;
- 16. changing from a C8-1 District to an R4-1 District property bounded by:
 - a. Desarc Road, a line perpendicular to the southwesterly street line of Desarc Road distant 160 feet northwesterly (as measured along the street line) from the point of intersection of the southwesterly street line of Desarc Road and the westerly street line of Redding Street, and a line 200 feet northwesterly of Redding Street;
 - b. a line 100 feet northerly of Albert Road, a line 225 feet easterly of Redding Street, Albert Road, and a line 200 feet easterly of Redding Street; and
 - c. 103^{rd} Avenue, 88^{th} Street, and a line 100 feet northerly of Liberty Avenue;
- 17. changing from an M1-1 District to an R4-1 District property bounded by a line 350 feet southerly of 103rd Avenue, 101st Street, a line 100 feet northerly of Liberty Avenue, and 100th Street;
- 18. changing from an M1-2 District to an R4-1 District property bounded by 103rd Avenue, 99th Street, a line 100 feet southeasterly of 103rd Avenue, and 98th Street;

- 19. changing from an R3-2 District to an R4A District property bounded by Linden Boulevard, a line midway between Lefferts Boulevard and 118th Street, a line 100 feet northwesterly of 115th Avenue, a line 80 feet northerly of Rockaway Boulevard, and 114th Street;
- 20. changing from an R4 District to an R4A District property bounded by:
 - a. Liberty Avenue, 78th Street, Glenmore Avenue, a line midway between 78th Street and 79th Street, a line 160 feet northerly of Sutter Avenue, 79th Street, a line 260 feet northerly of Sutter Avenue, a line midway between 79th Street and 80th Street, Pitkin Avenue, 80th Street, North Conduit Avenue, and 75th Street;
 - b. a line 100 feet southerly of Liberty Avenue, a line 100 feet northeasterly of 93rd Street, 107th Avenue, Cross Bay Boulevard, a line 150 feet southerly of Liberty Avenue, 95th Street, a line perpendicular to the easterly street line of 95th Street distant 150 feet southerly (as measured along the street line) from the point of intersection of the easterly street line of 95th Street and the southerly street line of Rockaway Boulevard, 96th Street, a line 100 feet southerly of Rockaway Boulevard, 98th Street and the southeasterly centerline prolongation, 133rd Avenue, 97th Street, a line 100 feet northerly of 149th Avenue, a line 100 feet easterly of Cross Bay Boulevard, a line 200 feet southerly of 134th Avenue, a line 100 feet westerly of 94th Place, 134th Avenue, a line 100 feet easterly of Cross Bay Boulevard, 133rd Avenue, Cross Bay Boulevard, Sutter Avenue, 88th Street, 133rd Avenue, a line midway between 87th Street and 88th Street, a line 100 feet southerly of Sutter Avenue, 87th Street, a line 260 feet southerly of Sutter Avenue, a line midway between 86th Street and 87th Street, Pitkin Avenue, 133rd Avenue, 86th Street, Pitkin Avenue, and 84th Street:
 - c. a line 375 feet northwesterly of 107th Avenue, 108th Street, 107th Avenue, 109th Street, 109th Avenue, a line 100 feet northerly of Rockaway Boulevard, a line midway between 105th Street and 106th Street, a line 200 feet southeasterly of 107th Avenue, 105th Street, 107th Avenue, 105th Street, a line 175 feet northwesterly of 107th Avenue, and a line midway between 106th Street and 107th Street;
 - d. a line 100 feet southeasterly and southerly of Liberty Avenue, 117th Street, 107th Avenue, 120th Street, 109th Avenue, a line midway between 118th Street and Lefferts Boulevard, Linden Boulevard, 113th Street, a line 350 feet northwesterly of 111th Avenue, a line midway between 111th Street and 112th Street, a line 80 feet northerly of Rockaway Boulevard, 110th Street, a line 120 feet northerly of Rockaway Boulevard, a line midway

- between 109th Street and 110th Street, 109th Avenue, 112th Street, 107th Avenue, and a line midway between 109th Street and 110th Street;
- e. a line 200 feet southeasterly of Liberty Avenue, a line midway between 122nd Street and 123rd Street, a line 100 feet northwesterly of 107th Avenue, and a line midway between Lefferts Boulevard and 120th Street; and
- f. a line 100 feet northwesterly of 109th Avenue, 123rd Street, Linden Boulevard, a line midway between Lefferts Boulevard and 120th Street, 111th Avenue, 120th Street, a line 425 feet southeasterly of 109th Avenue, a line midway between 120th Street and 121st Street, a line 100 feet southeasterly of 109th Avenue, 121st Street, 109th Avenue, and 121st Street;
- 21. changing from a C4-2 District to an R4A District property bounded by a line 100 feet southeasterly of Liberty Avenue, a line midway between 122nd Street and 123rd Street, a line 200 feet southeasterly of Liberty Avenue, and a line midway between Lefferts Boulevard and 120th Street;
- 22. changing from a C8-1 District to an R4A District property bounded by a line 75 feet westerly of 94th Street, a line 130 feet northerly of Pitkin Avenue, and a line 100 feet easterly of Cross Bay Boulevard;
- 23. changing from an R4 District to an R4B District property bounded by:
 - a. 133rd Avenue, 87th Street, a line 100 feet southerly of 133rd Avenue, a line midway between 86th Street and 87th Street, Dumont Avenue, the southerly prolongation of the westerly street line of 86th Street, a line 100 feet southerly of Dumont Avenue, the northeasterly boundary line of a park and its northwesterly prolongation, Dumont Avenue, 85th Street, a line 160 feet southerly of 133rd Avenue, and a line midway between 85th Street and 86th Street;
 - b. a line 100 feet southerly of Sutter Avenue, a line midway between 87th Street and 88th Street, 133rd Avenue, Pitkin Avenue, a line midway between 86th Street and 87th Street, a line 260 feet southerly of Sutter Avenue, and 87th Street;
 - c. 107th Avenue, 112th Street, 109th Avenue, and 109th Street; and
 - d. 107th Avenue, 122nd Street, a line 100 feet northwesterly of 109th Avenue, and 121st Street;
- 24. changing from an R4 District to an R5D District property bounded by:

- a. 133rd Avenue, a line 100 feet easterly of Cross Bay Boulevard, 134th Avenue, a line 100 feet southwesterly of 94th Place, a line 200 feet southeasterly of 134th Avenue, a line 100 feet easterly of Cross Bay Boulevard, a line 75 feet westerly of 94th Street, a line 150 feet southerly of Linden Boulevard, Cross Bay Boulevard, Silver Road, a line 90 feet southerly of 133rd Avenue, and Cross Bay Boulevard; and
- b. a line 200 feet northwesterly of Redding Street, Pitkin Avenue, and a line perpendicular to the southwesterly street line of Desarc Road distant 160 feet northwesterly (as measured along the street line) from the point of intersection of the southwesterly street line of Desarc Road and the northwesterly street line of Redding Street;
- changing from a C8-1 District to an R5D District property bounded by Gold Road, Cross Bay Boulevard, a line 75 feet westerly of 94th Street, a line 100 feet easterly of Cross Bay Boulevard and its southerly prolongation, 149th Avenue, Albert Road, a line 225 feet southeasterly of Redding Street, a line 100 feet northwesterly of Albert Road and its northwesterly prolongation, a line 100 feet northwesterly of Redding Street, Pitkin Avenue, a line 200 feet northwesterly of Redding Street, a line perpendicular to the southwesterly street line of Desarc Road distant 160 feet northwesterly (as measured along the street line) from the point of intersection of the southwesterly street line of Desarc Road and the northwesterly street line of Redding Street, Desarc Road, and a line 525 feet southeasterly of Sitka Street;
- 26. changing from an R5 District to an R6A District property bounded by:
 - a. a line 220 feet southeasterly of 103^{rd} Avenue, a line midway between Lefferts Boulevard and 120^{th} Street, a line 300 feet northwesterly of Liberty Avenue, and Lefferts Boulevard; and
 - b. a line 280 feet southeasterly of 103rd Avenue, a line midway between 120th Street and 121st Street, a line 200 feet northwesterly of Liberty Avenue, and 120th Street;
- 27. changing from a C4-2 District to an R6A District property bounded by 118th Street, a line 480 feet southeasterly of 103rd Avenue, a line midway between Lefferts Boulevard and 118th Street, a line 400 feet southeasterly of 103rd Avenue, Lefferts Boulevard, a line 300 feet northwesterly of Liberty Avenue, a line midway between Lefferts Boulevard and 120th Street, a line 150 feet northwesterly of Liberty Avenue, a line midway between 120th Street, a line 200 feet northwesterly of Liberty Avenue, a line midway between 120th Street and 121st Street, a line 100

- feet northwesterly of Liberty Avenue, 123rd Street, Liberty Avenue, 123rd Street, and a line 100 feet southeasterly of Liberty Avenue;
- 28. changing from an R3-2 District to an R6B District property bounded by a line 100 feet northwesterly of Liberty Avenue, 131st Street, 103rd Avenue, Liberty Avenue, the centerline of the northeasterly service road of the Van Wyck Expressway, a line 100 feet southerly of Liberty Avenue, 135th Street, a line 120 feet southerly of Liberty Avenue, 134th Street, a line perpendicular to the southwesterly street line of 134th Street distant 130 feet southeasterly (as measured along the street line) from the point of intersection of the southerly street line of Liberty Avenue and the southwesterly street line of 134th Street, 133rd Street, a line 100 feet southeasterly of Liberty Avenue, 123rd Street, Liberty Avenue, and 123rd Street;
- 29. changing from an R4 District to an R6B District property bounded by:
 - a. Liberty Avenue, Cross Bay Boulevard, Woodhaven Boulevard, a line 150 feet northerly of Rockaway Boulevard, 96th Street, a line 150 feet northerly of Liberty Avenue, 98th Street, a line 100 feet southwesterly of Rockaway Boulevard, 96th Street, a line perpendicular to the easterly street line 95th Street distant 150 feet southerly (as measured along the street line) from the point of intersection of the easterly street line of 95th Street and the southerly street line of Rockaway Boulevard, 95th Street, a line 150 feet southerly of Liberty Avenue, Cross Bay Boulevard, 107th Avenue, a line 100 feet northeasterly of 93rd Street, a line 100 feet southerly of Liberty Avenue, and 84th Street; and
 - b. a line 100 feet northwesterly of Liberty Avenue, 118th Street, a line 100 feet southeasterly of Liberty Avenue, a line midway between 101st Street and 102nd Street, Liberty Avenue, and 103rd Street;
- 30. changing from an R5 District to an R6B District property bounded by:
 - a. 103^{rd} Avenue, 93^{rd} Street, a line 100 feet southeasterly of 103^{rd} Avenue, a line midway between 93^{rd} Street and 94^{th} Street, a line 100 feet northeasterly of Rockaway Boulevard, Woodhaven Boulevard, Cross Bay Boulevard, Liberty Avenue, 93^{rd} Street, a line 150 feet northerly of Liberty Avenue, 92^{nd} Street, and a line 100 feet southwesterly of Rockaway Boulevard;
 - b. a line 100 feet northwesterly of Liberty Avenue, $103^{\rm rd}$ Street, Liberty Avenue, and $102^{\rm nd}$ Street; and

- c. a line 480 feet southeasterly of 103rd Avenue, 98th Street, a line 150 feet northerly of Liberty Avenue, and a line midway between 97th Street and 98th Street;
- 31. changing from a C8-1 District to an R6B District property bounded by a line 100 feet northerly of Liberty Avenue, 92nd Street, a line 150 feet northerly of Liberty Avenue, 93rd Street, Liberty Avenue, and 103rd Avenue;
- 32. changing from an M1-1 District to an R6B District property bounded by:
 - a. a line 100 feet northerly of Liberty Avenue, 101st Street, Liberty Avenue, and 100th Street; and
 - b. Rockaway Boulevard, 99th Street, a line 100 feet southerly of Rockaway Boulevard, a line perpendicular to the northeasterly street line of 98th Street distant 150 feet southeasterly (as measured along the street line) from the point of intersection of the southerly street line of Rockaway Boulevard and the northeasterly street line of 98th Street, and 98th Street;
- 33. establishing within an existing R3-2 District a C1-3 District bounded by Linden Boulevard, a line midway between Lefferts Boulevard and 120th Street, 115th Avenue, and a line midway between Lefferts Boulevard and 118th Street;
- 34. establishing within an existing R4 District a C1-3 District bounded by a line 100 feet northwesterly of 111th Avenue, a line 100 feet northeasterly of Lefferts Boulevard, 111th Avenue, a line midway between Lefferts Boulevard and 120th Street, Linden Boulevard, a line midway between Lefferts Boulevard and 118th Street, 111th Avenue, and Lefferts Boulevard;
- 35. establishing within a proposed R4-1 District a C1-3 District bounded by:
 - a. Pitkin Avenue, a line 100 feet easterly of 85th Street, a line 100 feet northerly of 133rd Avenue, 85th Street, a line 195 feet northerly of 133rd Avenue, and a line 100 feet westerly of 85th Street; and
 - b. Sutter Avenue, Cross Bay Boulevard, a line 100 feet southerly of Sutter Avenue, and a line 100 feet westerly of Cross Bay Boulevard;
- 36. establishing within a proposed R4A District a C1-3 District bounded by:
 - a. Linden Boulevard, 95th Street, a line 100 feet southerly of Linden Boulevard, and 94th Street; and

- b. a line 340 feet southerly of 134th Avenue, a line 100 feet westerly of 97th Street, Linden Boulevard, a line 90 feet easterly of 96th Place, a line 100 feet southerly of Linden Boulevard, 96th Place, a line 280 feet northerly of Pitkin Avenue, a line 80 feet easterly of 96th Street, Linden Boulevard, and a line 175 feet westerly of 97th Street;
- 37. establishing within a proposed R5D District a C1-3 District bounded by:
 - a. 133rd Avenue, a line 100 feet easterly of Cross Bay Boulevard, 134th Avenue, a line 100 feet westerly of 94th Place, a line 200 feet southerly of 134th Avenue, a line 100 feet easterly of Cross Bay Boulevard, Linden Boulevard, Cross Bay Boulevard, Silver Road, a line 75 feet westerly of Cross Bay Boulevard, a line 90 feet southerly of 133rd Avenue, and Cross Bay Boulevard; and
 - b. Pitkin Avenue, a line 100 feet easterly of Cross Bay Boulevard and its southerly prolongation, 149th Avenue, Albert Road, a line 225 feet southeasterly of Redding Street, a line 100 feet northeasterly of Albert Road and its northwesterly prolongation, and a line 100 feet northwesterly of Redding Street;
- 38. establishing within an existing R3-2 District a C2-3 District bounded by Linden Boulevard, 114th Street, Rockaway Boulevard, 117th Street, a line 100 feet northwesterly of 15th Avenue, 118th Street, 115th Avenue, a line midway between Lefferts Boulevard and 120th Street, a line 100 feet northerly of Rockaway Boulevard, 120th Street, a line 100 feet southerly of Rockaway Boulevard, a line midway between Lefferts Boulevard and 120th Street, a line 240 feet southerly of Rockaway Boulevard, a line midway between Lefferts Boulevard and 118th Street, a line 100 feet southerly of Rockaway Boulevard, and a line 275 feet northerly of 114th Street;
- 39. establishing within a proposed R3A District a C2-3 District bounded by a line 100 feet southeasterly of Liberty Avenue, a line 65 feet northeasterly of 123rd Street, a line perpendicular to the northeasterly street line of 123rd Street distant 125 feet southerly (as measured along the street line) from the point of intersection of the southeasterly street line of Liberty Avenue and the northeasterly street line of 123rd Street, and 123rd Street;
- 40. establishing within an existing R4 District a C2-3 District bounded by:
 - a. 109th Avenue, 107th Street, a line 100 feet northerly of Rockaway Boulevard, 108th Street, a line 100 feet southerly of Rockaway Boulevard, Centreville Street, Rockaway Boulevard, and the southeasterly centerline prolongation of 106th Street;

- b. a line 120 feet northerly of Rockaway Boulevard, 110th Street, Rockaway Boulevard, and 109th Street; and
- c. a line 80 feet northerly of Rockaway Boulevard, 113th Street, Linden Boulevard, Rockaway Boulevard, and 111th Street;
- 41. establishing within a proposed R4-1 District a C2-3 District bounded by:
 - a. a line 100 feet southeasterly of Liberty Avenue, a line midway between Lefferts Boulevard and 118th Street, a line 500 feet northerly of 107th Avenue, and 118th Street;
 - b. a line 100 feet southeasterly of Liberty Avenue, a line midway between Lefferts Boulevard and 120th Street, a line 510 feet northwesterly of 107th Avenue, and Lefferts Boulevard; and
 - c. a line 400 feet southeasterly of 103rd Avenue, 121st Street, a line 100 feet northwesterly of Liberty Avenue, and a line midway between 120th Street and 121st Street;
- 42. establishing within a proposed R4A District a C2-3 District bounded by:
 - a. a line 100 feet southeasterly of Liberty Avenue, 121st Street, a line 580 feet northwesterly of 107th Avenue, a line midway between 120th Street and 121st Street, a line 560 feet northwesterly of 107th Avenue, and 120th Street;
 - b. a line 100 feet southeasterly of Liberty Avenue, a line midway between 122nd Street and 123rd Street, a line 610 feet northwesterly of 107th Avenue, and a line midway between 121st Street and 122nd Street; and
 - c. Liberty Avenue, 77th Street, a line 100 feet southerly of Liberty Avenue, and 75th Street:
- 43. establishing within a proposed R5D District a C2-3 District bounded by Linden Boulevard, a line 100 feet easterly of Cross Bay Boulevard, Pitkin Avenue, a line perpendicular to the southwesterly street line of Desarc Road distant 160 feet northwesterly (as measured along the street line) from the point of intersection of the southwesterly street line of Desarc Road and the northwesterly street line of Redding Street, Desarc Road, a line 525 feet southeasterly of Sitka Street, Gold Road, and Cross Bay Boulevard;

- 44. establishing within a proposed R6A District a C2-3 District bounded by a line 480 feet southeasterly of 103rd Avenue, a line midway between Lefferts Boulevard and 118th Street, a line 400 feet southeasterly of 103rd Avenue, Lefferts Boulevard, a line 220 feet southeasterly of 103rd Avenue, a line midway between Lefferts Boulevard and 120th Street, a line 150 feet northwesterly of Liberty Avenue, 120th Street, a line 450 feet southeasterly of 103rd Avenue, a line midway between 120th Street and 121st Street, a line 100 feet northwesterly of Liberty Avenue, 123rd Street, Liberty Avenue, 123rd Street and 123rd Street, a line 660 feet northwesterly of 107th Avenue, a line midway between 122nd Street and 123rd Street, a line 100 feet southeasterly of Liberty Avenue, a line midway between 121st Street and 122nd Street, a line 630 feet northwesterly of 107th Avenue, 121st Street, a line 100 feet southeasterly of Liberty Avenue and 118th Street; and
- 45. establishing within a proposed R6B District a C2-3 District bounded by:
 - a. 103^{rd} Avenue, 93^{rd} Street, a line 100 feet southeasterly of 103^{rd} Avenue, a line 100 feet northeasterly of Rockaway Boulevard, Woodhaven Boulevard, a line 150 feet northeasterly of Rockaway Boulevard, 96th Street, a line 120 feet northerly of Liberty Avenue, 97th Street, a line 150 feet northerly of Liberty Avenue, a line midway between 97th Street and 98th Street, a line 480 feet southeasterly of 103rd Avenue, 98th Street and its southeasterly centerline prolongation, Rockaway Boulevard, 99th Street, a line 100 feet southerly of Rockaway Boulevard, a line perpendicular to the northeasterly street line of 98th Street distant 150 feet southeasterly (as measured along the street line) from the point of intersection from the northeasterly street line of 98th Street and the southerly street line of Rockaway Boulevard, 98th Street, a line 100 feet southerly of Rockaway Boulevard, 96th Street, a line perpendicular to the northeasterly street line 95th Street distant 150 feet southeasterly (as measured along the street line) from the point of intersection of the northeasterly street line of 95th Street and the southerly street line of Rockaway Boulevard, 95th Street, a line 150 feet southerly of Liberty Avenue, Cross Bay Boulevard, 107th Avenue, a line 100 feet northeasterly of 93rd Street, a line 100 feet southerly of Liberty Avenue, 87th Street, Liberty Avenue, 103rd Avenue, a line 100 feet northerly of Liberty Avenue, 92nd Street, and a line 100 feet southwesterly of Rockaway Boulevard:
 - b. a line 100 feet northerly of Liberty Avenue, 101st Street, Liberty Avenue, and 100th Street;
 - c. a line 100 feet northwesterly and northerly of Liberty Avenue, 118th Street, a line 100 feet southerly and southeasterly of Liberty Avenue, a

line midway between $101^{\rm st}$ Street and $102^{\rm nd}$ Street, Liberty Avenue, and $102^{\rm nd}$ Street; and

d. a line 100 feet northwesterly of Liberty Avenue, 131st Street, 103rd Avenue, Liberty Avenue, Van Wyck Expressway, a line 100 feet southeasterly of Liberty Avenue, 135th Street, a line 120 feet southeasterly of Liberty Avenue, 134th Street, a line perpendicular to the southwesterly street line of 134th Street distant 130 feet southeasterly (as measured along the street line) from the point of intersection of the southeasterly street line of Liberty Avenue and the southwesterly street line of 134th Street, 133rd Street, a line 100 feet southeasterly of Liberty Avenue, 123rd Street, Liberty Avenue, and 123rd Street;

as shown on a diagram (for illustrative purposes only) dated September 9, 2013 and subject to the conditions of CEQR Declaration E-320.

Resolution for adoption scheduling November 6, 2013 for a public hearing.

II. REPORTS

BOROUGH OF BROOKLYN

No. 8

510 GATES AVENUE OFFICE SPACE

CD 3 N 140094 PXK

IN THE MATTER OF a Notice of Intent to acquire office space submitted by the Department of Citywide Administrative Services, pursuant to Section 195 of the New York City Charter for use of property located at 510 Gates Avenue (Block 1814, Lot 23) (Department of Probation office).

(On September 26, 2013, the Commission duly advertised October 9, 2013 for a public hearing. On October 9, 2013, Cal. No. 8, the hearing was closed.)

For consideration.

Nos. 9, 10 & 11

RHEINGOLD REZONING AND TEXT AMENDMENT

No. 9

CD 4 C 080322 ZMK

IN THE MATTER OF an application submitted by Forrest Lots, LLC pursuant to Sections 197-c and 201 of the New York City Charter for an amendment of the Zoning Map, Section No. 13b:

- 1. changing from an M1-1 District to an R6A District property bounded by:
 - a. Flushing Avenue, Bushwick Avenue, the southwesterly centerline prolongation of Forrest Street, Garden Street, a line 100 feet southeasterly of Flushing Avenue, and Beaver Street;
 - b. a line midway between Flushing Avenue and Montieth Street, a line 100 feet southwesterly of Stanwix Street*, Forrest Street, and a line 100 feet northeasterly of Bushwick Avenue; and

- c. a line 100 feet southeasterly of Noll Street*, a line 100 feet southwesterly of Evergreen Avenue, Melrose Street, and Stanwix Street;
- 2. changing from an M1-1 District to an R7A District property bounded by:
 - a. Flushing Avenue, Stanwix Street*, Forrest Street, a line 100 feet southwesterly of Stanwix Street*, a line midway between Flushing Avenue and Montieth Street, a line 100 feet northeasterly of Bushwick Avenue, Forrest Street, and Bushwick Avenue; and
 - b. Noll Street*, Evergreen Avenue, Melrose Street, and a line 100 feet southwesterly of Evergreen Avenue, a line 100 feet southeasterly of Noll Street*, and Stanwix Street;
- 3. changing from an M3-1 District to an M1-2 District property bounded by Flushing Avenue, Evergreen Avenue, Noll Street*, and Stanwix Street*;
- 4. establishing within a proposed R6A District a C2-4 District bounded by Flushing Avenue, Bushwick Avenue, the southwesterly centerline prolongation of Forrest Street, Garden Street, a line 100 feet southwesterly of Bushwick Avenue, a line 100 feet southeasterly of Flushing Avenue, and Beaver Street;
- 5. establishing within a proposed R7A District a C2-4 District bounded by:
 - a. Flushing Avenue, Stanwix Street, Montieth Street, a line 100 feet southwesterly of Stanwix Street, a line midway between Flushing Avenue and Montieth Street, a line 100 feet northeasterly of Bushwick Avenue, Forrest Street, and Bushwick Avenue; and
 - b. Noll Street*, Evergreen Avenue, Melrose Street, and a line 100 feet southwesterly of Evergreen Avenue;

as shown on a diagram (for illustrative purposes only) dated June 3, 2013, and subject to the conditions of CEQR Declaration E-315.

*Note: Stanwix Street and Noll Street are proposed to be mapped under a concurrent related application (C 070250 MMK) for a change to the City Map.

(On August 21, 2013, Cal. No. 4, the Commission scheduled September 11, 2013 for a public hearing. On September 11, 2013, Cal. No. 37, the hearing was closed.)

For consideration.

No. 10

CD 4 C 070250 MMK

IN THE MATTER OF an application submitted by Forrest Lots, LLC pursuant to Sections 197-c and 199 of the New York City Charter for an amendment to the City Map involving:

- the establishment of Stanwix Street between Montieth Street and Forrest Street;
- the establishment of Noll Street between Stanwix Street and Evergreen Avenue;
- the extinguishment of a sewer easement; and
- the modification and adjustment of block dimensions and grades;

including authorization for any acquisition or disposition of real property related thereto, in accordance with Map No. X-2722 dated June 9, 2010 and signed by the Borough President.

(On August 21, 2013, Cal. No. 5, the Commission scheduled September 11, 2013 for a public hearing. On September 11, 2013, Cal. No. 38, the hearing was closed.)

For consideration.

No. 11

CD 4 N 110179 ZRK

IN THE MATTER OF an application submitted by Forrest Lots, LLC, pursuant to Section 201 of the New York City Charter for an amendment of the Zoning Resolution of the City of New York, concerning APPENDIX F Inclusionary Housing Designated Areas), relating to the application of the Inclusionary Housing Program to proposed R6A and R7A Districts in the Borough of Brooklyn, Community District 4.

Matter in underline is new, to be added; Matter in strikeout is old, to be deleted; Matter within ## is defined in Section 12-10; * * * indicates where unchanged text appears in the Zoning Resolution

* * *

APPENDIX F Inclusionary Housing Designated Areas

The boundaries of #Inclusionary Housing designated areas# are shown on the maps listed in this Appendix F. The #Residence Districts# listed for such areas shall include #Commercial Districts# where #residential buildings# or the #residential# portion of #mixed buildings# are governed by the #bulk# regulations of such #Residence Districts#. Where #Inclusionary Housing designated areas# are mapped in #Commercial Districts#, the residential district equivalent has instead been specified for each map.

Table of Inclusionary Housing Designated Areas by Zoning Map

		Mana of Inclusion and
Zoning Map	Community District	Maps of Inclusionary Housing Designated Areas
1d	Bronx CD 7	Map 1
3b	Bronx CD 4	Map 1
3c	Bronx CD 6	Maps 1 – 3
3c	Bronx CD 7	Map 1
3d	Bronx CD 3	Map 1
3d	Bronx CD 6	Maps 2 – 5
5d	Manhattan CD 7	Map 1
6a	Manhattan CD 9	Map 1, Map 2
6a	Manhattan CD 10	Map 1
6a	Manhattan CD 11	Map 1
6a	Bronx CD 1	Map 1
6a	Bronx CD 4	Map 1
6b	Manhattan CD 10	Map 1
6b	Manhattan CD 11	Map 1
8b	Manhattan CD 4	Map 1
8c	Manhattan CD 4	Map 2
8c	Manhattan CD 7	Map 2
8d	Manhattan CD 4	Map 3, Map 4
8d	Manhattan CD 5	Map 1
8d	Manhattan CD 6	Map 1
8d	Queens CD 2	Map 3
9a	Queens CD 1	Map 1
9b	Queens CD 1	Map 2
9b	Queens CD 2	Map 1
9d	Queens CD 2	Map 1, Map 2
12a	Manhattan CD 1	Map 1
12a	Manhattan CD 2	Map 1

12c	Manhattan CD 3	Map 1
12c	Brooklyn CD 1	Map 1, Map 2
12d	Brooklyn CD 1	Map 2, Map 3
12d	Brooklyn CD 2	Map 1, Map 4
12d	Brooklyn CD 3	Map 3
13a	Brooklyn CD 1	Map 1, Map 2
13b	Brooklyn CD 1	Map 2, Map 4
13b	Brooklyn CD 3	Maps 3 – 5
<u>13b</u>	Brooklyn CD 4	<u>Map 1</u>
14d	Queens CD 8	Map 1
14d	Queens CD 12	Map 1
16b	Brooklyn CD 7	Map 2
16c	Brooklyn CD 2	Maps 1 – 3
16c	Brooklyn CD 3	Map 1
16c	Brooklyn CD 6	Map 1
16d	Brooklyn CD 7	Map 1
16d	Brooklyn CD 14	Map 2
17a	Brooklyn CD 3	Maps 1 – 5
17b	Brooklyn CD 14	Map 2
22a	Brooklyn CD 7	Map 2
22c	Brooklyn CD 7	Map 2
22c	Brooklyn CD 14	Maps 1 – 3
23a	Brooklyn CD 14	Map 2
28d	Brooklyn CD 13	Map 1

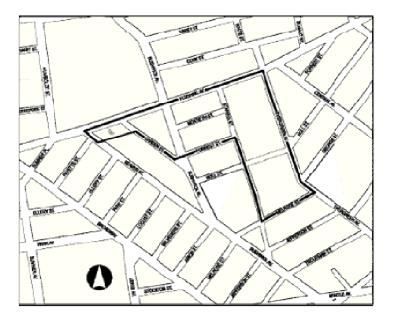
* * *

Brooklyn, Community District 4

In the R6A and R7A Districts within the area shown on the following Map 1:

<u>Map 1</u>

(New Map to be added)



Portion of Community District 4, Brooklyn

* * *

(On August 21, 2013, Cal. No. 6, the Commission scheduled September 11, 2013 for a public hearing. On September 11, 2013, Cal. No. 39, the hearing was closed.)

For consideration.

BOROUGH OF STATEN ISLAND

5851 AND 5855 AMBOY ROAD

No. 12

CD 3 N 130181 RCR

IN THE MATTER OF an application submitted by Joseph Ferdinando pursuant to Section 107-251(a) of the Zoning Resolution to certify a second curb cut along Amboy Road, an arterial street, in order to facilitate the construction of (2) two-family homes at 5851 & 5855 Amboy Road (Block 6896, Lot 71) within the Special South Richmond Development District.

For consideration.

No. 13

92 NEWTON STREET

CD 3 N 130386 RCR

IN THE MATTER OF an application submitted by Michele Marchese for the grant of certification pursuant to Section 107-08 of the Zoning Resolution for the future subdivision of one existing zoning lot into two separate zoning lots at 92 Newton Street (Block 6441, Lot 135, Tentative Lot 145) within the Special South Richmond Development District.

For consideration.

III. PUBLIC HEARINGS

BOROUGH OF MANHATTAN

No. 14

FULTON HOUSES

CD 4 C 140001 ZMM

PUBLIC HEARING:

IN THE MATTER OF an application submitted by the NYC Department of Housing Preservation and Development pursuant to Sections 197-c and 201 of the New York City Charter for the amendment of the Zoning Map, Section No. 8b, changing from an R8A District to an R8 District property bounded by a line midway between West 19th Street and West 18th Street, a line 400 feet westerly of Ninth Avenue, West 18th Street, and a line 450 feet westerly of Ninth Avenue, as shown on a diagram (for illustrative purposes only) dated July 8, 2013.

(On October 9, 2013, Cal. No. 1, the Commission scheduled October 23, 2013 for a public hearing which has been duly advertised.)

Close the hearing.

BOROUGH OF BROOKLYN

No. 15

LONG ISLAND UNIVERSITY

CD 2 C 130040 MMK

PUBLIC HEARING:

IN THE MATTER OF an application submitted by Long Island University pursuant to Sections 197-c and 199 of the New York City Charter and Section 5-430 *et seq.* of the New York City Administrative Code for an amendment to the City Map involving:

• the narrowing by elimination, discontinuance and closing of Willoughby Street between Fleet Place and Ashland Place;

- the narrowing by elimination, discontinuance and closing of Ashland Place between Willoughby Street and DeKalb Avenue;
- the elimination of Public Place between Willoughby Street, Fleet Street, and Fleet Place;
- the delineation of public access easements in Willoughby Street and Ashland Place;
- the adjustment of grades necessitated thereby;

including authorization for any acquisition or disposition of real property related thereto, in accordance with Map Nos. X-2737 and X-2738 dated June 26, 2013 and signed by the Borough President.

(On October 9, 2013, Cal. No. 2, the Commission scheduled October 23, 2013 for a public hearing which has been duly advertised.)

Close the hearing.

Nos. 16-20

SEASIDE PARK AND COMMUNITY ARTS CENTER

No. 16

CD 13 C 140063 ZSK

PUBLIC HEARING:

IN THE MATTER OF an application submitted by Coney Island Holdings LLC and the New York City Economic Development Corporation pursuant to Sections 197-c and 201 of the New York City Charter for the grant of a special permit pursuant to Section 131-60** of the Zoning Resolution to allow an open-air auditorium with a maximum of 5,099 seats for a term no greater than ten (10) years, on property located at 3052-3078 West 21st Street (Block 7071, Lots 27, 28, 30, 32, 34, 76, 79, 81, 130, 226, 231, and p/o Lot 142; the bed of former Highland View Avenue*; and a portion of the bed of former West 22nd Street*), in R5 and R7D/C2-4 Districts, within the Special Coney Island District (Coney West Subdistrict, Parcels B and G)***.

- * Note: Highland View Avenue and a portion of West 22nd Street were approved for demapping under application C 090107 MMK for a change in the City Map.
- ** Note: A zoning text amendment to create a new Section 131-60 is proposed under a concurrent related application N 140064 ZRK.
- *** Note: A portion of the site is proposed to be rezoned by establishing a Special Coney Island

District (CI) under a concurrent related application C 140065 ZMK.

Plans for this proposal are on file with the City Planning Commission and may be seen in Room 3N, 22 Reade Street, New York, N.Y. 10007.

(On October 9, 2013, Supplemental Cal. No. 1, the Commission scheduled October 23, 2013 for a public hearing which has been duly advertised.)

Close the hearing.

No. 17

CD 13 N 140064 ZRK

PUBLIC HEARING:

IN THE MATTER OF an application submitted by Coney Island Holdings LLC and New York City Economic Development Corporation pursuant to Section 201 of the New York City Charter, for an amendment of the Zoning Resolution of the City of New York, concerning Section 113-00 (Special Coney Island District), 131-60 (Special Permit for Auditoriums), App A (Coney Island District Plan) relating to the development of auditorium use in Borough of Brooklyn, Community District 13.

Matter in underline is new, to be added;

Matter in strikeout is to be deleted:

Matter with ## is defined in Section 12-10;

* * indicates where unchanged text appears in the Zoning Resolution

Article XIII: Special Purpose Districts

~ . .

Chapter 1

Special Coney Island District

* * *

131-60

Special Permit for Auditoriums

The special permit set forth in this Section is established to allow outdoor entertainment #uses# on a limited-term basis in a unique beachfront location within the #Special Coney Island District#. The #development# of such a #use# on a temporary basis pursuant to this special

permit provides for the opportunity for a valuable public amenity to exist within an area that, while approved for future #residential development# pursuant to the #Special Coney Island District# plan, is currently underutilized and does not exhibit the characteristics of a well-developed #residential# neighborhood. Any special permit granted under this Section shall be subject to a term of years, in order to ensure that such #use# is consistent with and does not impede the goal of long-term revitalization of the surrounding area, pursuant to the #Special Coney Island District# plan.

In the Coney West Subdistrict, for Parcels B and G, the City Planning Commission may approve, by special permit, open-air auditoriums with greater than 2,000 seats, for a term no greater than ten years from the date a certificate of occupancy, including a temporary certificate of occupancy, has been issued, provided that the proposed auditorium meets the conditions of paragraph (a) and the findings of paragraph (b) of this Section, in addition to the #sign# and parking provisions of paragraphs (c) and (d) of this Section, respectively.

For any application for such special permit, the applicant shall provide plans to the Commission including but not limited to a site plan, signage plan, parking and loading plan, lighting plan and operations plan (the "Proposed Plans").

- (a) The Commission may permit open-air auditoriums with a maximum of 5,100 seats, provided the Proposed Plans demonstrate that:
 - at all times when the Riegelmann Boardwalk is open to the public, all publically accessible space, as shown on the proposed plans, will remain accessible to the public, except that access may be restricted as necessary during scheduled events, for the setup and takedown for such events, and in connection with maintenance activities; any barriers erected for the purpose of restricting access or visibility during such events shall be completely removed at all other times;
 - (2) the height of all structures, temporary or fixed, does not exceed 70 feet in height, as measured from the level of the Riegelmann Boardwalk;
 - (3) any roof or structural canopy above the open-air auditorium seating area will be removed prior to the month of November and shall remain removed during the entire off-season period between November through April, as well as in advance of severe weather events;
 - (4) the signage plan and parking and loading plan comply with the provisions of paragraphs (c) and (d) of this Section, respectively; and

- the City and applicant will enter into an agreement under which Parcel G will be returned to the City as of the expiration of the term of the special permit in a condition set forth in such agreement appropriate for #use# as a #public park#.
- (b) <u>In granting such permit, the Commission shall find that:</u>
 - (1) such open-air auditorium will not unduly impair the essential character or the future #use# or #development# of the surrounding area, pursuant to the goals and objectives of the #Special Coney Island District# plan;
 - the outdoor lighting for such open-air auditorium is located and arranged so as to minimize any negative effects on nearby #residences# and #community facilities#, and that Proposed Plans include noise attenuation features and measures which serve to reduce the effect of noise from the open-air auditorium on the surrounding area, including nearby #residences# and #community facilities#;
 - (3) the construction of a stage as part of any #building# on Parcel B, for the purpose of accommodating an open-air auditorium #use#, will:
 - (i) enable the stage area to be closed to the outdoor portion of the open-air auditorium during the off-season when the open-air auditorium is not in use, so as to be operated for indoor entertainment #uses# with an eating and drinking establishment or other #use# permitted on Parcel B; and
 - (ii) allow for such #building# to be operated subsequent to the expiration of the special permit for #uses# permitted on Parcel B, such as eating or drinking establishments with entertainment;
 - (4) appropriate visual and pedestrian connections are maintained in the general area of the former street bed from the termination of West 22st Street to the Riegelmann Boardwalk;
 - (5) the portions of the site not dedicated to stage area or event seating are so designed to serve as a full time park-like resource for the public, and the portions of the site designed for open-air auditorium #use# serve as a high-quality open space resource when not in auditorium use;

- (6) any roof or structural canopy above the open-air auditorium seating area will be visually unobtrusive, and maximize openness and visibility between the site and the Riegelmann Boardwalk,
- (7) the operations plan, which shall include a protocol for queuing for concert-goers, demonstrates that there would be no interference with the public use and enjoyment of adjacent public facilities; and
- (8) the site plan, signage plan and lighting plan incorporate good design, effectively integrate the site with surrounding streets and the Riegelmann Boardwalk, and are consistent with the purposes of the #Special Coney Island District#.
- (c) The Commission may, through approval of the Proposed Plans, permit #signs# notwithstanding the applicable #sign# regulations, except that #flashing signs# shall not be permitted and only #advertising signs# that are oriented toward the interior of the open-air amphitheater and not visible from the Riegelmann Boardwalk or other public area shall be permitted.
 - In order to permit such #signs#, the Commission shall find that proposed signage is appropriate in connection with the permitted open-air auditorium #use#, is not unduly concentrated within one portion of the site, and will not negatively affect the surrounding area.
- (d) The Commission may, through approval of the Proposed Plans, reduce or waive required parking, provided the Commission finds that the open-air auditorium will be adequately served by a combination of surrounding public parking facilities and mass transit. In addition, the Commission shall find that the proposed loading facilities on the site are located so as not to adversely affect the movement of pedestrians or vehicles on the #streets# surrounding the auditorium.

The City Planning Commission may prescribe appropriate conditions and safeguards to minimize adverse effects on the character of the surrounding area. Such conditions and safeguards may include, but are not limited to restrictions on signage or requirements for soundproofing of auditoriums, shielding of floodlights or screening of open #uses#.

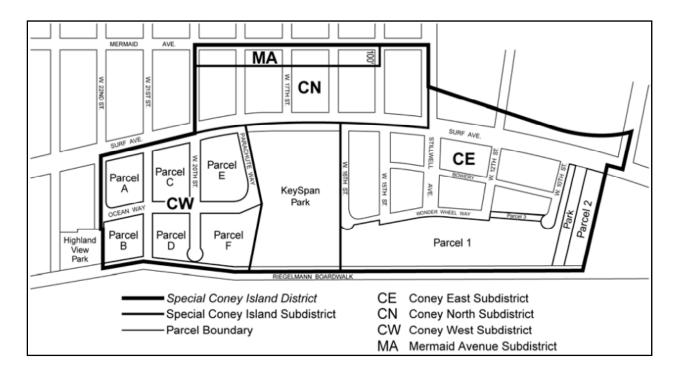
Upon the first issuance of this permit for an open-air auditorium, the effective period of the permit shall be ten years from the date a certificate of occupancy, including a temporary certificate of occupancy, has been issued. To establish the term of years for subsequent

applications for this special permit, the Commission shall, in determining whether the finding of paragraph (b)(1) of this Section is met, take into account the existing character of the surrounding area, as well as #residential# and #community facility development# proposed or under construction on surrounding #blocks#, and shall also consider whether continuation of such auditorium #use# within a proposed term of years would be compatible with or may hinder achievement of the goals and objectives of the #Special Coney Island District# plan. Subsequent applications for this special permit shall be filed no later than one year prior to expiration of the term of the permit then in effect.

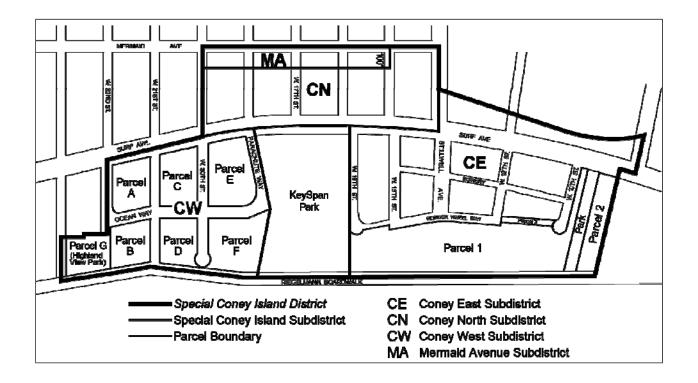
Appendix A Coney Island District Plan

Map 1 - Special Coney Island District and Subdistricts

[MAP TO BE DELETED]



[MAP TO BE INSERTED]



Map 2 - Mandatory Ground Floor Use Requirements

[EXISTING MAP TO BE UPDATED WITH REVISED DISTRICT BOUDARY]

* * *

Map 4 - Street Wall Location

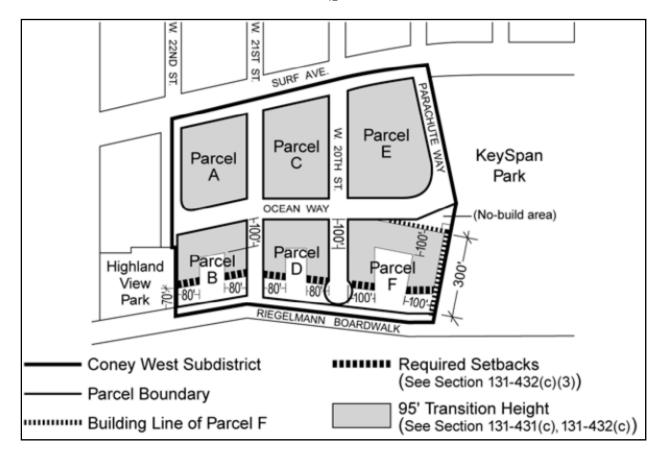
[EXISTING MAP TO BE UPDATED WITH REVISED DISTRICT BOUDARY]

Map 5 - Minimum and Maximum Base Heights

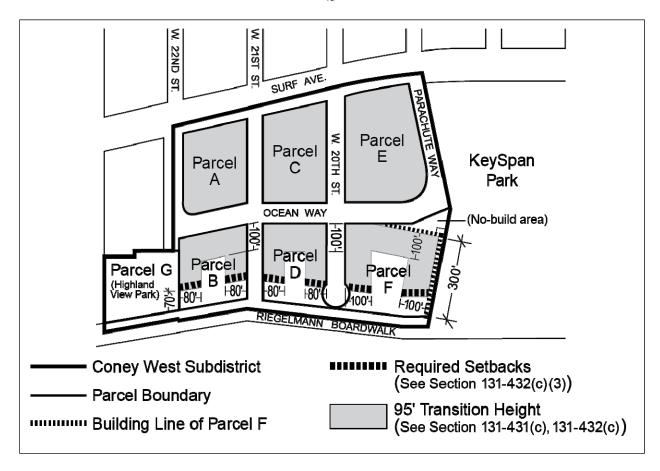
[EXISTING MAP TO BE UPDATED WITH REVISED DISTRICT BOUDARY]

Map 6 - Coney West Subdistrict Transition Heights

[MAP TO BE DELETED]



[MAP TO BE INSERTED]



(On October 9, 2013, Supplemental Cal. No. 2, the Commission scheduled October 23, 2013 for a public hearing which has been duly advertised.)

Close the hearing.

No. 18

CD 13 C 140065 ZMK

PUBLIC HEARING:

IN THE MATTER OF an application submitted by Coney Island Holdings, LLC and the New York City Economic Development Corporation pursuant to Sections 197-c and 201 of the New York City Charter for the amendment of the Zoning Map, Section No. 28d, establishing a Special Coney Island District (CI) bounded by a line perpendicular to the easterly street line of West 23rd

Street distant 245 feet northerly (as measured along the street line) from the point of intersection of the easterly street line of West 23rd Street and northerly boundary line of Riegelmann Boardwalk, a line 110 feet easterly of West 23rd Street, a line 150 feet northerly of former Highland View Avenue* and its easterly prolongation, the easterly street line of former West 22nd Street*, the northerly boundary line of Riegelmann Boardwalk, and West 23rd Street, as shown on a diagram (for illustrative purposes only), dated September 9, 2013.

*Note: Highland View Avenue and a portion of West 22nd Street were approved for demapping under application C 090107 MMK for a change in the City Map.

(On October 9, 2013, Supplemental Cal. No. 3, the Commission scheduled October 23, 2013 for a public hearing which has been duly advertised.)

Close the hearing.

No. 19

CD 13 C 140066 PPK

PUBLIC HEARING:

IN THE MATTER OF an application submitted by the Department of Citywide Administrative Services (DCAS), pursuant to Section 197-c of the New York City Charter, for disposition, by lease agreement, to the New York City Land Development Corporation (NYCLDC) of cityowned property located on Block 7071, Lots 27, 28, 30, 32, 34, 76, 130, 142 and 226, restricted to the conditions pursuant to NYC Zoning Resolution (ZR) Section 131-60 (Special Permit for Auditoriums).

(On October 9, 2013, Supplemental Cal. No. 4, the Commission scheduled October 23, 2013 for a public hearing which has been duly advertised.)

Close the hearing.

No. 20

CD 13 C 140067 PQK

PUBLIC HEARING:

IN THE MATTER OF an application submitted by the Department of Citywide Administrative Services, pursuant to Section 197-c of the New York City Charter, for the acquisition of property generally bounded by West 21st Street, West 22nd Street and the Riegelmann Boardwalk (Block 7071, Lots 27, 28, 30, 32, 34, 76, 130, 226, and 231).

(On October 9, 2013, Supplemental Cal. No. 5, the Commission scheduled October 23, 2013 for a public hearing which has been duly advertised.)

Close the hearing.

NOTICE

On Wednesday, October 23, 2013 at 10:00 A.M., in Spector Hall, at the Department of City Planning, 22 Reade Street, in Lower Manhattan, a public hearing is being held by the City Planning Commission in conjunction with the above ULURP hearing to receive comments related to a Draft Environmental Impact Statement (DEIS) concerning a special permit, zoning map and text amendments and acquisition and disposition of city owned property for the Seaside Park and Community Arts Center in Brooklyn, Community District 13. The actions would facilitate an approximately 5,099 seat capacity amphitheater along the Coney Island Boardwalk. The application also includes the acquisition of property by the City (Block 7071, Lots 27, 28, 30, 32, 34, 76, 130, 226 and 231) and disposition of Cityowned properties (Block 7170, Lots 27, 28, 30, 32, 34, 76, 130, 142, 226 and 231).

Comments are requested on the DEIS and will be accepted until Monday, November 4, 2013. The lead agency is the Office of the Deputy Mayor for Economic Development. This hearing is being held pursuant to the State Environmental Quality Review Act (SEQRA) and City Environmental Quality Review (CEQR), CEQR No. 13DME014K.

IV. CITY PLANNING COMMISSION 2013 SCHEDULE OF MEETINGS

	SUN	MON	TUE	WED	THU	FRI	SAT		SUN	MON	TUE	WED	THU	FRI	SAT
ANUARY			New Year's Day	2	3	4	5			1	2	3	4 Independence Day	5	6
	6	7 REVIEW SESSION	8	CPC 9 PUBLIC MEETING	10	11	12		7	8 REVIEW SESSION	9 Ramadan	CPC 10 PUBLIC MEETING	11	12	13
	13	14	15	16	17	18	19	JLY	14	15	16	17	18	19	20
Z	20	Martin 21	22 REVIEW	CPC 23 PUBLIC MEETING	24	25	26		21	22 REVIEW SESSION	23	CPC 24 PUBLIC MEETING	25	26	27
	27	King, jr. Day 28	SESSION 29	30	31				28	29	30	31			
Н						1	2						1	2	3
≿	3	4 REVIEW	5	CPC 6	7	8	9		4	DEVIEW 5	6	PURIC	8	9	10
JAF	10	SESSION 11	. 12	MEETING 13	14	15	16	US	11	REVIEW SESSION 12	13	MEETING 14	15	16	17
FEBRUARY	17	Chinese New Year	19	Ash Wednesday CPC 20 PUBLIC	21	22	23	<u>UG</u>	18	19	20	CPC 21 PUBLIC	22	23	24
E	24	Presidents' Day	REVIEW SESSION 26	MEETING 27	28	WashIngton's Birthday		<	25	REVIEW SESSION 26	27	MEETING 28	29	30	31
Н						1	2	┝	1	2	3	4	5	6	7
П	3	4	5	сес б	7	8	9	2	8	Labor Day	10		Rosh Hashanah	13	14
CH		REVIEW SESSION		PUBLIC MEETING				<u>ABE</u>		REVIEW SESSION		CPC 11 PUBLIC MEETING		1557	
MARCH	10	11	12	13	14	15	16	EPTEMBER	15	16	17	18	19	20	21
S	17 St.Patrick's Day		19	CPC 20 PUBLIC MEETING	21	22	23	<u>SEP</u>	22	REVIEW SESSION	24	CPC 25 PUBLIC MEETING	26	27	28
Ш	Palm24 Sunday	25	26 Passover	27	28	29 Good Friday	30	0,	29	30					
П		1	2	3	4	5	6				1	2	3	4	5
	7	REVIEW SESSION	9	CPC 10 PUBLIC MEETING	11	12	13	ER	6	7 REVIEW SESSION	8	CPC 9 PUBLIC MEETING	10	11	12
APRII	14	15	16	17	18	19	20	OBI	13	14 Columbus Day	15	16	17	18	19
¥	21	22 REVIEW SESSION	23	CPC 24 PUBLIC MEETING	25	26	27	Σ	20	21 REVIEW SESSION	22	CPC 23 PUBLIC MEETING	24	25	26
П	28	29	30	MEETING					27	28	29	30	31		
Н				1	2	3	4							1	2
П	5	6 REVIEW SESSION	7	CPC 8 PUBLIC MEETING	9	10	11	3ER	3	4 REVIEW SESSION	5 Election	CPC 6 PUBLIC MEETING	7	8	9
MAY	12	SESSION 13	14	MEETING 15	16	17	18	OVEMBER	10	SESSION 11 Veterans'	12	MEETING 13	14	15	16
S	19	20 REVIEW SESSION	21	CPC 22 PUBLIC MEETING	23	24	25		17	Day 18	19	CPC 20 PUBLIC MEETING	21	22	23
П	26	27	28	MEETING 29	30	31		Ž	24	REVIEW SESSION 25	26	MEETING 27	28 Thanksgiving	29	30
Н		Memorial Day Observed					1	⊢	1	REVIEW 2	3	срс 4	Hanukkah	6	7
П	2	3	4	cec 5	6	7	8	2	8	REVIEW SESSION 9	10	CPC 4 PUBLIC MEETING	12	13	14
Z	9	REVIEW SESSION	11	CPC 5 PUBLIC MEETING 12	13	14	15	ECEMBER	15	16	, ,,,,,,,		19	20	21
5								EN		REVIEW SESSION		CPC 18 PUBLIC MEETING			
	16	17 REVIEW SESSION		CPC 19 PUBLIC MEETING	20	21	22	DEC	22	23	24	25 Christmas	26 Kwanzaa	27	28
	30 23	24	25	26	27	28	29		29	30	31				

Review Sessions are held in Spector Hall at 22 Reade Street starting at 1:00 PM **Public Meetings** are held in Spector Hall at 22 Reade Street starting at 10:00 AM

V. CITY PLANNING COMMISSION 2014 SCHEDULE OF MEETINGS

	SUN	MON	TUE	WED	THU	FRI	SAT		SUN	MON	TUE	WED	THU	FRI	SAT
٧	SUN	MUN	TUE	I I	2	3	3A1 4	┝	SUN	MUN	102	2	3	4	5
	5	. 6	7	Day	9	10	11		-	7	8	orc 9	10	Say II	12
ARY	12	species species 13	14	PUinuc 8 waterNo	16	17	18	ĭ	13	geview 7 sistation		orc 9 rtimisc injernisc 16	17	18	19
ANUA															
¥	19	Harrian 20 Ludwer Einglich Der		eye 22 PUBLIC Marrins	23	24	25		20	21 sp/grv sprzion	22	OPC 23 PUBLIST HUBITING	24	25	26
П	26	27	28	29	30	Others New Year			27 Esmedian Broke	28	29	30	31		
П							1							- 1	2
⋩	2	spylps 3	4	dyc 5 ptimic reference		7	8	TSC	3	SEVIEW	5	CPC () PÜBÜK HIBTING	7	8	9
Υ	9	specion 10	11	12	13	14	15		10	ajanjos 11	12		14	15	16
FEBRU	16	. 17	18	cyc 19 FURNIC	20	21	. 22	AUG	17	18	19	orc 20 rumus reperties	21	22	23
۳	23	Presidents Day 24	SHEEDIN	WITTING	27	28	Elekan'		24	SPASSON 25	26		28	29	30
Н			_				1	⊢	31	1	-	or 2	4	5	0
П			Ĺ.,	M-45	_			~	<u> </u>	Day'	SINSPI SPESSON				
핅	2	SELECTION		MALIES OCHINIC MINIMA		7	8	BER	_ 7	8	9	10	"	12	13
MARCH	9	10	п	12	13	14	15	SEPTEM	14	15 gavtes alazion	10	OPC 17 PUBLIC HUBITING	18	19	20
Š	16	Series 17 grains applies	18	oc 19	20	21	22	EPI	21	22	23	24	25 Sauch	26	27
П	30 23	Ž	25	26	27	28	29	S	28	29 seview section	30				
Н	30	SORGE S	1	orc 2 ptimus nominis	3	4	5			Jana Son		orc 1 PURISC HOMENING	2	3	4 Tem Oppor
Ш	0	7	8	9	10	11	12	ER	5	6	7	8	9	10	11
PRIL	raln ¹³	14	15	16	17	oced ¹⁸	19	TOBE	12	I3 Carlamban Carl	14	15	16	17	18
Ā	zunday 20	PREZIONET 21	22	orc 23 PUBLIS HUMBINS	24	mday 25	26	OCT	19	20	21	cyc 22 PUnusc Hamming	23	24	25
П	27	prieston Session 28	29	Homes 30				l lo	26	sprips specient 27	28		30	31	
Н			_		-	2	3	⊢							1
П	4	5		ox 7	8	9	10	8	2	pp/pp/	4	arc 5		7	8
IJ	11	poview section 12	13	ov 7 CARNS	15		17	MB	9	SECTION	Beston Day	orc 5 Plinus Heliminis 12	13	14	15
MAY								VE)			OW.				
^	18	poview position	20	ove 21 Plinac Mimba	22	23	24	VOVEMBER	16	17 sevens sharlon	18	oc 19 Plinaci Hammin	20	21	22
Ш	25	26 Observed	27	28	29	30	31	-	30 23	24	25	26	27	28	29
П	1	2	3	4	5	6	7			gavigev Sjession	2	cyc 3 Plinuc Wyminio	4	5	6
	8	enter minor	10	orc 11 PURUS MATERIA	12	13	14	ER	7	_	9	10	11	12	13
ž	15	10	17	18	19	20	21	MBER	14	15 sprips springs	10	orc 17 ptimic squares	18	19	20
2	22	23	24	SIX 25 PUBLIE MIRTING	26	27	28	E.	21	ZBIZZHON ZZ	23	24	25	26	27
	29	BENTEN SECTION 30		MAINTING			Remaden Begins	E	28	29	30	31	Children	Begins	
Ш															

Review Sessions are held in Spector Hall at 22 Reade Street starting at 1:00 PM Public Meetings are held in Spector Hall at 22 Reade Street starting at 10:00 AM