CITY PLANNING COMMISSION DISPOSITION SHEET

PUBLIC MEETING:
WEDNESDAY, AUGUST 24, 2016
10:00 A.M. SPECTOR HALL
22 READE STREET, NEW YORK, NY 10007
CAL CD

Yvette V. Gruel, Calendar Officer 120 Broadway, 30th Floor New York, New York 10271 (212) 720-3370

CAL NO.	ULURP NO.	CD NO.	PROJECT NAME					C.P.C. ACTION										
1	C 160332 ZMX	11			1614 W	ILLIAI	ISBRI	DGE I	ROAD				Scheduled to be Heard 9/7/16					
2	C 150312 ZMX	4	CONCOURSE VILLAGE WEST REZONING							"	"							
3	N 150313 ZRX	4		п						"	"							
4	C 160365 ZMX	6			193	2 BRY	ANT A	VENL	JE						"	"		
5	N 160366 ZRX	6				"	"						11 11					
6	C 160367 ZSX	6				"	"								"	"		
7	C 160368 ZSX	6				"	"						п п					
8	N 160254 ZRM	4, 5	THEA	TER	SUBDI	STRIC	T FUN	D TEX	(T AMI	ENDM	ENT		п п					
9	N 160254(A)ZRM	4, 5				"	"						" "					
10	C 160306 ZMQ	12		ME	RRICK	BOU	_EVAF	D RE	ZONIN	IG					"	"		
11	C 160219 ZMQ	14	RO	ROCKAWAY BEACH BOULEVARD REZONING					Favorable Report Adopted									
12	N 160220 ZRQ	14		п п							"	"						
13	N 170019 PXQ	9	QUEENS DISTRICT ATTORNEY OFFICE SPACE								"	"						
14	N 160004 ZAR	1	PAVILION HILL TERRACE						Authorization Approved									
15	N 160370 RCR	3	DOWNES AVENUE						Certification Approved									
16	N 160377 ZRK	10	BROOKLYN COMMUNITY BOARD 10 TEXT AMENDMENT						Hearing Closed									
17 N 170027 PXX 5 ADMINISTRA				ATION FOR CHILDREN'S SERVICES OFFICE SPACE							11 11							
COMMISSION ATTENDANCE: Present (P) Absent (A)					MISSIC or - Y					- AB	Recu	se - R						
Calendar Numb			ers:	11	12	13	14	15	S1									
Carl Weisbrod, Chairman			Р	Υ	Υ	Υ	Υ	Υ	Υ									
	J. Knuckles, Esq., V	ice Chai	rman	Α														
Rayann				Р	Υ	Υ	Υ	Υ	Υ	Υ								
	Cantor, P.E.			Р	Υ	Υ	Υ	Y	Υ	Υ								
	. Cerullo, III			Α														
	R. De La Uz			Р	Υ	Υ	Υ	Y	Υ	Υ								
l -	I. Douek			Р	Υ	Υ	Υ	Υ	Υ	Υ								
	W. Eaddy			Р	Υ	Υ	Υ	Υ	Υ	Υ							<u> </u>	
Cheryl Cohen Effron			Р	Υ	Υ	Υ	Υ	Υ	Υ							<u> </u>	igsquare	
Hope Knight Anna Hayes Levin			Р	Υ	Υ	Υ	Υ	Υ	Υ							<u> </u>		
				Α													 	$\perp \parallel$
	Orlando Marin Larisa Ortiz, Commissioners			Р	Υ	Υ	Υ	Y	Υ	Υ							<u> </u>	$+-\parallel$
Laitsa Ottiz, Commissioners				Р	Y	Y	Υ	Y	Y	Y							<u> </u>	

MEETING ADJOURNED AT: 5:20 P.M.

CITY PLANNING COMMISSION DISPOSITION SHEET

PUBLIC MEETING:
WEDNESDAY, AUGUST 24, 2016
10:00 A.M. SPECTOR HALL
22 READE STREET, NEW YORK, NY 10007

Yvette V. Gruel, Calendar Officer 120 Broadway, 30th Floor New York, New York 10271 (212) 720-3370

22 READE STREET, NEW YORK, NY 10007					(212) 720-3370													
CAL NO.	ULURP NO.	CD NO.	PROJECT NAME						C.P.C. ACTION									
18	C 160033 ZMQ	14	SEAGIRT BOULEVARD REZONINGS					Hearing Closed										
19	C 160351 ZMQ	14	ппп								"	"						
20	C 160194 ZMM	11		196	8 SEC	COND	AVEN	JE RE	ZONII	NG					ıı .	"		
21	C 160213 ZSM	8				0 MAD									ıı .	"		
22	N 160308 ZRM	2	550 WASHINGTON STREET/SPECIAL HUDSON RIVER PARK DISTRICT							ıı .	"							
23	C 160309 ZMM	2		п						п п								
24	C 160310 ZSM	2				"	'	•					11 11					
25	C 160311 ZSM	2		п п					" "									
26	C 160312 ZSM	2	п					п п										
27	C 160313 ZSM Supplemental Calendar	2	п						пп									
S1	Proposed Rules	CW	WATERFRONT REVITALIZATION PROGRAM (WRP) RULES					Adopted										
COMMIS	SION ATTENDANCE		Present (P) Absent (A)			MISSIC vor - Y					- AB	Recu	ıse - R	1				
		С	alendar Numbe	rs:														
	sbrod, Chairman	" Ol - '																
Rayann	J. Knuckles, Esq., V	ice Chai	rman															
	Cantor, P.E.																	
	. Cerullo, III																	
	R. De La Uz																	
Joseph I. Douek																		
Richard	W. Eaddy																	
Cheryl C	ohen Effron																	
Hope Kn	_																	
Anna Hayes Levin																		
Orlando Marin																		
Larisa O	rtiz, Commissioners																	

MEETING ADJOURNED AT:

COMPREHENSIVE CITY PLANNING CALENDAR

of

The City of New York

CITY PLANNING COMMISSION

WEDNESDAY, AUGUST 24, 2016

MEETING AT 10:00A.M. AT SPECTOR HALL
22 READE STREET
NEW YORK, NEW YORK



Bill de Blasio, Mayor City of New York

[No. 16]

Prepared by Yvette V. Gruel, Calendar Officer

To view the Planning Commission Calendar and/or the Zoning Resolution on the Internet, visit the Department of City Planning (DCP) home page at:

nyc.gov/planning

CITY PLANNING COMMISSION

GENERAL RULES OF PROCEDURE AS PERTAINING TO PUBLIC MEETINGS

- 1. A quorum shall consist of seven members.
- 2. Final action by the Commission shall be by the affirmative vote of not less than seven members.
- 3. Except by unanimous consent, matters upon which public hearing are required by law shall lie over until the next meeting following the public hearing.
- 4. Matters not on the calendar may be considered by unanimous consent.

NOTE - Matters scheduled for public hearing by the City Planning Commission usually appear in three calendars: in Section I, (Scheduling Dates for Future Public Hearings), in Section II, (Reports), and in Section III, (Public Hearings). Matters scheduled for public hearing by Community Boards appear in a separate calendar available in the Calendar Information Office.

NOTICE--CALENDARS: City Planning Commission calendars and disposition sheets are now available on the Department of City Planning's web site (www.nyc.gov/planning).

If you wish to be notified of the web site availability of calendars and disposition sheets, please send your name, organization and E-mail address to the address listed below.

City Planning Commission Calendar Information Office 120 Broadway – 31st Floor New York, New York 10271

For Additional Calendar Information: call (212) 720-3370.

CITY PLANNING COMMISSION

120 Broadway, 31st Floor, New York, N.Y. 10271

CARL WEISBROD, Chairman
KENNETH J. KNUCKLES, Esq., Vice Chairman
RAYANN BESSER
IRWIN G. CANTOR, P.E.
ALFRED C. CERULLO, III
MICHELLE R. DE LA UZ
JOSEPH I. DOUEK
RICHARD W. EADDY
CHERYL COHEN EFFRON
HOPE KNIGHT
ANNA HAYES LEVIN
ORLANDO MARIN
LARISA ORTIZ, Commissioners

YVETTE V. GRUEL, Calendar Officer

The regular public meetings of the Commission shall be held twice monthly on Wednesday at 10:00 a.m. in Spector Hall, 22 Reade Street, Manhattan, unless otherwise ordered.

TABLE OF CONTENTS

WEDNESDAY AUGUST 24, 2016

Roll Call	
I. Matters to Be Scheduled for Public Hearing on September 7, 2016	•••••
II. Reports	23
III. Public Hearings	28
IV. Schedule of Meetings: January 1, 2016 – December 31, 2016	45

Community Board Public Hearing Notices are available in the Calendar Information Office, 31st Floor, 120 Broadway, New York, N.Y. 10271

The next regular public meeting of the City Planning Commission is scheduled for September 7, 2016.

GENERAL INFORMATION

HOW TO PARTICIPATE:

Signing up to speak: Anyone wishing to speak on the items listed under "Public Hearings" in this Calendar, is requested to fill out a speaker's slip available at the staff desk outside the hearing chambers on the day of the hearing. Public officials will be given speaking priority. Unlike previous hearings where the proceedings alternate every 30 minutes between those speaking in support of a proposal and those speaking in opposition, the first five speakers in favor will be heard and given the opportunity to conclude their testimony before the next five speakers in opposition are heard. The hearing will proceed in this manner until all speakers present have had an opportunity to be heard. Staff will also periodically post updates on the status of the order of speakers on the Department's website (Commission Calendar - New York City Department of City Planning) and on Twitter, (twitter.com/NYCPlanning).

Length of Testimony: In order to give others an opportunity to speak, all speakers are asked to limit their remarks to three minutes.

Written Comments: If you intend to submit a written statement and/or other documents please submit 20 sets of each.

Anyone wishing to present facts or to inform the Commission of their view on an item in this calendar, but who cannot or does not wish to speak at the public hearing, may fill out the form below and return it to the desk outside the hearing chambers, or mail their written comments to:

CITY PLANNING COMMISSION Calendar Information Office – 31st Floor 120 Broadway, New York, N.Y. 10271

Subject			_
Date of Hearing _	Calendar	No	
Borough	ULURP No.:	CD No.:	
Position:	Opposed		
	In Favor		
Comments:			
			_
			_
			_
Name:			_
Organization (if any	v)		

AUGUST 24, 2016

I. PUBLIC HEARING OF THE FOLLOWING MATTERS TO BE SCHEDULED FOR WEDNESDAY, SEPTEMBER 7, 2016 STARTING AT 10:00 A. M. AT SPECTOR HALL 22 READE STREET NEW YORK, NEW YORK

BOROUGH OF THE BRONX

No. 1

1614 WILLIAMSBRIDGE ROAD

CD 11 C 160332 ZMX

IN THE MATTER OF an application submitted by Dominick Calderoni, Fred T. Santucci, Jr. & Jeffrey D. Klein pursuant to Section 197-c and 201 of the New York City Charter for the amendment of the Zoning Map, Section No. 4b:

- 1. establishing within an existing R4 District a C2-2 District bounded by Pierce Avenue, a line 150 feet southwesterly of Yates Avenue, a line 75 feet southeasterly of Pierce Avenue, Williamsbridge Road, a line 50 feet southeasterly of Pierce Avenue, and a line 50 feet northeasterly of Tomlinson Avenue; and
- 2. establishing within an existing R4A District a C2-2 District bounded by a line 100 feet northwesterly of Pierce Avenue, Williamsbridge Road, a line 225 feet northwesterly of Pierce Avenue, a line 110 feet southwesterly of Yates Avenue, Pierce Avenue, and a line 50 feet northeasterly of Tomlinson Avenue;

as shown on a diagram (for illustrative purposes only) dated May 23, 2016.

Resolution for adoption scheduling September 7, 2016 for a public hearing.

Nos. 2 & 3

CONCOURSE VILLAGE WEST REZONING

No. 2

CD 4 C 150312 ZMX

IN THE MATTER OF an application submitted by Upper Manhattan Development Corporation, pursuant to Section 197-c and 201 of the New York City Charter for the amendment of the Zoning Map, Section No. 6a:

- changing from a C8-3 District to an R7D District property bounded by a line 100 feet northwesterly of Concourse Village West, East 156th Street, Concourse Village West, East 153rd Street, the centerline of the easterly portion of Grand Concourse, and a line 525 feet southwesterly of East 156th Street;
- 2. changing from a C8-3 District to an R8 District property bounded by the centerline of the easterly portion of Grand Concourse, a line 450 feet southwesterly of East 156th Street, a line 100 feet northwesterly of Concourse Village West, and a line 525 feet southwesterly of East 156th Street; and
- 3. establishing within the proposed R7D District a C1-4 District bounded by a line 100 feet northwesterly of Concourse Village West, East 156th Street, Concourse Village West, and a line 200 feet southwesterly of East 156th Street:

as shown on a diagram (for illustrative purposes only) dated May 23, 2016.

Resolution for adoption scheduling September 7, 2016 for a public hearing.

No. 3

CD 4 N 150313 ZRX

IN THE MATTER OF an application submitted by Upper Manhattan Development Corporation, pursuant to Section 201 of the New York City Charter, for an amendment of the Zoning Resolution of the City of New York, modifying Appendix F for the purpose of establishing a Mandatory Inclusionary Housing area.

Matter in <u>underline</u> is new, to be added;

Matter in strikeout is to be deleted;

Matter within # # is defined in Section 12-10;

* * indicates where unchanged text appears in the Zoning Resolution

* * *

APPENDIX F Inclusionary Housing Designated Areas and Mandatory Inclusionary Housing Areas

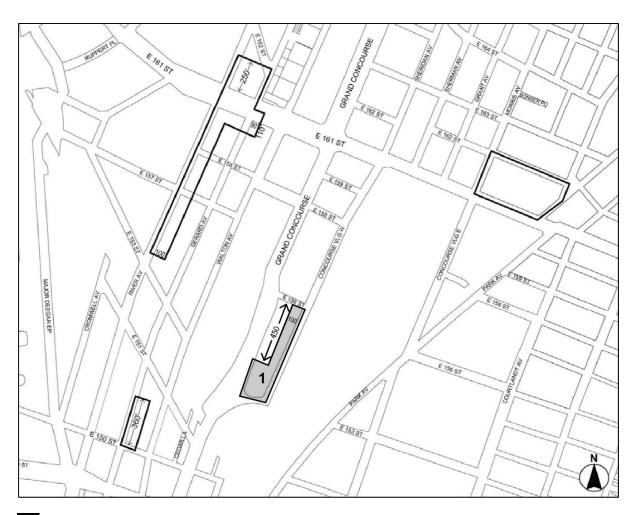
* * *

THE BRONX

The Bronx Community District 4

In the R7A, <u>R7D, R8,</u> R8A and R9D Districts within the areas shown on the following Map 1:

[PROPOSED MAP]



Inclusionary Housing designated area

Mandatory Inclusionary Housing area see Section 23-154(d)(3)

Area **1** [date of adoption] — MIH Program Option 2

Portion of Community District 4, The Bronx

* * *

Resolution for adoption scheduling September 7, 2016 for a public hearing.

Nos. 4-7

1932 BRYANT AVENUE

No. 4

CD 6 C 160365 ZMX

IN THE MATTER OF an application submitted by Second Farms Neighborhood, HFDC pursuant to Section 197-c and 201 of the New York City Charter for the amendment of the Zoning Map, Section No. 3d:

- 1. changing from an R7-1 District to an R8 District property bounded by Bryant Avenue, a line 80 feet southwesterly of East Tremont Avenue, a line perpendicular to the southwesterly street line of East Tremont Avenue distant 125 feet northwesterly (as measured along the street line) from the point of intersection of the southwesterly street line of East Tremont Avenue and the northwesterly street line of Boston Road, East Tremont Avenue, and Boston Road.
- 2. establishing within the proposed R8 District a C2-4 District bounded by a line 100 feet northwesterly of Boston Road, a line 80 feet southwesterly of East Tremont Avenue, a line perpendicular to the southwesterly street line of East Tremont Avenue distant 125 feet northwesterly (as measured along the street line) from the point of intersection of the southwesterly street line of East Tremont Avenue and the northwesterly street line of Boston Road, East Tremont Avenue, Boston Road, and Bryant Avenue;

as shown on a diagram (for illustrative purposes only) dated June 6, 2016.

Resolution for adoption scheduling September 7, 2016 for a public hearing.

No. 5

CD 6 N 160366 ZRX

IN THE MATTER OF an application submitted by the Second Farms Neighborhood HDFC, pursuant to Section 201 of the New York City Charter, for an amendment of the Zoning Resolution of the City of New York, modifying Appendix F for the purpose of establishing a Mandatory Inclusionary Housing area.

Matter in <u>underline</u> is new, to be added;

Matter in strikeout is to be deleted;

Matter within # # is defined in Section 12-10;

* * indicates where unchanged text appears in the Zoning Resolution

* * *

APPENDIX F

Inclusionary Housing Designated Areas and Mandatory Inclusionary Housing Areas

* * *

THE BRONX

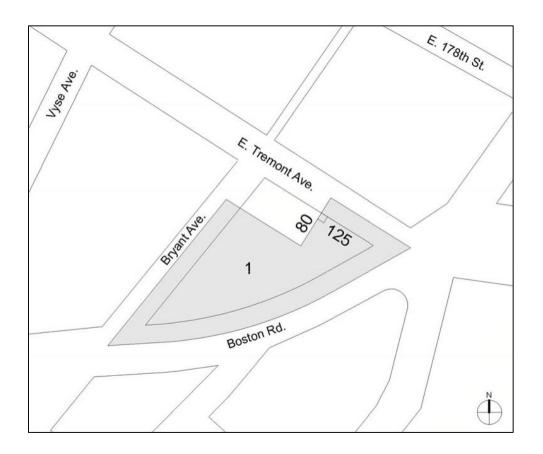
* * *

Bronx Community District 6

In the R7A, R7D, R7X, R8, R8A and R8X Districts within the areas shown on the following Maps 1, 2, 3, 4, and 5 and 6:

Map 6 – [date of adoption]

[PROPOSED MAP]



Mandatory Inclusionary Housing area see Section 23-154(d)(3)

Area 1 [date of adoption] — MIH Program Option 1 and Option 2

Portion of Community District 6, The Bronx

* * *

Resolution for adoption scheduling September 7, 2016 for a public hearing.

No. 6

CD 6

IN THE MATTER OF an application submitted by Second Farms Neighborhood, HFDC pursuant to Sections 197-c and 201 of the New York City Charter for the grant of a special permit pursuant to Section 74-532 of the Zoning Resolution to waive the required off-street parking spaces for the existing developments on zoning lots Parcel 6 (Block 3131, Lot 20), Parcel 7 (Block 3136, Lot 1) and Parcel 8a (Block 3130, Lot 20), in connection with a proposed mixed-use development on property located at 1932 Bryant Avenue (Block 3005, Lot 65), in an R8* and R8/C2-4* Districts, within the Transit Zone, in an existing Large-Scale Residential Development generally bounded by Bryant Avenue, a line approximately 80 feet southwesterly of East Tremont Avenue, a line approximately 135 feet southeasterly of Bryant Avenue, East 178th Street, a line approximately 260 feet southeasterly of Vyse Avenue, East 178th Street, a line approximately 270 feet southeasterly of Vyse Avenue, East 179th Street, and Boston Road (Block 3005 Lot 65, Block 3130 Lot 20, Block 3130 Lot 100, Block 3131 Lot 20, Block 3136 Lot 1, and Block 3136 Lot 101),) in R7-1, R8* and R8/C2-4* Districts.

*Note: The site is proposed to be rezoned by changing an existing R7-1 to R8 and R8/C2-4 Districts under a concurrent related application (C 160365 ZMX).

Plans for this proposal are on file with the City Planning Commission and 120 Broadway, 31st Floor, New York, N.Y. 10271-0001.

Resolution for adoption scheduling September 7, 2016 for a public hearing.

No. 7

CD 6 C 160368 ZSX

IN THE MATTER OF an application submitted by Second Farms Neighborhood, HFDC pursuant to Sections 197-c and 201 of the New York City Charter for the grant of a special permit pursuant to the following sections of the Zoning Resolution:

- 1. 78-312(c) to modify the rear yard requirements of Section 23-47 (Minimum Required Rear Yards), to allow minor variations in required rear yards on the periphery: and
- 2. 78-312(d) to modify height and setback requirements of Section 23-64 (Basic Height and Setback Requirements) to allow minor variations in the front height and setback regulations on the periphery;

of a proposed mixed-use development on property located at 1932 Bryant Avenue (Block 3005, Lot 65), in R8* and R8/C2-4* Districts, within an existing Large-Scale Residential Development generally bounded by Bryant Avenue, a line approximately 80 feet southwesterly of East Tremont Avenue, a line approximately 135 feet southeasterly of Bryant Avenue, East Tremont Avenue, a line approximately 260 feet southeasterly of Vyse Avenue, East 178th Street, a line approximately 270 feet southeasterly of Vyse Avenue, East 179th Street, and Boston Road (Block 3005 Lot 65, Block 3130 Lot 20, Block 3130 Lot 100, Block 3131 Lot 20, Block 3136 Lot 1, and Block 3136 Lot 101),) in R7-1, R8* and R8/C2-4* Districts.

*Note: The site is proposed to be rezoned by changing an existing R7-1 to R8 and R8/C2-4 Districts under a concurrent related application (C 160365 ZMX).

Plans for this proposal are on file with the City Planning Commission and 120 Broadway, 31st Floor, New York, N.Y. 10271-0001.

Resolution for adoption scheduling September 7, 2016 for a public hearing.

BOROUGH OF MANHATTAN

Nos. 8 & 9

THEATER SUBDISTRICT FUND TEXT AMENDMENT

No. 8

CD 4, 5 N 160254 ZRM

IN THE MATTER OF an application submitted by the Department of City Planning, pursuant to Section 201 of the New York City Charter, for an amendment of the Zoning Resolution of the City of New York, concerning Article 8, Chapter 1 (Special Midtown District), to modify the regulations governing the transfer of development rights from listed theaters.

Matter in <u>underline</u> is new, to be added; Matter in <u>strikeout</u> is to be deleted; Matter within # # is defined in Section 12-10; * * * indicates where unchanged text appears in the Zoning Resolution

Article VIII - Special Purpose Districts

Chapter 1 Special Midtown District

* * *

81-70 SPECIAL REGULATIONS FOR THEATER SUBDISTRICT

* * *

81-744

Transfer of development rights from listed theaters

For the purposes of the Theater Subdistrict:

A "listed theater" shall mean a theater designated as listed pursuant to Section 81-742 (Listed theaters).

A "granting site" shall mean either a #zoning lot# or that portion of a #zoning lot# occupied by a "listed theater" and comprised of those block and lot numbers specified for such theater pursuant to the table in Section 81-742, as such block and lots existed on January 12, 1998. However, a "granting site" shall not include any #zoning lot# occupied by a "listed theater" located within the geographical area covered by the 42nd Street Development Land Use Improvement Project, adopted by the New York State Urban Development Project in 1984, as such Project has and may be subsequently amended.

A "receiving site" shall mean a #zoning lot# or the portion of a #zoning lot# located within the Theater Subdistrict to which development rights of the "granting site" are transferred. However, no portion of a "receiving site" shall be located within the 42nd Street Development Project Area. In addition, for #zoning lots# containing "listed theaters," that portion of the #zoning lot# occupied by the "listed theater" and comprised of the block and lot numbers specified for such theater, pursuant to the table in Section 81-742, shall not be included in the "receiving site."

Any "receiving site" divided by a district boundary or Theater Subdistrict Core boundary may locate #bulk# in accordance with the provisions of Section 81-746 (Additional provisions for zoning lots divided by district or subdistrict core boundaries).

The "floor price" is a value per square foot of transferable development rights in the Theater Subdistrict, which shall provide a basis for establishing a minimum contribution to the Theater Subdistrict Fund established pursuant to paragraph (i) of Section 81-741 (General provisions), as provided in this Section. When establishing or adjusting the "floor price", the City Planning Commission shall consider an appraisal study conducted by qualified professionals utilizing industry best practices. The City Planning Commission shall, by rule, review and adjust this amount pursuant to the City Administrative Procedure Act no more than once every three years and no less than once every five years.

(a) Transfer of development rights by certification

The <u>Chairperson of the</u> City Planning Commission shall allow, by certification, a transfer of development rights from a "granting site" to a "receiving site," except that any "granting site," or portion thereof, located outside the Theater Subdistrict, may not transfer development rights to any portion of a "receiving site" within the Special Clinton District, provided that:

- (1) the maximum amount of #floor area# transferred from a "granting site" is the basic maximum #floor area ratio# established pursuant to Sections 81-211 (Maximum floor area ratio for non-residential or mixed buildings) or 81-213 (Special provisions for transfer of development rights from listed theaters within the Special Clinton District), as applicable, for such "granting site" as if it were undeveloped, less the total #floor area# of all existing #buildings# or portions of #buildings# on the "granting site" and #floor area# attributed to the "granting site" that has been previously used or transferred;
- (2) each transfer, once completed, irrevocably reduces the amount of #floor area# that may be #developed# or #enlarged# on the #zoning lot# containing the "granting site" by the amount of #floor area# transferred;
- (3) the maximum amount of #floor area# transferred to a "receiving site" shall not exceed the basic maximum #floor area ratio# established pursuant to Section 81-211 for such "receiving site" by more than 20 percent;
- (4) the provisions of Section 81-743 (Required assurances for continuance of legitimate theater use) are met; and
- appropriate legal documents are executed <u>and recorded and that, thereafter, and prior to certification, ensuring that</u> a contribution in an amount equal to ten dollars* per square foot of transferred #floor area# be deposited in the Theater Subdistrict Fund established pursuant to paragraph (i) of Section 81-741 (General provisions) at the earlier of either the time of closing on the transfer of development rights pursuant to this Section or the filing for any building permit for any #development# or #enlargement# that anticipates using such development rights. Such contribution shall be equal to the greater of:
 - (i) twenty percent of the sales price of the transferred #floor area#; or
 - (ii) an amount equal to 20 percent of the "floor price" multiplied by the amount of transferred #floor area#.

The City Planning Commission shall review such amount no more than once every three years and no less than once every five years and shall adjust the amount to reflect any change in assessed value of all properties on #zoning lots# wholly within the Theater Subdistrict.

(b) Transfer of development rights by authorization

The City Planning Commission shall allow, by authorization, an additional transfer of development rights beyond the amount of #floor area# transfer permitted by certification in paragraph (a) of this Section from a "granting site" to any portion of a "receiving site" located within the Eighth Avenue Corridor, except that any "granting site," or portion thereof, located outside the Theater Subdistrict may not transfer development rights to any portion of a "receiving site" within the Special Clinton District, subject to the following conditions:

- (1) the maximum amount of such additional #floor area# transfer to that portion of a "receiving site" located within such Corridor shall not exceed the maximum total #floor area ratio# with as-of-right #floor area# allowances in the Theater Subdistrict set forth in Section 81-211 by more than 20 percent; and
- (2) such transfer complies with the conditions and limitations set forth for the transfer of development rights in paragraph (a) of this Section.

In order to grant such authorization, the City Planning Commission shall find that such #development# or #enlargement#:

- (i) relates harmoniously to all structures and #open space# in its vicinity in terms of scale, location and access to light and air in the area; and
- (ii) serves to enhance or reinforce the general purposes of the Theater Subdistrict.

Any application pursuant to paragraphs (a) and/or (b) of this Section shall be referred to the affected Community Board, the local Council Member and the Borough President of Manhattan. The <u>Chairperson of the City Planning</u> Commission shall not grant any such certification or authorization prior to sixty days after such referral and sixty days after the date any reports required to be submitted to the Landmarks Preservation Commission pursuant to Section 81-743, paragraph (b), or the Theater Subdistrict Council pursuant to Section 81-71 (General Provisions) have been so submitted.

(c) Requirements for Application

An application filed with the Chairperson of the City Planning Commission for the transfer of development rights by certification pursuant to paragraph (a) of this Section, or with the City Planning Commission for the transfer of development rights by authorization pursuant

to paragraph (b) of this Section, shall be made jointly by the owners of the "granting site" and the "receiving site" and shall include:

- a site plan and #floor area# zoning calculations for the "granting site" and the "receiving site"; for certifications, documentation acceptable to the Chairperson indicating the sales price of the transferred floor area; and, for authorizations and/or special permit applications, any such other information as may be required by the City Planning Commission;
- (2) a copy of the transfer instrument legally sufficient in both form and content to effect such a transfer, together with a notice of the restrictions limiting further #development# or #enlargement# of the "granting site" and the "receiving site." The notice of restrictions shall be filed by the owners of the respective lots in the Borough Office of the Register of the City of New York, indexed against the "granting site" and the "receiving site," a certified copy of which shall be submitted to the Chairperson of the City Planning Commission. Receipt of the certified copy shall be a pre-condition to issuance of any building permit, including any foundation or alteration permit, for any #development# or #enlargement# on the "receiving site."

Both the instrument of transfer and the notice of restrictions shall specify the total amount of #floor area# transferred and shall specify, by lot and block numbers, the lots from which and the lots to which such transfer is made.

(3) demonstrations of compliance with the requirements of Section 81-743 and paragraph (a)(5) of this Section, including all necessary legal documents. Issuance of any building permit, including any foundation or alteration permit, shall be conditioned upon the filing of such legal documents in the Borough Office of the Register of the City of New York and receipt by the <u>Chairperson of the</u> City Planning Commission of certified copies of same as required pursuant to Section 81-743.

A separate application shall be filed for each transfer of development rights to an independent "receiving site."

Resolution for adoption scheduling September 7, 2016 for a public hearing.

^{*} The contribution of ten dollars per square foot of transferred #floor area# was adjusted by rule on November 15, 2006, to \$14.91 per square foot and on December 10, 2011, to \$17.60 per square foot

No. 9

THEATER SUBDISTRICT FUND TEXT AMENDMENT

CD 4, 5 N 160254(A) ZRM

IN THE MATTER OF an application submitted by the Department of City Planning, pursuant to Section 201 of the New York City Charter, for an amendment of the Zoning Resolution of the City of New York, concerning Article 8, Chapter 1 (Special Midtown District), to modify the regulations governing the transfer of development rights from listed theaters.

Matter in <u>underline</u> is new, to be added; Matter in <u>strikeout</u> is to be deleted; Matter within # # is defined in Section 12-10; * * * indicates where unchanged text appears in the Zoning Resolution

Article VIII - Special Purpose Districts

Chapter 1 Special Midtown District

* * *

81-70 SPECIAL REGULATIONS FOR THEATER SUBDISTRICT

* * *

81-70 SPECIAL REGULATIONS FOR THEATER SUBDISTRICT

81-71 General Provisions

The regulations of Sections 81-72 to 81-75, inclusive, relating to Special Regulations for the Theater Subdistrict, are applicable only in the Theater Subdistrict, of which the Theater Subdistrict Core and the Eighth Avenue Corridor are parts, except that any listed theater designated in Section 81-742, or portion thereof, located outside of the Theater Subdistrict shall be deemed to be a "granting site" pursuant to Section 81-744 (Transfer of development rights from listed theaters).

The Theater Subdistrict is bounded by West 57th Street, Avenue of the Americas, West 40th Street, Eighth Avenue, West 42nd Street, a line 150 feet west of Eighth Avenue, West 45th Street and Eighth Avenue.

The Theater Subdistrict Core is bounded by West 50th Street, a line 200 feet west of Avenue of the Americas, West 43rd Street and a line 100 feet east of Eighth Avenue.

The Eighth Avenue Corridor is bounded by West 56th Street, a line 100 feet east of Eighth Avenue, West 43rd Street, Eighth Avenue, West 42nd Street, a line 150 feet west of Eighth Avenue, West 45th Street and Eighth Avenue.

The west side of Eighth Avenue between 42nd and 45th Streets is also subject to the provisions of the Special Clinton District to the extent set forth in Article IX, Chapter 6, subject to Section 81-023 (Applicability of Special Clinton District regulations).

These boundaries are shown on Map 1 (Special Midtown District and Subdistricts) in Appendix A of this Chapter. The regulations of Sections 81-72 to 81-75, inclusive, supplement or modify the regulations of this Chapter applying generally to the #Special Midtown District# of which the Subdistrict is a part.

In order to preserve and protect the character of the Theater Subdistrict as a cultural, theatrical and entertainment showcase as well as to help ensure a secure basis for the useful cluster of shops, restaurants and related amusement activities, special incentives and controls are provided for the preservation and rehabilitation of existing theaters and special restrictions are placed on ground floor #uses# within the Subdistrict. In order to preserve and protect the special scale and character of the Theater Subdistrict Core, which includes Times Square, special #building street wall# height and setback controls and requirements for the inclusion of #illuminated signs# and entertainment and entertainment-related #uses# apply within the Subdistrict Core. In order to ensure the orderly growth and development of the Eighth Avenue Corridor and its transition to the scale and character of adjoining midblocks, special #building street wall#, height and setback controls apply within the Corridor. In order to preserve and maintain the character of the western edge of the Theater Subdistrict as both an integral part of the Theater Subdistrict and as a transition to the Clinton neighborhood, the west side of Eighth Avenue between 42nd and 45th Streets is also subject to the provisions of the Special Clinton District.

A Theater Subdistrict Council shall be created <u>and</u> comprised of the Mayor, three (3) representatives appointed by the Mayor from the performing arts, theatrical related industries, the Director of the Department of City Planning, the Speaker of the City Council and his or her designee, and the Manhattan Borough President. The members shall choose a Chair from among themselves. The Theater Subdistrict Council shall be a not-for-profit corporation whose organizational purpose shall be limited solely to promoting theater and theater-related use and preservation within the Theater Subdistrict and promoting the welfare of the Theater Subdistrict generally. The goals of the Theater Subdistrict Council shall include:

- (a) enhancing the long-term viability of Broadway by facilitating the production of plays and small musicals within the Theater Subdistrict, with consideration given to small theatrical organizations;
- (b) developing new audiences for all types of theatrical productions;
- (c) monitoring preservation and use covenants in Broadway's "listed theaters"; and
- (d) assisting activities that support and strengthen the New York City theater industry within the Subdistrict.

The Theater Subdistrict Council shall adopt a plan every three years for the sale, distribution and marketing of reduced price tickets to new and undeveloped audience groups. Such plan shall include locations outside of the Theater Subdistrict where such reduced price tickets will be available. The plan shall also include a way to evaluate yearly its effectiveness by:

- (a) the number of tickets sold; and
- (b)—the penetration of the new identified markets which shall be reported to the Chairperson of the City Planning Commission and filed with the Council of the City of New York.

The Theater Subdistrict Council shall advise the Chairperson of the City Planning Commission concerning applications for any special permit, authorization or certification pursuant to the special regulations for the Theater Subdistrict and shall be the holder and administrator of the funds received in connection with transfers of development rights from "listed theaters" pursuant to Section 81-744 in accordance with the provisions for the Theater Subdistrict Fund set forth in paragraph (h) of Section 81-741 (General provisions).

* * *

81-74 Special Incentives and Controls in the Theater Subdistrict

81-741 General provisions

* * *

(i) Theater Subdistrict Fund

In furtherance of the purposes of this Section, the Theater Subdistrict Council shall establish a separate interest-bearing account (the "Theater Subdistrict Fund" or "Fund") for the deposit and administration of the revenues received by the Theater Subdistrict Council generated by the transfer of development rights pursuant to Section 81-744. Upon receipt of any revenue generated pursuant to such Section, the Theater Subdistrict Council shall notify the Comptroller, the Speaker and the Department of City Planning, and promptly deposit such revenues into the Theater Subdistrict Fund and shall expend such revenues and any interest accumulated thereon in the following manner:

- (1) a portion of any such revenues shall be reserved, sufficient in the judgment of the Theater Subdistrict Council—but in no event less than 20 percent of such revenues, to undertake the ongoing periodic inspection and maintenance report requirements pursuant to paragraph (d)(c) of Section 81-743. The Theater Subdistrict Council may petition the City Planning Commission for a reduction in the percentage of such reserve and the Commission may grant such reduction if, in its judgement, a lesser percentage will be sufficient to carry out the purposes of this paragraph; and
- (2) the remainder of such revenue shall be used for activities chosen by the Theater Subdistrict Council furthering the objectives and purposes of this Section, which activities may include judicial or administrative proceedings instituted by the Theater Subdistrict Council against any property owner or lessee to enforce the obligations of such owner or lessee pursuant to any restrictive declaration entered into in connection with a transfer of development rights pursuant to Section 81-744. Notwithstanding the foregoing, funds shall not be used for the physical repair and preservation of theaters.

The Theater Subdistrict Council shall provide an annual report to the Department of City Planning, the Comptroller, the Speaker and the City Planning Commission indicating the amounts and dates of any deposits to the Theater Subdistrict Fund in the immediately preceding calendar year, the balance of the Theater Subdistrict Fund at the close of the calendar year, the amounts expended on activities within the Theater Subdistrict and the nature of those activities. The Theater Subdistrict Council shall maintain complete, accurate and detailed records, with supporting documentation, in respect to all deposits to and withdrawals from the Theater Subdistrict Fund, and shall make such records available to the City of New York, the Department of City Planning, the Comptroller, the Speaker and the City Planning Commission upon reasonable notice and during business hours for inspection and copying.

* * *

81-744

Transfer of development rights from listed theaters

For the purposes of the Theater Subdistrict:

A "listed theater" shall mean a theater designated as listed pursuant to Section 81-742 (Listed theaters).

A "granting site" shall mean either a #zoning lot# or that portion of a #zoning lot# occupied by a "listed theater" and comprised of those block and lot numbers specified for such theater pursuant to the table in Section 81-742, as such block and lots existed on January 12, 1998. However, a "granting site" shall not include any #zoning lot# occupied by a "listed theater" located within the geographical area covered by the 42nd Street Development Land Use Improvement Project, adopted by the New York State Urban Development Project in 1984, as such Project has and may be subsequently amended.

A "receiving site" shall mean a #zoning lot# or the portion of a #zoning lot# located within the Theater Subdistrict to which development rights of the "granting site" are transferred. However, no portion of a "receiving site" shall be located within the 42nd Street Development Project Area. In addition, for #zoning lots# containing "listed theaters," that portion of the #zoning lot# occupied by the "listed theater" and comprised of the block and lot numbers specified for such theater, pursuant to the table in Section 81-742, shall not be included in the "receiving site."

Any "receiving site" divided by a district boundary or Theater Subdistrict Core boundary may locate #bulk# in accordance with the provisions of Section 81-746 (Additional provisions for zoning lots divided by district or subdistrict core boundaries).

The "floor price" is a value per square foot of transferable development rights in the Theater Subdistrict, which shall provide a basis for establishing a minimum contribution to the Theater Subdistrict Fund established pursuant to paragraph (i) of Section 81-741 (General provisions), as provided in this Section. As of (date of enactment) the "floor price" is equal to \$347 per square foot. When establishing or adjusting the "floor price", the City Planning Commission shall initiate an appraisal study conducted by qualified professionals utilizing industry best practices. The City Planning Commission shall, by rule, review and adjust this amount pursuant to the City Administrative Procedure Act no more than once every three years and no less than once every five years.

An applicant for transferable development rights, upon written request to the City Planning Commission, may ask for an appraisal study to determine any recent changes in market conditions within the Subdistrict. The appraisal study must be paid for by the applicant and completed within a one-year timeframe. The Department of City Planning shall initiate the appraisal study conducted by qualified professionals utilizing industry best practices and the City Planning Commission shall, by rule, review and adjust this amount pursuant to the City Administrative Procedure Act.

(a) Transfer of development rights by certification

The <u>Chairperson of the</u> City Planning Commission shall allow, by certification, a transfer of development rights from a "granting site" to a "receiving site," except that any "granting site," or portion thereof, located outside the Theater Subdistrict, may not transfer development rights to any portion of a "receiving site" within the Special Clinton District, provided that:

(1) the maximum amount of #floor area# transferred from a "granting site" is the basic maximum #floor area ratio# established pursuant to Sections 81-211 (Maximum floor area ratio for non-residential or mixed buildings) or 81-213 (Special provisions for transfer of development rights from listed theaters within the Special Clinton District), as applicable, for such "granting site" as if it were undeveloped, less the total #floor area# of all existing #buildings# or portions of #buildings# on the "granting site" and #floor area# attributed to the "granting site" that has been previously used or transferred;

- (2) each transfer, once completed, irrevocably reduces the amount of #floor area# that may be #developed# or #enlarged# on the #zoning lot# containing the "granting site" by the amount of #floor area# transferred;
- (3) the maximum amount of #floor area# transferred to a "receiving site" shall not exceed the basic maximum #floor area ratio# established pursuant to Section 81-211 for such "receiving site" by more than 20 percent;
- (4) the provisions of Section 81-743 (Required assurances for continuance of legitimate theater use) are met; and
- appropriate legal documents are executed and recorded and that, thereafter, and prior to certification, ensuring that a contribution in an amount equal to ten dollars* per square foot of transferred #floor area# be deposited in the Theater Subdistrict Fund established pursuant to paragraph (i) of Section 81-741 (General provisions) at the earlier of either the time of closing on the transfer of development rights pursuant to this Section or the filing for any building permit for any #development# or #enlargement# that anticipates using such development rights. Such contribution shall be equal to the greater of:
 - (i) twenty percent of the sales price of the transferred #floor area#; or
 - (ii) an amount equal to 20 percent of the "floor price" multiplied by the amount of transferred #floor area#.

The City Planning Commission shall review such amount no more than once every three years and no less than once every five years and shall adjust the amount to reflect any change in assessed value of all properties on #zoning lots# wholly within the Theater Subdistrict.

(b) Transfer of development rights by authorization

The City Planning Commission shall allow, by authorization, an additional transfer of development rights beyond the amount of #floor area# transfer permitted by certification in paragraph (a) of this Section from a "granting site" to any portion of a "receiving site" located within the Eighth Avenue Corridor, except that any "granting site," or portion thereof, located outside the Theater Subdistrict may not transfer development rights to any portion of a "receiving site" within the Special Clinton District, subject to the following conditions:

(1) the maximum amount of such additional #floor area# transfer to that portion of a "receiving site" located within such Corridor shall not exceed the maximum total

#floor area ratio# with as-of-right #floor area# allowances in the Theater Subdistrict set forth in Section 81-211 by more than 20 percent; and

(2) such transfer complies with the conditions and limitations set forth for the transfer of development rights in paragraph (a) of this Section.

In order to grant such authorization, the City Planning Commission shall find that such #development# or #enlargement#:

- (i) relates harmoniously to all structures and #open space# in its vicinity in terms of scale, location and access to light and air in the area; and
- (ii) serves to enhance or reinforce the general purposes of the Theater Subdistrict.

Any application pursuant to paragraphs (a) and/or (b) of this Section shall be referred to the affected Community Board, the local Council Member and the Borough President of Manhattan. The <u>Chairperson of the City Planning</u> Commission shall not grant any such certification or authorization prior to sixty days after such referral and sixty days after the date any reports required to be submitted to the Landmarks Preservation Commission pursuant to Section 81-743, paragraph (b), or the Theater Subdistrict Council pursuant to Section 81-71 (General Provisions) have been so submitted.

(c) Requirements for Application

An application filed with the Chairperson of the City Planning Commission for the transfer of development rights by certification pursuant to paragraph (a) of this Section, or with the City Planning Commission for the transfer of development rights by authorization pursuant to paragraph (b) of this Section, shall be made jointly by the owners of the "granting site" and the "receiving site" and shall include:

- a site plan and #floor area# zoning calculations for the "granting site" and the "receiving site"; for certifications, documentation acceptable to the Chairperson indicating the sales price of the transferred floor area; and, for authorizations and/or special permit applications, any such other information as may be required by the City Planning Commission;
- (2) a copy of the transfer instrument legally sufficient in both form and content to effect such a transfer, together with a notice of the restrictions limiting further #development# or #enlargement# of the "granting site" and the "receiving site." The notice of restrictions shall be filed by the owners of the respective lots in the Borough Office of the Register of the City of New York, indexed against the "granting site" and the "receiving site," a certified copy of which shall be submitted to the Chairperson of the City Planning Commission. Receipt of the certified copy shall be a pre-condition to issuance of any building permit, including any

foundation or alteration permit, for any #development# or #enlargement# on the "receiving site."

Both the instrument of transfer and the notice of restrictions shall specify the total amount of #floor area# transferred and shall specify, by lot and block numbers, the lots from which and the lots to which such transfer is made.

(3) demonstrations of compliance with the requirements of Section 81-743 and paragraph (a)(5) of this Section, including all necessary legal documents. Issuance of any building permit, including any foundation or alteration permit, shall be conditioned upon the filing of such legal documents in the Borough Office of the Register of the City of New York and receipt by the Chairperson of the City Planning Commission of certified copies of same as required pursuant to Section 81-743.

A separate application shall be filed for each transfer of development rights to an independent "receiving site."

* The contribution of ten dollars per square foot of transferred #floor area# was adjusted by rule on November 15, 2006, to \$14.91 per square foot and on December 10, 2011, to \$17.60 per square foot

Resolution for adoption scheduling September 7, 2016 for a public hearing.

BOROUGH OF QUEENS

No. 10

MERRICK BOULEVARD REZONING

CD 12 C 160306 ZMQ

IN THE MATTER OF an application submitted by 125-22 Owners LLC pursuant to Sections 197-c and 201 of the New York City Charter for an amendment of the Zoning Map, Section No. 19a, by establishing within an existing R3A District a C2-3 District bounded by a line midway between 125th Avenue and 126th Avenue, a line 785 feet northeasterly of 174th Place, 126th Avenue, and a line 730 feet northeasterly of 174th Place, as shown on a diagram (for illustrative purposes only) dated May 23, 2016.

Resolution for adoption scheduling September 7, 2016 for a public hearing.

II. REPORTS

BOROUGH OF QUEENS

Nos. 11 & 12

ROCKAWAY BEACH BOULEVARD REZONING

No. 11

CD 14 C 160219 ZMQ

IN THE MATTER OF an application submitted by Rockaway Beach Hotel, LLC pursuant to Sections 197-c and 201 of the New York City Charter for an amendment of the Zoning Map, Section No. 30b:

- 1. eliminating from an existing R5B District a C1-3 District bounded by Rockaway Beach Boulevard, Beach 108th Street, Rockaway Beach Drive, and Beach 109th Street;
- 2. changing from an R5B District to an R6A District property bounded by Rockaway Beach Boulevard, Beach 108th Street, Rockaway Beach Drive, and Beach 109th Street; and
- 3. establishing within the proposed R6A District a C2-5 District bounded by Rockaway Beach Boulevard, Beach 108th Street, Rockaway Beach Drive, and Beach 109th Street;

as shown on a diagram (for illustrative purposes only) dated May 23, 2016, and subject to the conditions of CEQR declaration E-387.

(On July 13, 2016, Cal. No. 6, the Commission scheduled July 27, 2016 for a public hearing. On July 27, 2016, Cal. No. 36, the hearing was closed.)

For consideration.

No. 12

CD 14 N 160220 ZRQ

IN THE MATTER OF an application submitted by Rockaway Beach Hotel, LLC pursuant to Section 201 of the New York City Charter, for an amendment of the Zoning Resolution of the City of New York, modifying Appendix F for the purpose of establishing a Mandatory Inclusionary Housing area.

Matter in <u>underline</u> is new, to be added;

Matter in strikeout is to be deleted;

Matter within # # is defined in Section 12-10;

* * indicates where unchanged text appears in the Zoning Resolution

* * *

APPENDIX F

Inclusionary Housing Designated Areas and Mandatory Inclusionary Housing Areas

* * *

Queens

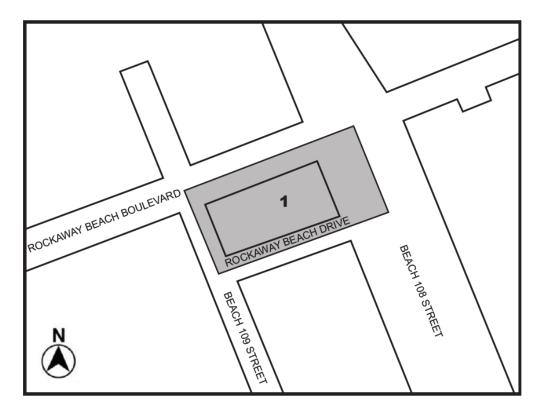
* * *

Queens Community District 14

In the R6A District within the area shown on the following Map 1:

Map 1 – (date of adoption)

[PROPOSED MAP]



Mandatory Inclusionary Housing area see Section 23-154(d)(3)

Area 1 (date of adoption) — MIH Program Option 2

Portion of Community District 14, Queens

* * *

(On July 13, 2016, Cal. No. 7, the Commission scheduled July 27, 2016 for a public hearing. On July 27, 2016, Cal. No. 37, the hearing was closed.)

For consideration.

No. 13

QUEENS DISTRICT ATTORNEY OFFICE SPACE

CD 9 N 170019 PXQ

IN THE MATTER OF a Notice of Intent to acquire office space submitted by the Department of Citywide Administrative Services, pursuant to Section 195 of the New York City Charter for use of property located at 126-06 Queens Boulevard (Block 9631, Lot 241) (Queens District Attorney offices).

(On July 27, 2016, the Commission duly advertised August 10, 2016 for a public hearing. On August 10, 2016, Cal. No. 50, the hearing was closed.)

For consideration.

BOROUGH OF STATEN ISLAND

No. 14

PAVILION HILL TERRACE

CD 1 N 160004 ZAR

IN THE MATTER OF an application submitted by George Christodoulou of Pavilion Hill Terrace LLC for the grant of an authorization pursuant to Section 119-311 of the Zoning Resolution to authorize site alteration on a steep slope in a Tier I site to facilitate construction of a 9,305 sq. ft., 6-story mixed-use building with 1,038 sq. ft. of retail and 10 residential units at 12 Van Duzer Street (Tax Block 569, Tax Lots 53, 55, 372) within the Special Hillsides Preservation District.

Plans for this proposal are on file with the City Planning Commission and may be seen at the Staten Island Office of the Department of City Planning, 130 Stuyvesant Place, 6th floor, Staten Island, New York, 10301.

For consideration.

No. 15

DOWNES AVENUE

CD 3 N 160370 RCR

IN THE MATTER OF an application submitted by Vincent Angelico for the grant of a certification pursuant to Section 107-08 of the Zoning Resolution to facilitate a future subdivision of the current one zoning lot into two new zoning lots at 258 Downes Avenue (Block 6324, Existing Lot 138, Tentative Lots 138 and 140) within the Special South Richmond Development District.

Plans for this proposal are on file with the City Planning Commission and may be seen at the Staten Island Office of the Department of City Planning, 130 Stuyvesant Place, 6th Floor, Staten Island, New York, 10301.

For consideration.

III. PUBLIC HEARING

BOROUGH OF BROOKLYN

No. 16

BROOKLYN COMMUNITY BOARD 10 TEXT AMENDMENT

CD 10 N 160377 ZRK

PUBLIC HEARING:

IN THE MATTER OF an application submitted by Community Board 10, Brooklyn, pursuant to Section 201 of the New York City Charter for an amendment of the Zoning Resolution of the City of New York, concerning Section 73-622 (Enlargements of single- and two-family detached and semi-detached residences).

Matter in <u>underline</u> is new, to be added;

Matter in strikeout is to be deleted;

Matter within # # is defined in Section 12-10;

* * indicates where unchanged text appears in the Zoning Resolution

* * *

Article VII ADMINISTRATION

Chapter 3

Special Permits by the Board of Standards and Appeals

* * *

73-622

Enlargements of single- and two-family detached and semi-detached residences

The Board of Standards and Appeals may permit an #enlargement# of an existing #single-# or #two-family detached# or #semi-detached residence# within the following areas:

- (a) Community Districts 10, 11 and 15, in the Borough of Brooklyn; and
- (b) R2 Districts within the area bounded by Avenue I, Nostrand Avenue, Kings Highway, Avenue O and Ocean Avenue, Community District 14, in the Borough of Brooklyn.

(On August 10, 2016, Cal. No. 1, the Commission scheduled August 24, 2016 for a public hearing which has been duly advertised.)

Close the hearing.

BOROUGH OF THE BRONX

No. 17

ADMINISTRATION FOR CHILDREN'S SERVICES OFFICE SPACE

CD 5

N 170027 PXX

PUBLIC HEARING:

IN THE MATTER OF a Notice of Intent to acquire office space submitted by the Department of Citywide Administrative Services, pursuant to Section 195 of the New York City Charter for use of property located at 1775 Grand Concourse (Block 2822, Lot 7501) as office space. (Administration for Children's Services offices).

(On August 10, 2016, the Commission duly advertised August 24, 2016, for a public hearing.)

Close the hearing.

BOROUGH OF QUEENS

Nos. 18 & 19

SEAGIRT BOULEVARD REZONINGS

No. 18

CD 14 C 160033 ZMQ

PUBLIC HEARING:

IN THE MATTER OF an application submitted by Gleitman Realty Associates pursuant to Sections 197-c and 201 of the New York City Charter for an amendment of the Zoning Map, Section No. 31a, establishing within an existing R5 District a C1-3 District bounded by Heyson Road, Seagirt Boulevard, and Beach 13th Street, as shown on a diagram (for illustrative purposes only) dated May 23, 2016.

(On August 10, 2016, Cal. No. 10, the Commission scheduled August 24, 2016 for a public hearing which has been duly advertised.)

Close the hearing.

No. 19

CD 14 C 160351 ZMQ

PUBLIC HEARING:

IN THE MATTER OF an application submitted by Gleitman Realty Associates pursuant to Sections 197-c and 201 of the New York City Charter for an amendment of the Zoning Map, Section No. 31a:

- 1. changing from an R4-1 District to an R5 District property bounded by a line 55 feet southeasterly of Highland Court, Watjean Court, Fernside Place, and Seagirt Boulevard; and
- 2. establishing within the proposed R5 District a C1-3 District bounded by a line 55 feet southeasterly of Highland Court, a line 100 feet northeasterly of Seagirt Boulevard, Fernside Place, and Seagirt Boulevard;

as shown on a diagram (for illustrative purposes only) dated May 23, 2016.

(On August 10, 2016, Cal. No. 11 the Commission scheduled August 24, 2016 for a public hearing which has been duly advertised.)

Close the hearing.

BOROUGH OF MANHATTAN

No. 20

1968 SECOND AVENUE REZONING

CD 11 C 160194 ZMM

PUBLIC HEARING:

IN THE MATTER OF an application submitted by 1968 Second Avenue Realty LLC pursuant to Section 197-c and 201 of the New York City Charter for the amendment of the Zoning Map, Section No. 6b, establishing within an existing R7A District a C1-5 District bounded by a line 100 feet easterly of Second Avenue, a line midway between East 101st Street and East 102nd Street, a

line 155 feet easterly of Second Avenue, and East 101st Street, as shown on a diagram (for illustrative purposes only) dated May 9, 2016.

(On August 10, 2016, Cal. No. 8, the Commission scheduled August 24, 2016 for a public hearing which has been duly advertised.)

Close the hearing.

No. 21

1290 MADISON AVENUE

CD 8 C 160213 ZSM

PUBLIC HEARING:

IN THE MATTER OF an application submitted by Kayvan Hakim, Zimak Company pursuant to Sections 197-c and 201 of the New York City Charter for the grant of a special permit pursuant to Section 74-711 of the Zoning Resolution to modify the height requirements of Section 23-692 (Height limitations for narrow buildings or enlargements), the inner court requirements of Section 23-85 (Inner Court Regulations), the side yard requirements of Section 35-52 (Modification of Side Yard Requirements), and the street wall recess requirements of Section 99-052 (Recesses, balconies and dormers), to facilitate the enlargement of an existing 6-story and penthouse mixed-use building, on property located at 1290 Madison Avenue (Block 1503, Lot 56), in an R10/C1-5 District, within the Special Madison Avenue Preservation District, within the Expanded Carnegie Hall Historic District.

Plans for this proposal are on file with the City Planning Commission and may be seen at 120 Broadway, 31st Floor, New York, N.Y. 10271-0001.

(On August 10, 2016, Cal. No. 9, the Commission scheduled August 24, 2016 for a public hearing which has been duly advertised.)

INC	ΔTN	Δng	เกษา	nσ
Clos		c nc	ан	HZ.

Nos. 22-27

550 WASHINGTON STREET/ SPECIAL HUDSON RIVER PARK DISTRICT

No. 22

CD 2 N 160308 ZRM

PUBLIC HEARING:

IN THE MATTER OF an application submitted by the Department of City Planning pursuant to Section 201 of the New York City Charter, for an amendment of the Zoning Resolution of the City of New York, relating to Article VIII, Chapter 9 (Special Hudson River Park District) to establish the Special Hudson River Park District within Community District 2, Borough of Manhattan.

Matter in <u>underline</u> is new, to be added;
Matter in <u>strikeout</u> is old, to be deleted;
Matter within # # is defined in Section 12-10;
* * indicates where unchanged text appears in the Zoning Resolution

Article I: GENERAL PROVISIONS

Chapter 1 - Title, Establishment of Controls and Interpretation of Regulations

* * *

11-122

Districts established

* * *

Special Purpose Districts

* * *

Establishment of the Special Hillsides Preservation District

In order to carry out the special purposes of this Resolution as set forth in Article XI, Chapter 9, the #Special Hillsides Preservation District# is hereby established.

Establishment of the Special Hudson River Park District

In order to carry out the special purposes of this Resolution as set forth in Article VIII, Chapter 9, the #Special Hudson River Park District# is hereby established.

Establishment of the Special Hudson Square District

In order to carry out the special purposes of this Resolution as set forth in Article VIII, Chapter 8, the #Special Hudson Square District# is hereby established.

* * *

Chapter 2 – Construction of Language and Definitions

12-10 DEFINITIONS

* * *

Special Hillsides Preservation District

The "Special Hillsides Preservation District" is a Special Purpose District mapped in Staten Island designated by the letters "HS" in which special regulations set forth in Article XI, Chapter 9, apply.

Special Hudson River Park District

The "Special Hudson River Park District" is a Special Purpose District designated by the letters "HRP" in which special regulations set forth in Article VIII, Chapter 9, apply.

Special Hudson Square District

The "Special Hudson Square District" is a Special Purpose District designated by the letters "HSQ" in which special regulations set forth in Article VIII, Chapter 8, apply.

* * *

Article VIII: SPECIAL PURPOSE DISTRICTS

Chapter 9: Special Hudson River Park District

89-00

GENERAL PURPOSES

The "Special Hudson River Park District" established in this Resolution is designed to promote and protect public health, safety, general welfare and amenity. These general goals include, among others, the following specific purposes:

- (a) to facilitate the repair and rehabilitation of piers, bulkheads and infrastructure within Hudson River Park, and to facilitate their maintenance and development, through the transfer of development rights within the Special Hudson River Park District;
- (b) to promote an appropriate range of uses that complements Hudson River Park and, to the extent housing is included, to serve residents of varied income levels; and
- (c) to promote the most desirable use of land and development in this area and thus to conserve the value of land and buildings and thereby protect the City's tax revenues.

89-01

General Provisions

The provisions of this Chapter shall apply within the #Special Hudson River Park District#. The regulations of all other Chapters of this Resolution are applicable, except as superseded, supplemented or modified by the provisions of this Chapter. In the event of a conflict between the provisions of this Chapter and other regulations of this Resolution, the provisions of this Chapter shall control. However, in #flood zones#, in the event of a conflict between the provisions of this Chapter and the provisions of Article VI, Chapter 4 (Special Regulations Applying in Flood Hazard Areas), the provisions of Article VI, Chapter 4, shall control.

89-02

Definitions

For the purposes of this Section, matter in italics is defined in Section 12-10 (DEFINITIONS) or within this Section.

Granting site

Within the #Special Hudson River Park District#, the "granting site" is a #zoning lot#, within the area identified as "A1" on the map in the Appendix, upon which development is regulated by contract, lease, covenant, declaration or otherwise to assure compliance with the purposes of this Special District and from which floor area may be transferred.

Receiving site

Within the #Special Hudson River Park District#, the "receiving site" is a #zoning lot#, within the area identified as "A2" on the map in the Appendix, to which floor area of the #granting site# may be transferred.

<u>89-03</u>

District Plan and Maps

The regulations of this Chapter are designed to implement the #Special Hudson River Park District# Plan. The District Plan includes the map, "Special Hudson River Park District" in the Appendix to this Chapter which is hereby incorporated and made part of this Resolution for the purpose of specifying locations where special regulations and requirements set forth in this Chapter apply.

89-10

USE AND BULK REGULATIONS

The #use# and #bulk# regulations applicable to the #receiving site# shall be modified as follows:

(a) C6-4 Districts

The #use# and #bulk# regulations of the C6-4 District shall not apply. In lieu thereof, the #use# and #bulk# regulations of an M1-5 District shall apply.

(b) C6-3 and M1-5 Districts

The #use# and #bulk# regulations of the C6-3 and M1-5 Districts shall not apply. In lieu thereof, the #use# and #bulk# regulations of an M2-4 District shall apply.

However, on a #receiving site#, for any #development# or #enlargement# that is the subject of a special permit granted by the City Planning Commission pursuant to Section 89-21 (Transfer of Floor Area from Hudson River Park), the #use# and #bulk# regulations of the underlying C6-3, C6-4 or M1-5 District shall only apply to such approved #development# or #enlargement#.

89-20

SPECIAL PERMITS

89-21

Transfer of Floor Area from Hudson River Park

The City Planning Commission may permit a transfer of #floor area# from a #granting site# to a #receiving site#, may permit distribution of total allowable #floor area# of a #receiving site# without regard for zoning district boundaries, may permit that such #receiving site# be treated as a single #zoning lot# for all purposes of this Resolution, and may modify #bulk# regulations for a #development#, #enlargement# or #conversion# located on such #receiving site#.

(a) Application requirements

All applications for a special permit pursuant to this Section shall include the following:

- (1) a survey of the #granting site# illustrating existing #buildings# to remain on the #granting site# and zoning calculations indicating the #floor area# on the #granting site# and within such #buildings#;
- a survey of the #receiving site# and a site plan illustrating the proposed #development#, #enlargement# or #conversion# on such lot, and associated zoning calculations demonstrating compliance with the conditions and limitations set forth in this special permit;
- (3) drawings that illustrate any proposed #bulk# modifications for the proposed #development#, #enlargement# or #conversion# on the #receiving site#; and
- a statement from the Hudson River Park Trust identifying improvements to be made to Hudson River Park, and indicating that the transfer of #floor area# pursuant to this Section, in combination with any other available funding, would be sufficient, according to the Trust's estimate, to complete such identified improvements.

(b) Conditions and limitations

All applications for a special permit pursuant to this Section shall comply with the following conditions:

(1) the maximum #floor area# that may be transferred from the #granting site# shall be the maximum #floor area# permitted for the #granting site# under the applicable district regulations if it were undeveloped, less the #floor area# of all #buildings# on such #granting site#;

- (2) the increase in #floor area# on the #receiving site# allowed by the transfer of #floor area# to such #receiving site# shall in no event exceed 20 percent of the maximum #floor area# permitted on such #receiving site# by the underlying district;
- (3) the transfer, once completed, shall irrevocably reduce the amount of #floor area# that can be utilized by the #granting site# by the amount of #floor area# transferred;
- (4) the #granting site# and location of identified improvements to be made to the Hudson River Park in connection with the proposed transfer of #floor area# are located in the same Community District as the #receiving site#, or within one-half mile of the #receiving site#;
- if the proposed #development#, #enlargement# or #conversion# on the #receiving site# includes #residential floor area#, it shall provide #affordable housing# in accordance with Section 23-90 (Inclusionary Housing);
- (6) the portion of the #receiving site# located over West Houston Street shall not generate #floor area#, and no #floor area# shall be located directly above West Houston Street; and
- (7) the height and setback requirements of the applicable district shall apply to the portions of the #receiving site# located on each side of the mapped #street lines# of West Houston Street.

(c) Findings

The Commission may grant the transfer of #floor area# and any associated #bulk# modifications, provided that:

- (1) such transfer of #floor area# will facilitate the repair, rehabilitation, maintenance and development of Hudson River Park, including its piers, bulkheads and infrastructure; and
- (2) the transfer of #floor area# will support the completion of improvements to Hudson River Park as identified in the statement submitted to the Commission by the Trust as part of this application; and
- (3) for the #receiving site#:

- (i) the proposed configuration and design of #buildings#, including any associated structures and open areas, will result in a superior site plan, and such #buildings# and open areas will relate harmoniously with one another and with adjacent #buildings# and open areas;
- (ii) the location and quantity of the proposed mix of #uses# will complement the site plan;
- (iii) the proposed transfer of #floor area# and any modification to #bulk# regulations will not unduly increase the #bulk# of any #building# on the #receiving site# or unduly obstruct access of adequate light and air to the detriment of the occupants or users of #buildings# on the #block# or nearby #blocks#, or of people using the public #streets# and other public spaces;
- (iv) such transferred #floor area# and any proposed modifications to #bulk# are appropriate in relation to the identified improvements to Hudson River Park; and
- (v) any #affordable housing#, as defined in Section 23-90 (Inclusionary Housing), that is provided as part of the project will support the objectives of the Inclusionary Housing Program.

(d) Additional requirements

The City Planning Commission shall receive a copy of a transfer instrument legally sufficient in both form and content to effect such a transfer of #floor area#. Notices of the restriction upon further #development#, #enlargement# or #conversion# of the #granting site# and the #receiving site# shall be filed by the owners of the respective #zoning lots# in the Office of the Register of the City of New York (County of New York). Proof of recordation of the notices shall be submitted to the Chairperson of the City Planning Commission, in a form acceptable to the Chairperson.

Both the transfer instrument and the notices of restriction shall specify the total amount of #floor area# transferred and shall specify, by lot and block numbers, the #granting site# and the #receiving site# that are a party to such transfer.

On a #receiving site#, for any #development# or an #enlargement# that is the subject of a special permit granted by the Commission pursuant to Section 89-21 (Transfer of Floor Area from Hudson River Park), the Department of Buildings shall not:

- (1) issue a building permit until the Chairperson of the Commission has certified that the owner of the #receiving site# and the Hudson River Park Trust have jointly executed documents sufficient to facilitate a payment schedule associated with the transfer of #floor area#; or
- (2) issue a temporary certificate of occupancy until the Chairperson of the Commission has certified that the Hudson River Park Trust has submitted a letter to the Chairperson confirming that payment of all required funds has been made by the owner of such #receiving site# to the Hudson River Park Trust, and that all required funding tools and/or payments are in satisfactory compliance with the executed payment schedule.

The Commission may prescribe additional appropriate conditions and safeguards to improve the quality of the #development# or #enlargement# and minimize adverse effects on the character of the surrounding area.

APPENDIX

* * *

(On August 10, 2016, Cal. No. 2, the Commission scheduled August 24, 2016 for a public hearing which has been duly advertised.)

Close the hearing.

No. 23

CD 2 C 160309 ZMM

PUBLIC HEARING:

IN THE MATTER OF an application submitted by SJC 33 Owner 2015 LLC pursuant to Section 197-c and 201 of the New York City Charter for the amendment of the Zoning Map, Section No. 12a:

- 1. changing from an M1-5 District to a C6-4 District property bounded by Clarkson Street, Washington Street, West Houston Street, and West Street;
- 2. changing from an M2-4 District to a C6-3 District property bounded by West Houston Street, Washington Street, a line 596 feet northerly of Spring Street, and West Street;
- 3. changing from an M2-4 District to an M1-5 District property bounded by a line 596 feet northerly of Spring Street, Washington Street, a line 415 feet northerly of Spring Street, and West Street; and
- 4. establishing a Special Hudson River Park District bounded by:
 - a. Clarkson Street, Washington Street, a line 415 feet northerly of Spring Street, and West Street; and
 - b. a line 57 feet northerly of the westerly prolongation of the northerly street line of Leroy Street, the U.S. Pierhead Line, a line 1118 feet southerly of the westerly prolongation of the northerly street line of Leroy Street, and the U.S. Bulkhead Line:

as shown on a diagram (for illustrative purposes only) dated May 9, 2016.

(On August 10, 2016, Cal. No. 3, the Commission scheduled August 24, 2016 for a public hearing which has been duly advertised.)

Close the hearing.

No. 24

CD 2 C 160310 ZSM

PUBLIC HEARING:

IN THE MATTER OF an application submitted by SJC 33 Owner 2015 LLC pursuant to Section 197-c and 201 of the New York City Charter for the grant of a special permit pursuant to Section 127-21* of the Zoning Resolution to allow the distribution of 200,000 square feet of floor area from a granting site (A1*, Block 656, Lot 1)) to a receiving site (A2*, Block 596, Lot 1), and to modify the height and setback requirements of Sections 23-60 (Height and Setback Regulations) and Section 43-40 (Height and Setback Regulations), the height factor requirements of 23-151 (Basic regulations for R6 through R9 Districts) and the rear yard requirements of Section 43-20 (Rear Yard Regulations), in connection with a proposed mixed use development, on property located at 550 Washington Street (Block 596, Lot 1), in C6-3**, C6-4** and M1-5** Districts, within the Special Hudson River Park District**.

*Note: Note: A zoning text amendment is proposed to create a Special Hudson River Park District under a concurrent related application (N 160308 ZRM).

**Note: The development site is proposed to be rezoned by changing M1-5 and M2-4 Districts to C6-3, C6-4 and M1-5 Districts, and by establishing a Special Hudson River Park District (HRP), under a concurrent related application C 160309 ZMM.

Plans for this proposal are on file with the City Planning Commission and may be seen at 120 Broadway, 31st Floor, New York, NY, 10271-0001.

(On August 10, 2016, Cal. No. 4, the Commission scheduled August 24, 2016 for a public hearing which has been duly advertised.)

Close the hearing.

No. 25

CD 2 C 160311 ZSM

PUBLIC HEARING:

IN THE MATTER OF an application submitted by SJC 33 Owner 2015 LLC pursuant to Section 197-c and 201 of the New York City Charter for the grant of a special permit pursuant to Sections 13-45 and 13-451 of the Zoning Resolution to allow an attended accessory parking garage with a maximum capacity of 236 spaces on portions of the ground floor and cellar of a proposed mixed use development (North Site), on property located at 550 Washington Street (Block 596, Lot 1), in C6-3**, C6-4** and M1-5** Districts, within the Special Hudson River Park District**.

**Note: the development site is proposed to be rezoned by changing M1-5 and M2-4 Districts to C6-3, C6-4 and M1-5 Districts, and by establishing a Special Hudson River Park District (HRP), under a concurrent related application C 160309 ZMM.

Plans for this proposal are on file with the City Planning Commission and may be seen at 120 Broadway, 31st Floor, New York, NY, 10271-0001.

(On August 10, 2016, Cal. No. 5, the Commission scheduled August 24, 2016 for a public hearing which has been duly advertised.)

Close the hearing.

No. 26

CD 2 C 160312 ZSM

PUBLIC HEARING:

IN THE MATTER OF an application submitted by SJC 33 Owner 2015 LLC pursuant to Section 197-c and 201 of the New York City Charter for the grant of a special permit pursuant to Sections 13-45 and 13-451 of the Zoning Resolution to allow an attended accessory parking garage with a maximum capacity of 372 spaces on portions of the ground floor and cellar of a proposed mixed use development (Center Site), on property located at 550 Washington Street (Block 596, Lot 1), in C6-3**, C6-4** and M1-5** Districts, within the Special Hudson River Park District**.

**Note: the development site is proposed to be rezoned by changing M1-5 and M2-4 Districts to C6-3, C6-4 and M1-5 Districts, and by establishing a Special Hudson River Park District (HRP), under a concurrent related application C 160309 ZMM.

Plans for this proposal are on file with the City Planning Commission and may be seen at 120 Broadway, 31st Floor, New York, NY, 10271-0001.

(On August 10, 2016, Cal. No. 6, the Commission scheduled August 24, 2016 for a public hearing which has been duly advertised.)

Close the hearing.

No. 27

CD 2 C 160313 ZSM

PUBLIC HEARING:

IN THE MATTER OF an application submitted by SJC 33 Owner 2015 LLC pursuant to Section 197-c and 201 of the New York City Charter for the grant of a special permit pursuant to Sections 13-45 and 13-451 of the Zoning Resolution to allow an attended accessory parking garage with a maximum capacity of 164 spaces on portions of the ground floor and cellar of a proposed mixed use development (South Site), on property located at 550 Washington Street (Block 596, Lot 1), in C6-3**, C6-4** and M1-5** Districts, within the Special Hudson River Park District**.

**Note: the development site is proposed to be rezoned by changing M1-5 and M2-4 Districts to C6-3, C6-4 and M1-5 Districts, and by establishing a Special Hudson River Park District (HRP), under a concurrent related application C 160309 ZMM.

Plans for this proposal are on file with the City Planning Commission and may be seen at 120 Broadway, 31st Floor, New York, NY, 10271-0001.

(On August 10, 2016, Cal. No. 7, the Commission scheduled August 24, 2016 for a public hearing which has been duly advertised.)

Close the hearing.

NOTICE

On Wednesday, August 24, 2016, at 10:00 a.m., at Spector Hall, 22 Reade Street, New York, New York, in Manhattan, a public hearing is being held by the City Planning Commission in conjunction with the above ULURP hearing to receive comments related to a Draft Environmental Impact Statement (DEIS) concerning applications by the New York City Department of City Planning (DCP) and a private applicant, SJC 33 Owner 2015 LLC. DCP is proposing a zoning text amendment to establish the Special Hudson River Park District, which would comprise Pier 40 and the development site. SJC 33 Owner 2015 LLC owns the development site and is proposing a zoning map amendment, zoning special permits, authorizations, and a Chairperson's certification. The proposed actions would facilitate the redevelopment of St. John's Terminal Building at 550 Washington Street and would result in a mix of residential and commercial uses, public open space and parking. Written comments on the DEIS are requested and will be received and considered by the Lead Agency until Tuesday, September 6, 2016.

This hearing is being held pursuant to the State Environmental Quality Review Act (SEQRA) and City Environmental Quality Review (CEQR), CEQR No. 16DCP031M. The

public hearing is being held concurrently with a public hearing by the Hudson River Park Trust (the "Trust") regarding the proposed transfer by sale of 200,000 sf of unused development rights from Pier 40, as part of the Trust's Significant Action Process under the Hudson River Park Act.

IV CITY PLANNING COMMISSION 2016 SCHEDULE OF MEETINGS

	SUN	MON	TUE	WED	THU	FRI	SAT		SUN	MON	TUE	WED	THU	FRI	SAT
П						1	2							1	2
JANUARY	3	4 REVIEW	5	CPC 6	7	NEW YEAR'S DAY 8	9	Ш	3	4 INDEPENDENCE	5	6	7	8	9
	10	session 11	12	MEETING 13	14	15	16	<u> </u>	10	DAY 11 REVIEW	12	PUBLIC	14	15	16
	17	MARTIN 18 LUTHER KING, JR. DAY	19 REVIEW SESSION	CPC 20 PUBLIC	21	22	23	l I≓	17	SESSION 18	19	MEETING 20	21	22	23
	24	RÎNG, JR. DAY 25	session 26	MEETING 27	28	29	30	Ш	24	25 REVIEW SESSION	26	CPC 27 PUBLIC MEETING	28	29	30
FEBRUARY	31	REVIEW 1	2	CPC 3 PUBLIC MEETING	4	5	6		31	SESSION 1	2	MEETING 3	4	5	6
	7	SESSION 8	9	10	11	12	13	AUGUST	7	REVIEW 8	9	CPC 10 PUBLIC MEETING	11	12	13
	14	CHINESE NEW YEAR 15	16	ASH WEDNESDAY 17	18	LINCOLN'S BIRTHDAY 19	20		14	REVIEW SESSION 15	16	MEETING 17	18	19	20
		PRESIDENTS' DAY WASHINGTON 22 BIRTHDAY 22 REVIEW SESSION	23	CPC 24 PUBLIC MEETING	25	26	27		21	22 REVIEW	23	CPC 24 PUBLIC	25	26	27
	28	SESSION 29		MEETING					28	REVIEW SESSION 29	30	MEETING 31			
\vdash			1	2	3	4	5	╽┝╴	_				1	2	3
	6	7 REVIEW	8	CPC 9	10	11	12	KK KK	4	5 LABOR	6 REVIEW	CPC 7	8	9	10
MARCH	13	SESSION 14	15	MEETING 16	17	18	19	EMBI	11	DAY 12	SESSION 13	MEETING 14	15	16	17
	20 PALM	21	22	23	ST. PATRICK'S DAY 24	25 GOOD	26	ᇤ	18	19 PEV/IEW	20	CPC 21 PUBLIC MEETING	22	23	24
	SUNDAY 27	28	29	CPC 30 PUBLIC MEETING	31	FRIDAY		SE	25	REVIEW SESSION 26	27	MEETING 28	29	30	
PRIL	EASTER	REVIEW SESSION		MEETING		1	2	l⊢	2	ROSH 3	4 REVIEW	CPC 5	6	7	1
	3	4	5	6	7	8	9	ER	9	HASHANAH 10 COLUMBUS OBSERVED	SESSION 11	PUBLIC MEETING 12	13	14	8 15
	10	11 REVIEW	12	CPC 13 PUBLIC MEETING	14	15	16	OBE	16	17	18	YOM KIPPUR CPC 19 PUBLIC MEETING	20	21	22
AP	17	SESSION 18	19	MEETING 20	21	22	23	OCT	23	REVIEW SESSION 24	25	MEETING 26	27	28	29
	24	25 REVIEW SESSION	26	CPC 27 PUBLIC MEETING	28	29	PASSOVER 30		30	31 REVIEW SESSION					
Н	1	SESSION 2	3	MEETING 4	5	6	7	OVEMBER		SESSION	1	CPC 2 PUBLIC MEETING	3	4	5
MAY	8	9 REVIEW SESSION	10	CPC 11 PUBLIC	12	13	14		6	7	8 ELECTION	MEETING 9	10	DIWALI 11 VETERANS'	12
	15	session 16	17	MEETING 18	19	20	21		13	14 REVIEW SESSION	DAY	CPC 16 PUBLIC MEETING	17	18	19
Σ	22	23 REVIEW	24	CPC 25 PUBLIC MEETING	26	27	28		20	SESSION 21	22	MEETING 23	24	25	26
П	29	SESSION MEMORIAL	31	MEETING		0.		Ž	27	28 REVIEW SESSION	29	PURLIC	IHANKSGIVING		
JUNE		DAY		1	2	3	4	╽┝╴		SESSION		MEETING	1	2	3
	5	6 REVIEW SESSION	7 1st DAY	CPC 8	9	10	11	ER	4	5	6	7	8	9	10
	12	SESSION 13	1st DAY RAMADAN 14	MEETING 15	16	17	18	CEMB	11	12 REVIEW SESSION	13	CPC 14 PUBLIC MEETING	15	16	17
	19	20 REVIEW SESSION	21	CPC 22 PUBLIC MEETING	23	24	25	ш	18	SESSION 19	20	MEETING 21	22	23	24
	26	session 27	28	MEETING 29	30			l l¤	25	1"DAY 26	27	28	29	30	HANUKKAH 31
								ı L	CHRISTMAS	CHRISTMAS OBSERVED					

Review Sessions are held in Spector Hall at 22 Reade Street starting at 1:00 PM **Public Meetings** are held in Spector Hall at 22 Reade Street starting at 10:00 AM