CITY PLANNING COMMISSION DISPOSITION SHEET

h					1351	031		N S										
WEDN 10:00	IC MEETING: IESDAY, MAY 23, A.M. NYC CITY PI R CONCOURSE,			SION	I HEAF	RING	ROO	М,		120 New	Broad	dway, , New	, Caler 30 th Fl York	loor		r		
	YORK, NEW YORI									-	-							
CAL NO.	ULURP NO.	CD NO. PROJECT NAME									C.P.C. ACTION							
1	C 150314 PQX	5	LSSNY	EAR	LY LIFE		TER1/ ENTEF		XWOF	RKS SI	ENIOR		Sc	hedul	ed to	be Hea	ard 6/1:	3/18
2	C 180249 HAM	10			B	ALTO		MON	S									
3	C 180148 ZMK	4		16	01 DEP	(ALB	AVEN	JE RE	ZONIN	IG					"	"		
4	N 180149 ZRK	4				"		•							"	"		
5	C 180216 ZMK	2		80	FLATE	BUSH	AVEN	UE RE	ZONIN	IG					"	"		
6	N 180217 ZRK	2				"	'	•							"	"		
7	C 180218 ZSK	2				"	'	•							"	"		
8	N 180268 ZAX	8	30	61 S	CENIC	PLAC	E-LAF	RIEDA	RESI	DENC	E			Auth	orizati	ion Ap	provec	k
9	N 180269 ZAX	8				"		•										
10	N 180270 ZCX	8				"		•					Certification Approved					
11	11 N 180258 ZAX 8 TUROK RESIDENCE									Authorization Approved								
12	N 180259 ZAX	8		и и							" "							
13	N 180316 ZCX	8		SAR ACADEMY ELC BUILDING								Cert	ificati	on Apj	proved			
14	N 180317 PXK	13		HRA OFFICE SPACE							Favorable Report Adopted							
15	N 180193 RCR	3		3 BARTLETT AVENUE							Certification Approved							
16	N 180275 RCR	3			52 \$	STAFF	ORD	AVEN	UE				11 11					
17	C 180244 HAK	2			1019-	1029 F	ULTO	N STF	REET					H	learin	g Clos	sed	
COMMIS	SSION ATTENDANCE		Present (P Absent (A	2			ON VO Op	-			- AB	Recu	use - R					
		с	alendar Numl	bers:	8	9	10	11	12	13	14	15	16					
Marisa L	₋ago, Chair			А														
	n J. Knuckles, Esq., \	/ice Chaiı	rman	Р	Y	Y	Y	Y	Y	Y	Y	Y	Y					
	Cappelli, Esq.			Р	АВ	AB	AB	AB	AB	AB	AB	AB	AB				ļ	
	: Cerullo, III R. De La Uz			Α														
				Р	Y	Y	Y	Y	Y	Y	Y	Y	Y				ļ!	<u> </u>
-	Joseph I. Douek Richard W. Eaddy					Y	Y	Y	Y	Y	Y	Y	Y					
Cheryl Cohen Effron					Y	Y	Y	Y	Y	Y	Y	Y	Y					
Hope Knight					Y	Y	Y	Y	Y	Y	Y	Y	Y				+	
-	Anna Hayes Levin						v	v	v	v	v	Y	Y				+	
Orlando	Marin			P P	Y Y	Y Y	Y Y	Y Y	Y Y	Y Y	Y Y	Y Y	Y Y		1	+	+	<u> </u>
Larisa C	Ortiz, Commissioners	5		P	Y	Y	Y	Y	Y	Y	Y	Y	Y				+	<u> </u>

MEETING ADJOURNED AT: 1:28 P.M.

CITY PLANNING COMMISSION DISPOSITION SHEET

WEDN 10:00 LOWE	PUBLIC MEETING:Yvette V. Gruel,WEDNESDAY, MAY 23, 2018120 Broadway, 310:00 A.M. NYC CITY PLANNING COMMISSION HEARING ROOM,New York, New YORK 10271										30 th F	loor		'				
CAL NO.	ULURP NO.	CD NO.		PROJECT NAME C.P.C. ACTION														
18	C 180245 ZSK	2					ULTO		FFT						Hearing Closed			
19	C 140187 MMQ	13																
20	C 180243 PCQ	2					SIDE								"	"		
21	C 180098 ZMQ	4		4	0-31 8	2 ND S1	REET	REZO	NING									
22	N 180099 ZRQ	4				"		I										
23	C 180025 ZSM	6	KI	PS	BAY T	OWEF	RS PAI	RKING	FACI	LITY								
24	C 180026 ZSM	6				"										"		
25	C 170380 ZMM	6		E	EAST 3	3 RD S1	FREET	REZO	ONING						"	"		
26	N 170381 ZRM	6				"		1							"	"		
	-																	
	<u> </u>																	
COMMIS	SION ATTENDANCE		Present (P) Absent (A)				ON VO Opj				- AB	Recu	ise - R					
		С	alendar Numbers	s:														
	.ago, Chair																	
	J. Knuckles, Esq., \	/ice Chair	rman															
	Cappelli, Esq. . Cerullo, III																	
	R. De La Uz																	
Joseph I																		
Richard W. Eaddy																		
Cheryl Cohen Effron																		
Hope Kn	Hope Knight																	
Anna Ha	yes Levin																	
Orlando	Marin																	
Larisa O	rtiz, Commissioners	;																

COMPREHENSIVE

CITY PLANNING CALENDAR

of

The City of New York

CITY PLANNING COMMISSION

WEDNESDAY, MAY 23, 2018

MEETING AT 10:00 A.M. AT NYC CITY PLANNING COMMISSION HEARING ROOM, LOWER CONCOURSE, 120 BROADWAY NEW YORK, NEW YORK



Bill de Blasio, Mayor City of New York

[No. 10]

Prepared by Yvette V. Gruel, Calendar Officer

To view the Planning Commission Calendar and/or the Zoning Resolution on the Internet, visit the Department of City Planning (DCP) home page at: nyc.gov/planning

Α

ii

CITY PLANNING COMMISSION

GENERAL RULES OF PROCEDURE AS PERTAINING TO PUBLIC MEETINGS

- 1. A quorum shall consist of seven members.
- 2. Final action by the Commission shall be by the affirmative vote of not less than seven members.
- 3. Except by unanimous consent, matters upon which public hearing are required by law shall lie over until the next meeting following the public hearing.
- 4. Matters not on the calendar may be considered by unanimous consent.

NOTE - Matters scheduled for public hearing by the City Planning Commission usually appear in three calendars: in Section I, (Scheduling Dates for Future Public Hearings), in Section II, (Reports), and in Section III, (Public Hearings).

NOTICE--CALENDARS: City Planning Commission calendars and disposition sheets are now available on the Department of City Planning's web site (<u>www.nyc.gov/planning</u>).

If you wish to be notified of the web site availability of calendars and disposition sheets, please send your name, organization and E-mail address to the address listed below.

City Planning Commission Calendar Information Office 120 Broadway – 31st Floor New York, New York 10271

For Additional Calendar Information: call (212) 720-3370.

iii B

CITY PLANNING COMMISSION

120 Broadway, 31st Floor, New York, N.Y. 10271

MARISA LAGO, *Chair* KENNETH J KNUCKLES, *Esq., Vice Chairman* Allen P. CAPPELLI, *Esq.* Alfred C. Cerullo, III Michelle R. De la Uz Joseph I. Douek Richard W. Eaddy Cheryl Cohen Effron Hope Knight Anna Hayes Levin Orlando Marin Larisa Ortiz, *Commissioners* Yvette V. Gruel, *Calendar Officer*

The regular public meetings of the Commission shall be held twice monthly on Wednesday at 10:00 a.m. in NYC City Planning Commission Hearing Room, Lower Concourse, 120 Broadway, Manhattan, unless otherwise ordered.

TABLE OF CONTENTS

WEDNESDAY MAY 23, 2018

Roll Call; Approval of Minutes	1
I. Matters to Be Scheduled for Public Hearing on June 13, 2018	1
II. Reports	15
III. Public Hearings	19
IV. Schedule of Meetings: January 1, 2018 – December 31, 2018	28
Community Board Public Hearing Notices are available in the Calendar Information Office, 31 Floor, 120 Broadway, New York, N.Y. 10271	st

The next regular public meeting of the City Planning Commission is scheduled for June 13, 2018.

GENERAL INFORMATION

С

HOW TO PARTICIPATE:

Signing up to speak: Anyone wishing to speak on any of the items listed under "Public Hearing" in this Calendar, is requested to fill out a speaker's slip supplied at the staff desk outside the hearing chambers on the day of the hearing. Speakers on each item will generally be called in the order these slips are submitted, with the exception that public officials will be allowed to speak first. If many people wish to speak on a particular item, statements may be taken alternating every 30 minutes between those speaking in support of the proposal and those speaking in opposition.

Length of Testimony: In order to give others an opportunity to speak, all speakers are asked to limit their remarks to three minutes.

Electronic Comments: Anyone wishing to present facts or to inform the Commission of their view on an item in this calendar, but who cannot or does not wish to speak at the public hearing, may submit comments electronically using the <u>CPC Comments Form</u> that is located on the public meeting page of the Department of City Planning website:

http://www1.nyc.gov/site/planning/about/commission-meetings.page

Written Comments: Anyone wishing to present written facts or to inform the Commission of their view on an item in this calendar, but who cannot or does not wish to speak at the public hearing, may also fill out the form below and return it to the desk outside the hearing chambers, or mail their written comments to:

CITY DI ANNING COMMISSION

Calendar Information Office – 31 st Floor 120 Broadway, New York, N.Y. 10271							
Subject		• •	·				
Date of Hearin	ng	Calendar N	No				
Borough		ULURP No.:	CD No.:				
Position: 0	Opposed						
Ι	n Favor						
Comments:							
Name:							
Organization ((if any)						

MAY 23, 2018

APPROVAL OF THE MINUTES OF the Public Meeting of May 9, 2018

I. PUBLIC HEARINGS OF THE FOLLOWING MATTERS TO BE SCHEDULED FOR WEDNESDAY, JUNE 13, 2018 STARTING AT 10:00 A. M. NYC CITY PLANNING COMMISSION HEARING ROOM, LOWER CONCOURSE, 120 BROADWAY NEW YORK, NEW YORK

BOROUGH OF THE BRONX

No. 1

LSSNY EARLY LIFE CENTER 1/BRONXWORKS SENIOR CENTER

CD 5

C 150314 PQX

IN THE MATTER OF an application submitted by the Administration for Children's Services, the Department for the Aging, and the Department of Citywide Administrative Services, pursuant to Section 197-c of the New York City Charter, for the acquisition of property located at 80 East 181st Street (Block 3178, Lot 32) for continued use as a child care center and a senior center.

Resolution for adoption scheduling June 13, 2018 for a public hearing.

BOROUGH OF MANHATTAN

No. 2

BALTON COMMONS

CD 10

C 180249 HAM

IN THE MATTER OF an application submitted by the Department of Housing Preservation and Development (HPD)

- 1. pursuant to Article 16 of the General Municipal Law of New York State for:
 - a) the designation of property located at 263-267 West 126th Street (Block 1932, Lots 5, 7 and 107), as an Urban Development Action Area; and
 - b) an Urban Development Action Area Project for such area; and
- 2. pursuant to Section 197-c of the New York City Charter for the disposition of such property to a developer selected by HPD

to facilitate a 7-story building containing residential, community facility and commercial space.

Resolution for adoption scheduling June 13, 2018 for a public hearing.

BOROUGH OF BROOKLYN

Nos. 3 & 4

1601 DEKALB AVENUE REZONING

No. 3

CD 4

C 180148 ZMK

IN THE MATTER OF an application submitted by 1601 DeKalb Avenue Owner LLC pursuant to Sections 197-c and 201 of the New York City Charter for an amendment of the Zoning Map, Section No. 13b:

- 1. changing from an R6 District to an R6B District property bounded by Hart Street, a line 400 feet northeasterly of Irving Avenue, DeKalb Avenue, and a line 350 feet northeasterly of Irving Avenue;
- 2. changing from an M1-1 District to an R7A District property bounded by Hart Street, Wyckoff Avenue, DeKalb Avenue, and a line 400 feet northeasterly of Irving Avenue; and
- 3. establishing within the proposed R7A District a C2-4 District bounded by Hart Street, Wyckoff Avenue, DeKalb Avenue, and a line 100 feet southwesterly of Wyckoff Avenue;

as shown on a diagram (for illustrative purposes only) dated February 12, 2018, and subject to the conditions of CEQR Declaration E-465.

Resolution for adoption scheduling June 13, 2018 for a public hearing.

No. 4

CD 4

N 180149 ZRK

IN THE MATTER OF an application submitted by 1601 DeKalb Avenue Owner, LLC, pursuant to Section 201 of the New York City Charter, for an amendment of the Zoning Resolution of the City of New York, modifying Appendix F for the purpose of establishing a Mandatory Inclusionary Housing area.

Matter <u>underlined</u> is new, to be added; Matter struck out is to be deleted; Matter within # # is defined in Section 12-10; * * indicates where unchanged text appears in the Zoning Resolution.

* * *

APPENDIX F Inclusionary Housing Designated Areas and Mandatory Inclusionary Housing Areas

* * *

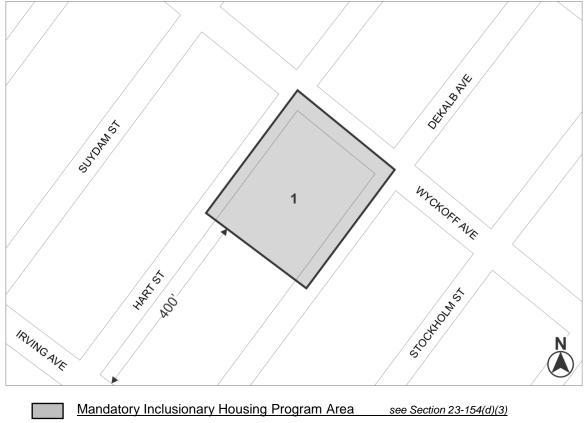
BROOKLYN



Brooklyn Community District 4

* * *

Map 2 - [date of adoption]



Area 1 [date of adoption] — MIH Program Option 1 and Option 2

Portion of Community District 4, Brooklyn

* * *

Resolution for adoption scheduling June 13, 2018 for a public hearing.

Nos. 5, 6 & 7

80 FLATBUSH AVENUE REZONING

No. 5

C 180216 ZMK

N 180217 ZRK

IN THE MATTER OF an application submitted by New York City Educational Construction Fund and 80 Flatbush Avenue, LLC pursuant to Sections 197-c and 201 of the New York City Charter for an amendment of the Zoning Map, Section No. 16c, changing from a C6-2 District to a C6-9 District property bounded by the southeasterly centerline prolongation of Schermerhorn Street, Flatbush Avenue, State Street and 3rd Avenue, as shown on a diagram (for illustrative purposes only) dated February 26th, 2018.

Resolution for adoption scheduling June 13, 2018 for a public hearing.

No. 6

CD 2

CD 2

IN THE MATTER OF an application submitted by the New York City Education Construction Fund and 80 Flatbush Avenue, LLC, pursuant to Section 201 of the New York City Charter, for an amendment of the Zoning Resolution of the City of New York, modifying Article VII, Chapter 4 (Special Permits by the City Planning Commission) relating to modifications of the special permit for school construction in the Special Downtown Brooklyn District, modifying Article X, Chapter 1 (Special Downtown Brooklyn District) and modifying Appendix F (Inclusionary Housing Designated Areas) for the purpose of establishing a Mandatory Inclusionary Housing area.

Matter <u>underlined</u> is new, to be added; Matter struck out is to be deleted; Matter within # # is defined in Section 12-10; *** indicates where unchanged text appears in the Zoning Resolution

ARTICLE VII ADMINISTRATION Chapter 4

Special Permits by the City Planning Commission

* * *

74-75 Educational Construction Fund Projects

74-751 Educational Construction Fund in certain districts

In R5, R6, R7, R8, R9 or R10 Districts, in C1 or C2 Districts mapped within such #Residence Districts#, or in C1-6, C1-7, C1-8, C1-9, C2-6, C2-7, C2-8, C4, C5, C6 or C7 Districts, for combined #school# and #residences# including air rights over #schools# built on a #zoning lot# owned by the New York City Educational Construction Fund, the City Planning Commission may permit utilization of air rights; modify the requirements that open area be accessible to and usable by all persons occupying a #dwelling unit# or #rooming unit# on the #zoning lot# in order to qualify as #open space#; permit ownership, control of access and maintenance of portions of the #open space# to be vested in the New York City Educational Construction Fund or City agency successor in title; permit modification of #yard# regulations and height and setback regulations; permit the distribution of #lot coverage# without regard for #zoning lot lines# for a #zoning lot# containing the Co-op Tech High School in Manhattan Community District 11; authorize the total #floor area#, #open space#, #dwelling units# or #rooming units# permitted by the applicable district regulations on such site to be distributed without regard for district boundaries; and authorize an increase of 25 percent in the number of #dwelling units# or #rooming units# permissible under the applicable district regulations. For the purposes of this Section, a #zoning lot# owned by the New York City Educational Construction Fund may also include a tract of land under single fee ownership or alternate ownership arrangements according to the #zoning lot# definition in Section 12-10, when such tract of land includes a parcel which was the site of a public school listed in the following table.

School	Community District
P.S. 151	CD 8, Manhattan

The total number of #dwelling units# or #rooming units# and #residential floor area# shall not exceed that permissible for a #residential building# on the same #zoning lot#.

The distribution of #bulk# on the #zoning lot# shall permit adequate access of light and air to the surrounding #streets# and properties.

As further conditions for such modifications:

- (a) the #school# and the #residence# shall be #developed# as a unit in accordance with a plan approved by the Commission;
- (b) at least 25 percent of the total #open space# required by the applicable district regulations, or such greater percentage as may be determined by the Commission to be the appropriate minimum percentage, shall be accessible exclusively to the occupants of such #residence# and under the direct control of its management;
- (c) notwithstanding the provisions of Section 23-12 (Permitted Obstructions in Open Space), none of the required #open space# shall include driveways, private streets, open #accessory# off-street parking spaces or open #accessory# off-street loading berths; and
- (d) the Commission shall find that:
 - (1) a substantial portion of the #open space# which is not accessible exclusively to the occupants of such #residence# will be accessible and usable by them on satisfactory terms part-time;
 - (2) playgrounds, if any, provided in conjunction with the #school# will be so designed and sited in relation to the #residence# as to minimize any adverse effects of noise; and
 - (3) all #open space# will be arranged in such a way as to minimize friction among those using #open space# of the #buildings or other structures# on the #zoning lot#.

The Commission shall give due consideration to the landscape design of the #open space# areas. The Commission shall also give due consideration to the relationship of the #development# to the #open space# needs of the surrounding area and may require the provision of a greater amount of total #open space# than the minimum amount required by the applicable district regulation where appropriate for the purpose of achieving the #open space# objectives of the #Residence District# regulations.

The Commission may prescribe other appropriate conditions and safeguards to enhance the character of the surrounding area.

74-752 Educational Construction Fund projects in certain areas

In C6-9 Districts within the #Special Downtown Brooklyn District#, for #developments#, #enlargements# or #conversions# that include one or more #schools# on a tract of land owned by the New York City Educational Construction Fund, the City Planning Commission may permit the modifications set forth in paragraph (a) of this Section. For the purposes of this Section, a tract of land owned by the New York City Educational Construction Fund may also include a tract of land under single fee ownership or alternate ownership arrangements according to the #zoning lot# definition in Section 12-10, when such tract of land includes a parcel which was the site of a public school.

(a) Modifications

The Commission may modify:

- (1) <u>applicable ground floor #use# regulations;</u>
- (2) in a #Mandatory Inclusionary Housing area#, the affordable housing requirements of paragraph (d) of Section 23-154 (Inclusionary Housing);
- (3) other #bulk# regulations, except that the maximum permitted #floor area ratio# may not be increased; and
- (4) #accessory# off-street parking and loading berth requirements.
- (b) Findings

To grant a special permit pursuant to this Section, the Commission shall find that:

- (1) such modifications will facilitate the construction of one or more #schools# on the #zoning lot#;
- (2) such ground floor #use# modifications will improve the layout and design of the #school# or #schools#, shall not have an adverse effect on the #uses# located within any portion of the #zoning lot# and will not impair the essential character of the surrounding area;
- (3) such modifications to the affordable housing requirements in a #Mandatory Inclusionary Housing area# will facilitate significant public infrastructure or public facilities, including one or more #schools#, addressing needs that are not created by the proposed #development#, #enlargement# or #conversion#;
- (4) such #bulk# modifications will result in a better site plan for the #school# or #schools# and will have minimal adverse effects on the surrounding area;
- (5) such parking and loading modifications will improve the layout and design of the school and will not create serious traffic congestion or unduly inhibit vehicular or pedestrian movement and will not impair or adversely affect the development of the surrounding area.

The Commission may prescribe additional conditions and safeguards to minimize adverse effects on the character of the surrounding area.

* * *

ARTICLE X SPECIAL PURPOSE DISTRICTS

Chapter 1 Special Downtown Brooklyn District

* * *

<u>101-05</u> <u>Applicability of Special Permits by the Board of Standards and Appeals</u>

Within the #Special Downtown Brooklyn District#, Section 73-68 (Height and Setback and Yard Modifications) shall not be applicable.

* * *

101-21 Special Floor Area and Lot Coverage Regulations

R7-1 C6-1 C6-4.5 C6-6 <u>C6-9</u>

* * *

(e) In C6-9 Districts

In C6-9 Districts, the maximum permitted #floor area ratio# for #commercial# or #community facility uses# shall be 18.0, and the maximum #residential floor area ratio# shall be 12.0. No #floor area# bonuses shall be permitted.

* * *

101-22 Special Height and Setback Regulations The height of all #buildings or other structures# shall be measured from the #base plane#. The provisions of Section 101-221 (Permitted Obstructions) shall apply to all #buildings# within the #Special Downtown Brooklyn District#.

In R7-1, C5-4, C6-1, and C6-4 and C6-9 Districts, except C6-1A Districts, the underlying height and setback regulations shall not apply. In lieu thereof, all #buildings or other structures# shall comply with the provisions of Section 101-222 (Standard height and setback regulations) or, as an option where applicable, Section 101-223 (Tower regulations). #Buildings or other structures# within the Flatbush Avenue Extension and Schermerhorn Street Height Limitation Areas shall comply with the provisions of Section 101-30 (SPECIAL PROVISIONS WITHIN HEIGHT LIMITATION AREAS). However, the underlying height and setback regulations shall apply to any #Quality Housing building#, except that Quality Housing height and setback regulations shall not be applicable within any R7-1 District mapped within a C2-4 District.

* * *

101-222 Standard Height and Setback Regulations

C2-4/R7-1 C6-1 C6-4.5 C6-6 <u>C6-9</u>

* * *

1102 + 101, 001, 00+ 3, 100 000 1000 000 0000 00000000000000										
	Maxi	mum Base Height	Maximum #building# Heigh							
	Beyond 100 feet	Within 100 feet	Beyond 100 feet	Within 100 feet						
	of a #wide	of a #wide	of a #wide	of a #wide						
District	street#	street#	street#	street#						
C2-4/R7-1	85	85	160	160						
C6-1	125	150	185	210						
C6-4.5 C6-6 <u>C6-9</u>	125	150	250	250						

MAXIMUM BASE HEIGHTS AND MAXIMUM BUILDING HEIGHTS IN C2-4/R7-1, C6-1, C6-4.5, AND C6-6 AND C6-9 DISTRICTS

* * *

101-223 Tower regulations

C5-4 C6-1 C6-4 C6-6 <u>C6-9</u>

* * *

(d) Maximum #building# height

> In C6-1 Districts, the maximum height of a #building or other structure# shall be 495 feet. No height limit shall apply within a C5-4, C6-4, or C6-6 or C6-9 District.

> > * * *

APPENDIX F

BROOKLYN

Inclusionary Housing Designated Areas and Mandatory Inclusionary Housing Areas

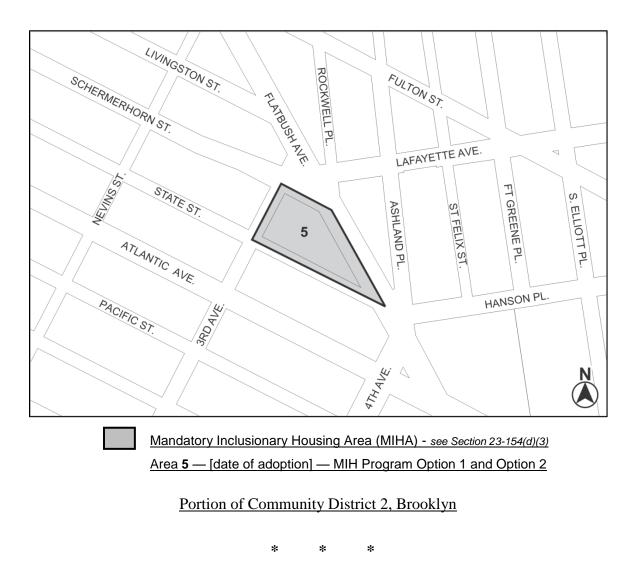
* * * * *

*

Brooklyn Community District 2

* * *

Map 8 – [date of adoption]



Resolution for adoption scheduling June 13, 2018 for a public hearing.

No. 7

CD 2

IN THE MATTER OF an application submitted by New York City Educational Construction Fund and 80 Flatbush Avenue, LLC pursuant to Sections 197-c and 201 of the New York City

C 180218 ZSK

Charter for the grant of a special permit pursuant to Sections 74-752* of the Zoning Resolution to modify:

- 1. the use regulations of Section 101-11 (Special Ground Floor Use Regulations);
- 2. the affordable housing requirements of Section 23-154 (Inclusionary Housing) and Section 23-90 (Inclusionary Housing);
- 3. the bulk requirements of Section 101-223* (Tower Regulations) and Section 101-41 (Special Street Wall Location Regulations);
- 4. the requirements of Section 101-50 (Off-Street Parking and Off-Street Loading Regulations) and Section 25-23 (Requirements Where Group Parking Facilities Are Provided) to waive all required accessory parking; and
- 5. the requirements of Section 36-62 (Required Accessory Off-street Loading Berths) to waive one required loading berth;

in connection with a proposed mixed-use development, on property located at 80 Flatbush Avenue (Block 174, Lots 1, 9, 13, 18, 23 & 24), in a C6-9** District, within the Special Downtown Brooklyn District.

- *Note: A zoning text amendment is proposed to create a new Section 74-752 and to change Section 101-223 of the Zoning Resolution under a concurrent related application (N 180217 ZRK).
- **Note: This site is proposed to be rezoned by changing a C6-2 District to C6-9 District under a concurrent related application for a Zoning Map change (C 180216 ZMK).

Plans for this proposal are on file with the City Planning Commission and may be seen at 120 Broadway, 31st Floor, New York, N.Y. 10271-0001.

Resolution for adoption scheduling June 13, 2018 for a public hearing.

NOTICE

On Wednesday June 13, 2018, at 10:00 a.m., at the CPC Public Hearing Room, located at 120 Broadway, Lower Concourse in Lower Manhattan, a public hearing is being held by the City Planning Commission to receive comments related to a Draft Environmental Impact Statement (DEIS) concerning an application by the New York City Educational

Construction Fund (ECF) for approval of several discretionary actions (ULURP Nos. C180216 ZMK, N180217 ZRK and C180218 ZSK), including a zoning map amendment, zoning text amendments, and a special permit.

The proposed actions would facilitate a proposal by the applicant to construct an approximately 1.1 million square foot mixed-use development containing two schools, retail, office and residential units at 80 Flatbush Avenue (Block 174, Lots 1, 9, 13, 18, 23, 24) in Brooklyn, Community District 2.

Written comments on the DEIS are requested and will be received and considered by ECF, the Lead Agency, through Monday, June 25, 2018.

This hearing is being held pursuant to the State Environmental Quality Review Act (SEQRA) and City Environmental Quality Review (CEQR), CEQR No. 17ECF001K.

II. REPORTS

BOROUGH OF THE BRONX

Nos. 8, 9 & 10

3061 SCENIC PLACE – LAFRIEDA RESIDENCE

No. 8

CD 8

IN THE MATTER OF an application submitted by Patrick LaFrieda pursuant to Section 105-421 of the Zoning Resolution, for the grant of an authorization for modification of topographic features on Tier I sites to allow a vertical enlargement of an existing single-family residence and the reconstruction of an existing retaining wall located at 3061 Scenic Place (Block 5752, Lot 208) within the Special Natural Area District (NA-2).

For consideration.

No. 9

CD 8

IN THE MATTER OF an application submitted by Patrick LaFrieda pursuant to Section 105-425 of the Zoning Resolution, for the grant of an authorization for a modification of botanic environment and tree preservation requirements to allow a vertical enlargement of an existing single-family residence and the reconstruction of an existing retaining wall located at 3061 Scenic Place (Block 5752, Lot 208) within the Special Natural Area District (NA-2).

For consideration.

N 180268 ZAX

N 180269 ZAX

No. 10

N 180270 ZCX

IN THE MATTER OF an application submitted by Patrick LaFrieda pursuant to Section 105-45 of the Zoning Resolution, for the grant of a certification of a restoration plan to facilitate the removal of Department of Buildings violation no. 011018C0801JM, for an unauthorized 105.7 sf vertical enlargement, and 011018C0802JM, for a modification of topographic features and removal of two trees to reconstruct a retaining wall, on a site located at 3061 Scenic Place (Block 5752, Lot 208) within the Special Natural Area District (NA-2).

For consideration.

Nos. 11 & 12

TUROK RESIDENCE

No. 11

CD 8

CD 8

IN THE MATTER OF an application submitted by Michael Turok pursuant to Section 105-421 of the Zoning Resolution, for the grant of an authorization for modification of topographic features on Tier I sites to permit the enlargement of an existing single-family residence, the addition of a generator pad, and the relocation of a freestanding garage and driveway on a site located at 5000 Independence Avenue (Block 5940, Lot 520) within the Special Natural Area District (NA-2).

For consideration.

No. 12

CD 8

IN THE MATTER OF an application submitted by Michael Turok pursuant to Section 105-425 of the Zoning Resolution for the grant of an authorization for a modification of botanic environment and tree preservation requirements to permit the enlargement of an existing singlefamily residence, the addition of a generator pad, and the relocation of a freestanding garage and

N 180258 ZAX

N 180259 ZAX

driveway on a site located at 5000 Independence Avenue (Block 5940, Lot 520) within the Special Natural Area District (NA-2).

For consideration.

No. 13

SAR ACADEMY ELC BUILDING

CD 8

IN THE MATTER OF an application submitted by SAR Academy pursuant to Section 105-41 of the Zoning Resolution, for the grant of a certification that no authorization or special permit is required to facilitate construction of a new Early Learning Center building located on the existing campus of the Salanter Akiba Riverdale Academy located at 655 West 254th Street (Block 5947, Lot 1) within the Special Natural Area District (NA-2).

For consideration.

BOROUGH OF BROOKLYN

No. 14

HRA OFFICE SPACE

CD 13

IN THE MATTER OF a Notice of Intent to acquire office space submitted by the Department of Citywide Administrative Services, pursuant to Section 195 of the New York City Charter for use of property located at 2926 West 19th Street (entirety of Block 7060) as Administrative Offices (Human Resources Administration offices).

(On April 25, 2018, the Commission duly advertised May 9, 2018 for a public hearing. On May 9, 2018, Cal. No. 22, the hearing was closed.)

For consideration.

N 180317 PXK

N 180316 ZCX

BOROUGH OF STATEN ISLAND

No. 15

3 BARTLETT AVENUE

CD 3

IN THE MATTER OF an application submitted by John Manzione for the grant of a certification pursuant to Section 107-08 of the Zoning Resolution to facilitate a future subdivision of one existing zoning lot into two new zoning lots (Block 5511, Existing Lot 47 and Tentative Lots 47 and 50) located near the intersection of Bartlett Avenue and Richmond Valley Road within the Special South Richmond Development District.

Plans for this proposal are on file with the City Planning Commission and may be seen at the Staten Island Office of the Department of City Planning, 130 Stuyvesant Place, 6th Floor, Staten Island, New York, 10301.

For consideration.

No. 16

52 STAFFORD AVENUE

CD 3

IN THE MATTER OF an application submitted by FJN Development Corporation for the grant of a certification pursuant to Section 107-08 of the Zoning Resolution to facilitate a future subdivision of one existing zoning lot into four new zoning lots (Block 5714, Existing Lot 8 and Tentative Lots 8, 9, 10, 11) located at the intersection of Stafford Avenue and Carlton Boulevard within the Special South Richmond Development District.

Plans for this proposal are on file with the City Planning Commission and may be seen at the Staten Island Office of the Department of City Planning, 130 Stuyvesant Place, 6th Floor, Staten Island, New York, 10301.

For consideration.

N 180193 RCR

N 180275 RCR

11 1001/5 KCK

III. PUBLIC HEARINGS

BOROUGH OF BROOKLYN

Nos. 17 & 18

1019-1029 FULTON STREET

No. 17

CD 2

C 180244 HAK

PUBLIC HEARING:

IN THE MATTER OF an application submitted by the Department of Housing Preservation and Development (HPD)

- 1. pursuant to Article 16 of the General Municipal Law of New York State for:
 - a) the designation of properties located at 1027-1029 Fulton Street (Block 1991, Lots 2 & 3), as an Urban Development Action Area; and
 - b) an Urban Development Action Area Project for such area; and
- 2. pursuant to Section 197-c of the New York City Charter for the disposition of such property to a developer selected by HPD

to facilitate a multi-story building containing residential and commercial space.

(On May 9, 2018, Cal. No. 1, the Commission scheduled May 23, 2018 for a public hearing which has been duly advertised.)

Close the hearing.

No. 18

CD 2

C 180245 ZSK

PUBLIC HEARING:

IN THE MATTER OF an application submitted by the NYC Department of Housing Preservation and Development and Fulton Star LLC pursuant to Sections 197-c and 201 of the New York City Charter for the grant of a special permit pursuant to Section 74-533 of the Zoning Resolution to waive all required accessory off-street parking spaces for dwelling units in a proposed mixed use development within a Transit Zone, that includes at least 20 percent of all dwelling units as income-restricted housing units as defined in Section 12-10 (DEFINITIONS), on property located on the west side of Downing Street between Putnam Avenue and Fulton Street (Block 1991, Lot 1, 2, 3, 4, 5, 6, 7, 16, & 106), in an R7A/C2-4 District.

Plans for this proposal are on file with the City Planning Commission and may be seen at 120 Broadway, 31st Floor, New York, N.Y. 10271-0001.

(On May 9, 2018, Cal. No. 2, the Commission scheduled May 23, 2018 for a public hearing which has been duly advertised.)

Close the hearing.

BOROUGH OF QUEENS

No. 19

NORTH CONDUIT AVENUE DEMAPPING

CD 13

C 140187 MMQ

PUBLIC HEARING:

IN THE MATTER OF an application, submitted by 219-25 LLC pursuant to Sections 197-c and 199 of the New York City Charter and Section 5-430 *et seq*. of the New York City Administrative Code for an amendment to the City Map involving:

1. the elimination, discontinuance and closing of a portion of North Conduit Avenue between Springfield Boulevard and 144th Avenue;

2. the adjustment of grades and block dimensions necessitated thereby;

including authorization for any acquisition or disposition of real property related thereto in accordance with Map No. 5025 dated May 12, 2017 and signed by the Borough President.

(On May 9, 2018, Cal. No. 7, the Commission scheduled May 23, 2018 for a public hearing which has been duly advertised.)

Close the hearing.

No. 20

SUNNYSIDE PARK

CD 2

C 180243 PCQ

PUBLIC HEARING:

IN THE MATTER OF an application submitted by the Department of Parks and Recreation and the Department of Citywide Administrative Services, pursuant to Section 197-c of the New York City Charter, for a site selection and acquisition of property located at 50-02 39th Avenue (Block 129, Lot 30) for use as park.

(On May 9, 2018, Cal. No. 10, the Commission scheduled May 23, 2018 for a public hearing which has been duly advertised.)

Close the hearing.

Nos. 21 & 22

40-31 82ND STREET REZONING

No. 21

CD 4

PUBLIC HEARING:

IN THE MATTER OF an application submitted by AA 304 GC TIC LLC pursuant to Sections 197-c and 201 of the New York City Charter for an amendment of the Zoning Map, Section No. 9d:

- 1. eliminating from within an existing R6 District a C1-3 District bounded by a line 180 feet southerly of Roosevelt Avenue, Baxter Avenue, the northwesterly centerline prolongation of Ithaca Street, and 82nd Street; and
- 2. changing from an R6 District to a C4-5X District property bounded by a line 180 feet southerly of Roosevelt Avenue, Baxter Avenue, the northwesterly centerline prolongation of Ithaca Street, and 82nd Street;

as shown on a diagram (for illustrative purposes only) dated January 29, 2018, and subject to the conditions of CEQR Declaration E-463.

(On May 9, 2018, Cal. No. 8, the Commission scheduled May 23, 2018 for a public hearing which has been duly advertised.)

Close the hearing.

No. 22

CD 4

N 180099 ZRQ

PUBLIC HEARING:

IN THE MATTER OF an application submitted by AA 304 GC TIC, LLC, pursuant to Section 201 of the New York City Charter, for an amendment of the Zoning Resolution of the City of New York, modifying Appendix F for the purpose of establishing a Mandatory Inclusionary Housing area.

C 180098 ZMQ

Matter <u>underlined</u> is new, to be added;

Matter struck out is to be deleted;

Matter within # # is defined in Section 12-10;

* * * indicates where unchanged text appears in the Zoning Resolution.

APPENDIX F Inclusionary Housing Designated Areas and Mandatory Inclusionary Housing Areas

*

* * *

* *

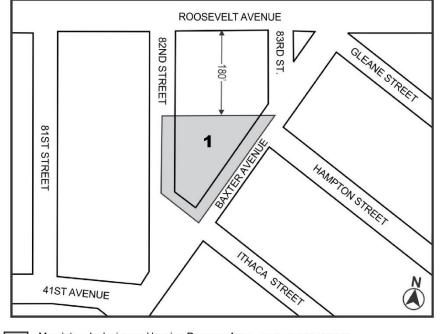
QUEENS

* * *

Queens Community District 4

1

Map 1 - [date of adoption]



Mandatory Inclusionary Housing Program Area see Section 23-154(d)(3) Area 1 — [date of adoption], MIH Program Option 1 and Option 2

Portion of Community District 4, Queens

* * *

(On May 9, 2018, Cal. No. 9, the Commission scheduled May 23, 2018 for a public hearing which has been duly advertised.)

Close the hearing.

BOROUGH OF MANHATTAN

Nos. 23 & 24

KIPS BAY TOWERS PARKING FACILITY

No. 23

CD 6

PUBLIC HEARING:

IN THE MATTER OF an application submitted by The Condominium Board of the Kips Bay Towers Condominium, Inc. pursuant to Sections 197-c and 201 of the New York City Charter for the grant of a special permit pursuant to Section 13-45 (Special Permits for Additional Parking Spaces) and Section 13-455 (Additional parking spaces for existing accessory off-street parking facilities) of the Zoning Resolution to allow an unattended accessory parking lot with a maximum capacity of 68 spaces on the south side of East 33rd Street between First Avenue and Second Avenue on property located at 300-330 East 33rd Street (Block 936, Lots 1001- 4280), in R8 and R8/C2-5 Districts.

Plans for this proposal are on file with the City Planning Commission and may be seen at 120 Broadway, 31st Floor, New York, N.Y. 10271-0001.

(On May 9, 2018, Cal. No. 5, the Commission scheduled May 23, 2018 for a public hearing which has been duly advertised.)

Close the hearing.

24

C 180025 ZSM

No. 24

CD 6

C 180026 ZSM

PUBLIC HEARING:

IN THE MATTER OF an application submitted by The Condominium Board of the Kips Bay Towers Condominium, Inc. pursuant to Sections 197-c and 201 of the New York City Charter for the grant of a special permit pursuant to Section 13-45 (Special Permits for Additional Parking Spaces) and Section 13-455 (Additional parking spaces for existing accessory off-street parking facilities) of the Zoning Resolution to allow an unattended accessory parking lot with a maximum capacity of 69 spaces on the north side of East 30th Street between First Avenue and Second Avenue on property located at 333-343 East 30th Street (Block 936, Lots 1001- 4280), in R8 and R8/C2-5 Districts.

Plans for this proposal are on file with the City Planning Commission and may be seen at 120 Broadway, 31st Floor, New York, N.Y. 10271-0001.

(On May 9, 2018, Cal. No. 6, the Commission scheduled May 23, 2018 for a public hearing which has been duly advertised.)

Close the hearing.

Nos. 25 & 26

EAST 33RD STREET REZONING

No. 25

CD 6

C 170380 ZMM

PUBLIC HEARING:

IN THE MATTER OF an application submitted by 33rd Street Acquisition LLC pursuant to Sections 197-c and 201 of the New York City Charter for an amendment of the Zoning Map, Section No. 8d, changing from an existing R8A District to a C1-9A District property bounded by a line midway between East 33rd Street and East Thirty-Fourth Street, a line 100 feet westerly of First Avenue, East 33rd Street, and a line 300 feet westerly of First Avenue, as shown on a diagram

(for illustrative purposes only) dated January 16th, 2018, and subject to the conditions of CEQR Declaration E-458.

(On May 9, 2018, Cal. No. 3, the Commission scheduled May 23, 2018 for a public hearing which has been duly advertised.)

Close the hearing.

No. 26

CD 6

N 170381 ZRM

PUBLIC HEARING:

IN THE MATTER OF an application submitted by 33rd Street Acquisition, LLC, pursuant to Section 201 of the New York City Charter, for an amendment of the Zoning Resolution of the City of New York, modifying Appendix F for the purpose of establishing a Mandatory Inclusionary Housing area.

Matter <u>underlined</u> is new, to be added; Matter struck out is to be deleted; Matter within # # is defined in Section 12-10; * * indicates where unchanged text appears in the Zoning Resolution.

* * *

APPENDIX F

Inclusionary Housing Designated Areas and Mandatory Inclusionary Housing Areas

* * *

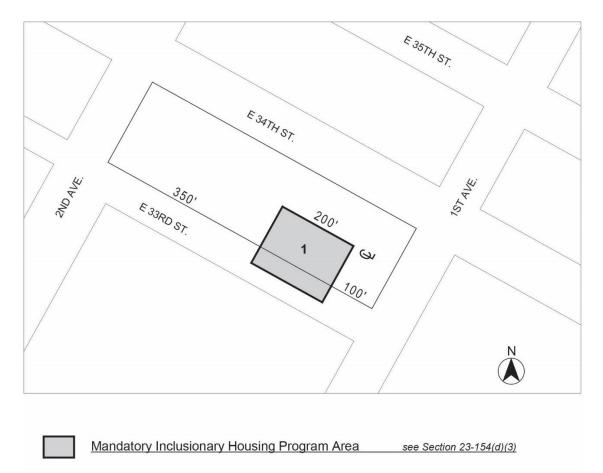
MANHATTAN

* * *

Manhattan Community District 6



Map 2 – [date of adoption]



Area 1 — [date of adoption] MIH Program Option 1

Portion of Community District 6, Manhattan

* * *

(On May 9, 2018, Cal. No. 4, the Commission scheduled May 23, 2018 for a public hearing which has been duly advertised.)

Close the hearing.

27

	SUN	MON	TUE	WED	THU	FRI	SAT
		1 New Year's	2 REVIEW SESSION	CPC 3 PUBLIC MEETING	4	5	6
Z	7	Day 8	9	10	11	12	13
Ν	14	Martin 15 Luther King.jr. Day	16 REVIEW SESSION	CPC 17 PUBLIC MEETING	18	19	20
ANUARY	21	King.jr. Day 22	SESSION 23	MEETING 24	25	26	27
	28	29 REVIEW SESSION	30	CPC 31 PUBLIC MEETING			
					1	2	3
RY	4	5	6	7	8	9	10
FEBRUARY	11	REVIEW12 SESSION Lincoln's B'day	13	CPC 14 PUBLIC MEETING Ash Wednesday	15	16 Chinese New Year	17
FEBI	18	19 Presidents' Day	20	21	22 Washington's Birthday	23	24
	25	26 REVIEW SESSION	27	CPC 28 PUBLIC MEETING			
					1	2	3
Ц	4	5	6	7	8	9	10
MARCH	11	12 REVIEW SESSION	13	CPC 14 PUBLIC MEETING	15	16	17 St. Patrick's Day
Ň	18	19	20	21	22	23	24
	25 Palm Sunday	26 REVIEW SESSION	27	CPC 28 PUBLIC MEETING	29	30 Good Friday	31 First Day Passover
	1 Easter	2	3	4	5	6	7
	8	9 REVIEW SESSION	10	CPC 11 PUBLIC MEETING	12	13	14
APRII	15	16	17	18	19	20	21
AF	22	23 REVIEW SESSION	24	CPC 25 PUBLIC MEETING	26	27	28
	29	30					
			1	2	3	4	5
	6	7 REVIEW SESSION	8	CPC 9 PUBLIC MEETING	10	11	12
MAY	13	14	15	16 First Day Ramadan	17	18	19
<	20	21 REVIEW SESSION	22	CPC 23 PUBLIC MEETING	24	25	26
	27	28 Memorial Day Observed	29	30	31		
						1	2
ш	3	4	5	6	7	8	9
Z	10	11 REVIEW SESSION	12	CPC 13 PUBLIC MEETING	14	15 Eid al-Fitr	16
Ľ	17	18	19	20	21	22	23
	24	25 REVIEW SESSION	26	CPC 27 PUBLIC MEETING	28	29	30

	SUN	MON	TUE	WED	THU	FRI	SAT
	1	2	3	4 Independence Day	5	6	7
	8	9 REVIEW SESSION	10	CPC 11 PUBLIC MEETING	12	13	14
JLY	15	16	17	18	19	20	21
F	22	23 REVIEW SESSION	24	CPC 25 PUBLIC MEETING	26	27	28
	29	30	31	MEETING			
				1	2	3	4
H	5	6 REVIEW SESSION	7	CPC 8 PUBLIC MEETING	9	10	11
Ŋ	12	13	14	15	16	17	18
AUGUSI	19	20 REVIEW SESSION	21	CPC 22 PUBLIC MEETING	23	24	25
	26	27	28	29	30	31	
						1	1
SEPTEMBER	2	Labor Day	4 REVIEW SESSION	CPC 5 PUBLIC MEETING	6	7	8
EMI	9	10 Rosh Hashanah	11	12	13	14	15
EPT	16	17	18	19 Yom Kippur	20	21	22
SI	23	24 REVIEW SESSION	25	CPC 26 PUBLIC MEETING	27	28	29
F	30	1	2	3	4	5	6
ER	7	Columbus 8	9	10	11	12	13
OB	14	15 REVIEW SESSION	16	CPC 17 PUBLIC MEETING	18	19	20
OCTOBER	21	22	23	24	25	26	27
Ľ	28	29 REVIEW SESSION	30	CPC 31 PUBLIC MEETING			
					1	2	3
BER	4	5	6 Election Day	7 Diwali	8	9	10
NOVEMBER	11 Veterans' Day	12 Veterans' Day Observed	13 REVIEW SESSION	CPC 14 PUBLIC MEETING	15	16	17
0	18	19	20	21	22 Thanksgiving	23	24
	25	26	27	28	29	30	
	2	REVIEW 3 SESSION Hanukkah	4	CPC 5 PUBLIC MEETING	6	7	1 8
BER	9	10	11	12	13	14	15
EM	16	17 REVIEW SESSION	18	CPC 19 PUBLIC MEETING	20	21	22
DECEMBER	23	24	25 Christmas	26 Kwanzaa Begins	27	28	29
	30	31	cansunds	DCBILD			

IV. CITY PLANNING COMMISSION 2018 SCHEDULE OF MEETINGS

Review Sessions start at 1:00 PM Public Meetings start at 10:00 AM