CITY PLANNING COMMISSION DISPOSITION SHEET

REMOTE PUBLIC MEETING: Sara Avila, Calendar Officer WEDNESDAY, FEBRUARY 16, 2022 120 Broadway, 30th Floor 10:00 A.M. NYC CITY PLANNING COMMISSION New York, New York 10271 (212) 720-3366 VIA THE NYC ENGAGE PORTAL CAL CD NO. **ULURP NO.** NO. **PROJECT NAME** C.P.C. ACTION C 220134 ZMM 10 ONE 45 / MUSEUM OF CIVIL RIGHTS 1 Scheduled to be Heard on 3/2/22 2 N 220135 ZRM 10 " 3 C 220136 ZSM 10 4 C 220137 ZSM 10 5 C 220137 A ZSM 10 6 C 220142 ZSM 10 7 C 220091 ZSX 6 660-668 EAST FORDHAM ROAD **Favorable Report Adopted** C 210386 ZMK 8 1034-1042 ATLANTIC AVENUE REZONING 8 **Favorable Report Adopted as Modified** 9 8 N 210387 ZRK **Favorable Report Adopted** 10 C 210379 ZSK 8 11 C 210335 ZMK 8 870-888 ATLANTIC AVENUE REZONING 12 N 210336 ZRK 8 **Favorable Report Adopted as Modified Favorable Report Adopted** C 210260 ZSK 8 13 14 N 220217 BDM 2 **WEST VILLAGE BID Forward Report to City Council Favorable Report Adopted NEW PROVIDENCE REDEVELOPMENT - 225 EAST 45TH STREET** C 220131 PSM 6 15 6 16 C 220132 HAM SUTPHIN BOULEVARD BID EXPANSION **Forward Report to City Council** 17 N 220224 BDQ 12 (P) COMMISSION VOTING RECORD: **COMMISSION ATTENDANCE:** Present In Favor - Y Oppose - N Abstain - AB Recuse - R (A) Absent **Calendar Numbers:** 9 10 11 13 15 16 17 18 20 Daniel R. Garodnick Esq., Chair Р ΑВ AΒ AΒ Υ AΒ AΒ AΒ AΒ AB AB AΒ AΒ AB AΒ Kenneth J. Knuckles, Esq., Vice Chairman Ρ Υ Υ Υ γ Υ Υ Υ γ γ **David Burney** Р Υ Υ Υ Υ Υ Υ Υ Υ Υ Υ Υ Υ Υ Υ Allen P. Cappelli, Esq. Р Υ Υ Υ Υ Υ Υ Alfred C. Cerullo, III P Υ Υ γ Υ γ Υ γ Υ R Υ Υ γ Υ R Joseph I. Douek P Υ Υ Υ Υ Υ Υ Υ Υ Υ Υ Υ Υ Υ Υ Richard W. Eaddy P Υ Υ Υ Υ Υ Υ Υ Υ Υ Υ Υ Υ Υ Leah Goodridge Р Υ Ν Ν Ν Ν Ν Ν Υ Υ Υ Υ AΒ AΒ Υ Anna Hayes Levin Р Υ Υ AΒ AΒ AΒ AΒ AΒ AΒ Υ Υ Υ Υ Υ Υ **Orlando Marin** Р Ν Ν Ν Ν Ν Ν Ν Υ Υ Υ Υ Υ Υ Υ Larisa Ortiz P Raj Rampershad, Commissioners Р Υ Υ Υ Υ Υ Υ Υ Υ Υ Υ Υ Υ Υ Υ

MEETING ADJOURNED AT: 12:02 PM

CITY PLANNING COMMISSION DISPOSITION SHEET

REMOTE PUBLIC MEETING: Sara Avila, Calendar Officer WEDNESDAY, FEBRUARY 16, 2022 120 Broadway, 30th Floor 10:00 A.M. NYC CITY PLANNING COMMISSION New York, New York 10271 (212) 720-3366 **VIA THE NYC ENGAGE PORTAL** CAL CD NO. **ULURP NO.** NO. C.P.C. ACTION PROJECT NAME 18 C 210161 ZMQ 6 98-81 QUEENS BOULEVARD REZONING **Favorable Report Adopted** 19 N 210162 ZRQ 6 20 N 220184 ZAR 2 **57 ST. JAMES PLACE Authorization Approved** 21 N 210488 ZAR 2 **303 FLAGG PLACE** 22 N 210490 ZAR 2 23 N 210491 ZAR 2 146-93 GUY BREWER BOULEVARD REZONING 24 C 200246 ZMQ 13 **Hearing Closed** 11 25 N 200247 ZRQ 13 C 210312 ZMK .. **103 LEE AVENUE** 26 1 .. 27 N 210313 ZRK 1 5 28 C 220111 ZMK 3285 FULTON STREET REZONING 5 29 N 220112 ZRK 30 C 210098 ZMK 15 **1220 AVENUE P REZONING** " 15 31 N 210099 ZRK 32 C 210321 ZMX 1 **OUR LADY OF PITY - 272 EAST 151ST STREET REZONING** " 33 N 210322 ZRX 1 **COMMISSION ATTENDANCE:** Present (P) COMMISSION VOTING RECORD: Absent (A) In Favor - Y Oppose - N Abstain - AB Recuse - R **Calendar Numbers:** 22 21 23 Daniel R. Garodnick, Esq., Chair P Υ Υ Υ Kenneth J. Knuckles, Esq., Vice Chairman Р Υ Υ Υ **David Burney** Р Allen P. Cappelli, Esq. Р Υ Υ Υ Alfred C. Cerullo, III Р Υ Joseph I. Douek Р Υ Υ Richard W. Eaddy Р Leah Goodridge Р Υ Υ Υ Anna Hayes Levin Р Υ Υ Υ Orlando Marin Р Υ Υ Larisa Ortiz Р Υ Υ Υ Raj Rampershad, Commissioners Ρ Υ

CITY PLANNING CALENDAR

of

The City of New York

CITY PLANNING COMMISSION

WEDNESDAY, FEBRUARY 16, 2022

MEETING AT 10:00 A.M.

VIA NYC ENGAGE PORTAL



Eric Adams, Mayor City of New York [No. 3] Prepared by Sara Avila, Calendar Officer

To view the Planning Commission Calendar and/or the Zoning Resolution on the Internet, visit the Department of City Planning (DCP) home page at:

nyc.gov/planning

A CITY PLANNING COMMISSION

GENERAL INFORMATION

HOW TO PARTICIPATE:

In support of the City's efforts to contain the spread of COVID-19, the City Planning Commission will hold this public meeting remotely. To join the meeting and comment, please visit NYC Engage at https://www1.nyc.gov/site/nycengage/events/city-planning-commission-public-meeting/331544/1 or dial 877-853-5247 (US Toll-free), 888-788-0099 (US Toll-free), (253) 215-8782 (Toll number) or (213) 338-8477 (Toll number). If calling into the meeting, please use the following Meeting ID 618 237 7396, and when prompted for a participation code, please enter "#" followed by the password "1" when prompted. Instructions on how to participate, as well as materials relating to the meeting, will be posted on NYC Engage in advance of the meeting. To help the meeting host effectively manage the meeting, those who do not intend to actively participate are invited to watch the meeting through the livestream/LINK provided on NYC Engage or the recording that will be posted after the meeting on DCP's website.

Please inform DCP if you need a reasonable accommodation, such as a sign language interpreter, in order to participate in the meeting. Requests for a reasonable accommodation or foreign language assistance should be emailed to AccessibilityInfo@planning.nyc.gov or made by calling 212-720-3508. Requests must be submitted at least five business days before the meeting.

Signing up to speak: Anyone wishing to speak on the items listed under "Public Hearings" in this Calendar should follow the instructions on NYC Engage Portal. Public officials will be given speaking priority. The first five speakers in favor will be heard and given the opportunity to conclude their testimony before the next five speakers in opposition are heard. The hearing will proceed in this manner until all speakers present have had an opportunity to be heard.

Length of Testimony: To give others an opportunity to speak, all speakers are asked to limit their remarks to three minutes.

Written Comments: Anyone wishing to present facts or to inform the Commission of their view on an item in this calendar but who cannot or does not wish to speak at the public hearing, may submit comments electronically using the <u>CPC Comments Form</u> on the public meeting page of the Department of City Planning website:

http://www1.nyc.gov/site/planning/about/commission-meetings.page

Written comments may also be submitted by filling out the form below and mailing to:

CITY PLANNING COMMISSION Calendar Information Office – 31st Floor 120 Broadway, New York, N.Y. 10271

Subject		
	Calendar No	
Borough	ULURP No.:	CD No.:
Position: Opposed	_	
In Favor	_	
Comments:		
Name:		
Organization (if any)		

В

CITY PLANNING COMMISSION

GENERAL RULES OF PROCEDURE AS PERTAINING TO PUBLIC MEETINGS

- 1. A quorum shall consist of seven members.
- 2. Final action by the Commission shall be by the affirmative vote of not less than seven members.
- 3. Except by unanimous consent, matters upon which public hearings are required by law shall lie over until the next meeting following the public hearing.
- 4. Matters not on the calendar may be considered by unanimous consent.

NOTE - Matters scheduled for public hearing by the City Planning Commission usually appear in three calendars: in Section I, (Scheduling Dates for Future Public Hearings), in Section II, (Reports), and in Section III, (Public Hearings).

NOTICE--CALENDARS: City Planning Commission calendars and disposition sheets are now available on the Department of City Planning's web site (www.nyc.gov/planning).

If you wish to be notified of the web site availability of calendars and disposition sheets, please send your name, organization and E-mail address to the address listed below.

City Planning Commission

Calendar Information Office 120 Broadway – 31st Floor New York, New York 10271

For Additional Calendar Information: call (212) 720-3366.

C

CITY PLANNING COMMISSION

120 Broadway, 31st Floor, New York, N.Y. 10271

DANIEL R. GARODNICK, Esq., Chair
KENNETH J. KNUCKLES, Esq., Vice Chairman
DAVID BURNEY
ALLEN P. CAPPELLI, Esq.
ALFRED C. CERULLO, III
JOSEPH I. DOUEK
RICHARD W. EADDY
LEAH GOODRIDGE
ANNA HAYES LEVIN
ORLANDO MARÍN
LARISA ORTIZ

RAJ RAMPERSHAD, Commissioners

SARA AVILA, Calendar Officer

The regular public meetings of the Commission shall be held twice monthly on Wednesday at 10:00 a.m., and will be accessible remotely via Zoom Webinar unless otherwise ordered.

TABLE OF CONTENTS

WEDNESDAY, FEBRUARY 16, 2022

Roll Call; Approval of Minutes	1
I. Matters to Be Scheduled for Public Hearing on March 2, 2022	
II. Reports	
III. Public Hearings	
IV. Schedule of Meetings: January 1, 2022 – December 31, 2022	

Community Board Public Hearing Notices are available in the Calendar Information Office, 31st Floor, 120 Broadway, New York, N.Y. 10271

The Next Regular Public Meeting of the City Planning Commission is scheduled for March 2, 2022 will be held remotely via Zoom Webinar. In the event that the suspension of in-person meeting requirement of the Open Meetings Law lapses, this meeting will be held in person at 120 Broadway, with the remote participation available to the public. Please check our website or NYC.gov/Engage for updates.

FEBRUARY 16, 2022

APPROVAL OF THE MINUTES OF the Special Public Meeting of January 31, 2022

I. PUBLIC HEARINGS OF THE FOLLOWING MATTERS TO BE SCHEDULED FOR WEDNESDAY, MARCH 2, 2022 STARTING AT 10:00 A. M. VIA ZOOM WEBINAR

BOROUGH OF MANHATTAN

Nos. 1 - 6

ONE 45 / MUSEUM OF CIVIL RIGHTS

No. 1

CD 10 C 220134 ZMM

IN THE MATTER OF an application submitted by One45 Lenox LLC pursuant to Sections 197-c and 201 of the New York City Charter for an amendment of the Zoning Map, Section No. 6a:

- 1. eliminating from an existing R7-2 District a C1-4 District bounded by a line midway between West 144th Street and West 145th Street, Lenox Avenue Malcolm X. Boulevard, West 144th Street, and a line 100 feet northwesterly of Lenox Avenue Malcolm X. Boulevard;
- 2. changing from an R7-2 District to a C4-6 District property bounded by a line midway between West 144th Street and West 145th Street, Lenox Avenue Malcolm X. Boulevard, West 144th Street, and a line 100 feet northwesterly of Lenox Avenue Malcolm X. Boulevard; and
- 3. changing from a C8-3 District to a C4-6 District property bounded by West 145th Street, Lenox Avenue Malcolm X. Boulevard, a line midway between West 144th Street and West 145th Street, and a line 160 feet southeasterly of Adam Clayton Powell Jr. Boulevard;

as shown on a diagram (for illustrative purposes only) dated November 15, 2021, and subject to the conditions of CEOR Declaration E-651.

Resolution for adoption scheduling March 2, 2022 for a public hearing.

No. 2

CD 10 N 220135 ZRM

IN THE MATTER OF an application submitted by One45 Lenox LLC, pursuant to Section 201 of the New York City Charter, for an amendment of the Zoning Resolution of the City of New York, modifying Article VII, Chapter 4 for the purpose of amending location of commercial use regulations, and modifying APPENDIX F for the purpose of establishing a Mandatory Inclusionary Housing area.

Matter <u>underlined</u> is new, to be added;

Matter struck out is to be deleted;

Matter within # # is defined in Section 12-10;

* * indicates where unchanged text appears in the Zoning Resolution.

74-744 Modification of use regulations

* * *

(b) Location of #commercial# #uses#

For any #large-scale general development#, the Commission may permit #residentialand non-#residential# #uses# to be arranged within a #building# without regard for the regulations set forth in Section 32-42 (Location Within Buildings) provided that the Commission finds that:

- (1) the #commercial# #uses# are located in a portion of the #mixed# #building#that has separate access to the outside with no opening of any kind to the #residential# portion of the #building# at any story;
- the #commercial# #uses# are not located directly over any #story# containing #dwelling units#, except in C4-6 zoning districts within Community District 10 in

the Borough of Manhattan, where an acoustical barrier provides sufficient noise abatement; and

(3) the modifications shall not have any adverse effect on the #uses# located within the #building#.

* * *

APPENDIX F

Inclusionary Housing Designated Areas and Mandatory Inclusionary Housing Areas

* * *

MANHATTAN

* * *

Manhattan Community District 10

* * *

Map 2 – [date of adoption]



Area # — [date of adoption] — MIH Program Option 1 and Option 2

Portion of Community District 10, Manhattan

* * *

Resolution for adoption scheduling March 2, 2022 for a public hearing.

No. 3

CD 10 C 220136 ZSM

IN THE MATTER OF an application submitted by One45 Lenox LLC pursuant to Sections 197-c and 201 of the New York City Charter for the grant of a special permit pursuant to Section 74-

743 of the Zoning Resolution to modify the tower regulations of Section 35-64 (Special Tower Regulations for Mixed Buildings) of a mixed-use building (Building 1), in connection with a proposed mixed-use development, within a large-scale general development, bounded by West 145th Street, Lenox Avenue – Malcolm X. Boulevard, West 144th Street, a line 100 feet northwesterly of Lenox Avenue – Malcolm X. Boulevard, a line midway between West 144th Street and West 145th Street, and a line 160 feet southeasterly of Adam Clayton Powell Jr. Boulevard (Block 2013, Lots 29, 33, 38, 44 and 50), in a C4-6* District.

* Note: This site is proposed to be rezoned by changing existing R7-2/C1-4 and C8-3 Districts to a C4-6 District, under a concurrent related application for a Zoning Map change (C 220134 ZMM).

Plans for this proposal are on file with the City Planning Commission and may be seen at 120 Broadway, 31st Floor, New York, NY 10271-0001.

Resolution for adoption scheduling March 2, 2022 for a public hearing.

No. 4

CD 10 C 220137 ZSM

IN THE MATTER OF an application submitted by One45 Lenox LLC pursuant to Sections 197-c and 201 of the New York City Charter for the grant of a special permit pursuant to Section 74-744* of the Zoning Resolution to modify requirements of Section 32-42 (Location Within Buildings) to allow commercial uses (banquet hall use & office amenity space) to be located above residential use, and to modify the requirements of Section 32-423 (Limitation on ground floor location) to allow Use Group 9 uses (banquet hall use) to be located within 50 feet of the street wall of a mixed-use building (Building 1), in connection with a proposed mixed-use development, within a large-scale general development, bounded by West 145th Street, Lenox Avenue – Malcolm X. Boulevard, West 144th Street, a line 100 feet northwesterly of Lenox Avenue – Malcolm X. Boulevard, a line midway between West 144th Street and West 145th Street, and a line 160 feet southeasterly of Adam Clayton Powell Jr. Boulevard (Block 2013, Lots 29, 33, 38, 44 and 50), in a C4-6* District.

- * Note: A zoning text amendment is proposed to Section 74-744 under a concurrent related application for a Zoning Text change (N 220135 ZRM).
- ** Note: This site is proposed to be rezoned by changing existing R7-2/C1-4 and C8-3 Districts to a C4-6 District, under a concurrent related application for a Zoning Map change (C 220134 ZMM).

Plans for this proposal are on file with the City Planning Commission and may be seen at 120 Broadway, 31st Floor, New York, NY 10271-0001.

Resolution for adoption scheduling March 2, 2022 for a public hearing.

No. 5

CD 10 C 220137 A ZSM

IN THE MATTER OF an application submitted by One45 Lenox LLC pursuant to Sections 197-c and 201 and proposed for modification pursuant to Section 2-06(c)(1) of the Uniform Land Use Review Procedure of the New York City Charter for the grant of special permits pursuant to:

- 1. Section 74-744(b)* of the Zoning Resolution to modify requirements of Section 32-42 (Location Within Buildings) to allow commercial uses (banquet hall use & office amenity space) to be located above residential use, and to modify the requirements of Section 32-423 (Limitation on ground floor location) to allow Use Group 9 uses (banquet hall use) to be located within 50 feet of the street wall of a mixed-use building (Building 1); and
- 2. Section 74-744(c) of the Zoning Resolution to modify the signage regulations of Section 32-641 (Total Surface Area of Signs), 32-642 (Non-Illuminated Signs), 32-644 (Illuminated or Flashing Signs in C4, C5-4, C6 & C7 Districts), Section 32-652 (Permitted Projection in all other Commercial Districts) and Section 32-655 (Height of Signs in all other Commercial Districts);

in connection with a proposed mixed-use development, within a large-scale general development, bounded by West 145th Street, Lenox Avenue – Malcolm X. Boulevard, West 144th Street, a line 100 feet northwesterly of Lenox Avenue – Malcolm X. Boulevard, a line midway between West 144th Street and West 145th Street, and a line 160 feet southeasterly of Adam Clayton Powell Jr. Boulevard (Block 2013, Lots 29, 33, 38, 44 and 50), in a C4-6* District.

* Note: A zoning text amendment is proposed to Section 74-744(b) under a concurrent related application for a Zoning Text change (N 220135 ZRM).

** Note: This site is proposed to be rezoned by changing existing R7-2/C1-4 and C8-3 Districts to a C4-6 District, under a concurrent related application for a Zoning Map change (C 220134 ZMM).

Plans for this proposal are on file with the City Planning Commission and may be seen at 120 Broadway, 31st Floor, New York, NY 10271-0001.

Resolution for adoption scheduling March 2, 2022 for a public hearing.

No. 6

CD 10 C 220142 ZSM

IN THE MATTER OF an application submitted by One45 Lenox LLC pursuant to Sections 197-c and 201 of the New York City Charter for the grant of a special permit pursuant to Section 74-533 of the Zoning Resolution to reduce the required accessory off-street parking spaces to 130 spaces (20%) for dwelling units in a development within a Transit Zone, that includes at least 20 percent of all dwelling units as income-restricted housing units, in connection with a proposed mixed-use development, within a large-scale general development, bounded by West 145th Street, Lenox Avenue – Malcolm X. Boulevard, West 144th Street, a line 100 feet northwesterly of Lenox Avenue – Malcolm X. Boulevard, a line midway between West 144th Street and West 145th Street, and a line 160 feet southeasterly of Adam Clayton Powell Jr. Boulevard (Block 2013, Lots 29, 33, 38, 44 and 50), in a C4-6* District.

* Note: This site is proposed to be rezoned by changing existing R7-2/C1-4 and C8-3 Districts to a C4-6 District, under a concurrent related application for a Zoning Map change (C 220134 ZMM).

Plans for this proposal are on file with the City Planning Commission and may be seen at 120 Broadway, 31st Floor, New York, NY 10271-0001.

Resolution for adoption scheduling March 2, 2022 for a public hearing.

NOTICE

On Wednesday, March 2, 2022, a public hearing is being held by the City Planning Commission (CPC), accessible remotely, in conjunction with the above ULURP hearing to receive comments related to a Draft Environmental Impact Statement (DEIS) concerning an application by One45 Lenox, LLC (the Applicant). The Applicant is seeking a series of land use actions including a zoning map amendment, zoning text amendments, special permits and CPC certifications (the Proposed Actions) from the City Planning Commission (CPC) to facilitate the development of two mixed-use buildings with mixed income residential, commercial, community facility uses, and a banquet hall/event space (the "Proposed Development") on the proposed development site comprised of Block 2013, Lots 29, 33, 38, 44, and 50 (the "Proposed Development Site") in the West Harlem neighborhood of Manhattan, Community District (CD) 10.

The Proposed Actions would result in approximately 940,900 gross square feet (gsf) development, comprised of 48,000 gsf of community facility use (intended for a Museum of Civil Rights); between approximately 17,700 gsf and 75,000 gsf of commercial office use (a portion of which is intended for a new replacement headquarters for the National Action Network (NAN), a nationally renowned civil rights organization); approximately 866–939 new dwelling units (DUs), a portion of which would be permanently affordable pursuant to Mandatory Inclusionary Housing (MIH); approximately 42,000 gsf of ground-floor retail space; and a banquet hall/event space with a 200-person capacity. The proposed buildings would have an approximately 85-foot tall base and two towers each with a height of approximately 363 feet.

The public hearing will also consider a modification to the Proposed Action (ULURP No C220137 (A) ZSM).

Written comments on the DEIS are requested and will be received and considered by the Lead Agency through 5 p.m. on Monday, March 14, 2022.

For instructions on how to submit comments and participate remotely, please refer to the instructions at the beginning of this agenda.

This hearing is being held pursuant to the State Environmental Quality Review Act (SEQRA) and City Environmental Quality Review (CEQR), CEQR No. 21DCP167M.

II. REPORTS

BOROUGH OF THE BRONX

No. 7

660-668 EAST FORDHAM ROAD

CD 6 C 220091 ZSX

IN THE MATTER OF an application submitted by Shadi Development, LLC pursuant to Sections 197-c and 201 of the New York City Charter for the grant of a special permit pursuant to Section 74-533 of the Zoning Resolution to waive all required accessory off-street parking spaces for dwelling units in a development within a Transit Zone, that includes at least 20 percent of all dwelling units as income-restricted housing units, in connection with a proposed mixed-use development, on property located at 660-668 East Fordham Road (Block 03091, Lots 20, 22, 24, 26 & 27).

Plans for this proposal are on file with the City Planning Commission and may be seen at 120 Broadway, 31st Floor, New York, N.Y. 10271-0001.

(On December 15, 2021, Cal. No. 1, the Commission scheduled January 5, 2022 for a public hearing. On January 5, 2022, Cal. No. 18, the hearing was closed.)

For consideration.

BOROUGH OF BROOKLYN

Nos. 8-10

1034 – 1042 ATLANTIC AVENUE REZONING

No. 8

CD 8 C 210386 ZMK

IN THE MATTER OF an application submitted by EMP Capital Group pursuant to Sections 197-c and 201 of the New York City Charter for an amendment of the Zoning Map, Section No. 16c:

- 1. changing from an M1-1 District to an R7A District property bounded by a line midway between Atlantic Avenue and Pacific Street, Classon Avenue, Pacific Street, and a line 315 feet northwesterly of Classon Avenue;
- 2. changing from an M1-1 District to a C6-3A District property bounded by the northeasterly boundary line of the Long Island Rail Road right-of-way (Atlantic Division), Classon Avenue, a line midway between Atlantic Avenue and Pacific Street, and a line 315 feet northwesterly of Classon Avenue; and
- 3. establishing within the proposed R7A District a C2-4 District bounded by a line midway between Atlantic Avenue and Pacific Street, Classon Avenue, Pacific Street, and a line 315 feet northwesterly of Classon Avenue;

as shown on a diagram (for illustrative purposes only) dated September 20, 2021, and subject to the conditions of CEQR Declaration E-637.

(On December 15, 2021, Cal. No. 2, the Commission scheduled January 5, 2022 for a public hearing. On January 5, 2022, Cal. No. 20, the hearing was closed.)

For consideration.

No. 9

CD 8 N 210387 ZRK

IN THE MATTER OF an application submitted by EMP Capital Group pursuant to Section 201 of the New York City Charter, for an amendment of the Zoning Resolution of the City of New York, modifying Article III Chapter 5 for the purpose of amending street wall location regulations and modifying APPENDIX F for the purpose of establishing a Mandatory Inclusionary Housing area.

Matter <u>underlined</u> is new, to be added;

Matter struck out is to be deleted;

Matter within # # is defined in Section 12-10;

* * indicates where unchanged text appears in the Zoning Resolution

ARTICLE III COMMERCIAL DISTRICT REGULATIONS

* * *

Chapter 5

Bulk Regulations for Mixed Buildings in Commercial Districts

* * *

35-60

MODIFICATION OF HEIGHT AND SETBACK REGULATIONS

* * *

35-66

Special Height and Setback Provisions for Certain Areas

* * *

<u>35-663</u>

<u>Special height and setback provisions in C6-3A Districts along Atlantic Avenue within Community District 8, Borough of Brooklyn</u>

In C6-3A Districts in Community District 8, in the Borough of Brooklyn, for a #zoning lot# with frontage along Atlantic Avenue, the #street wall# provisions of paragraph (a) of Section 35-651 shall apply along the Atlantic Avenue #street# frontage.

* * *

APPENDIX F

Inclusionary Housing Designated Areas and Mandatory Inclusionary Housing Areas

* * *

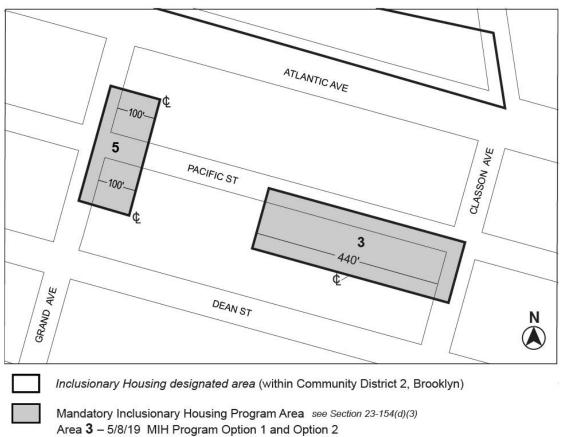
BROOKLYN

* * *

Brooklyn Community District 8

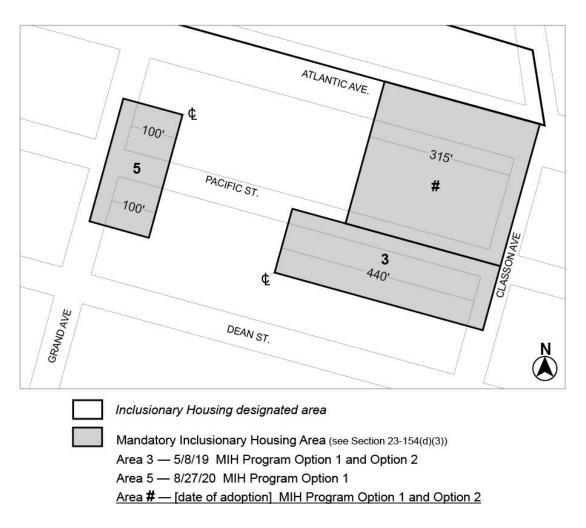
Map 3 – [date of adoption]

[EXISTING MAP]



Area 5 - 8/27/20 MIH Program Option 1

[PROPOSED MAP]



Portion of Community District 8, Brooklyn

* * *

(On December 15, 2021, Cal. No. 3, the Commission scheduled January 5, 2022 for a public hearing. On January 5, 2022, Cal. No. 21, the hearing was closed.)

No. 10

CD 8 C 210379 ZSK

IN THE MATTER OF an application submitted by EMP Capital Group pursuant to Sections 197-c and 201 of the New York City Charter for the grant of a special permit pursuant to Section 74-533 of the Zoning Resolution to reduce the required number of accessory off-street parking spaces to 20 for dwelling units in a development within a Transit Zone, that includes at least 20 percent of all dwelling units as income-restricted housing units, in connection with a proposed mixed-use development on property located at 1034 -1042 Atlantic Avenue (Block 1125, Lots 29 and 33) in R7A/C2-4* and C6-3A* Districts.

* Note: The site is proposed to be rezoned by changing an existing M1-1 District to R7A/C2-4 and C6-3A Districts under a concurrent related application for a Zoning Map change (C 210386 ZMK).

Plans for this proposal are on file with the City Planning Commission and may be seen at 120 Broadway, 31st Floor, New York, NY, 10271-0001.

(On December 15, 2021, Cal. No. 4, the Commission scheduled January 5, 2022 for a public hearing. On January 5, 2022, Cal. No. 22, the hearing was closed.)

For consideration.

Nos. 11-13

870 - 888 ATLANTIC AVENUE REZONING

No. 11

CD 8 C 210335 ZMK

IN THE MATTER OF an application submitted by Y & T Development LLC pursuant to Sections 197-c and 201 of the New York City Charter for an amendment of the Zoning Map, Section No. 16c, by changing from an existing M1-1 District to a C6-3A District bounded by the northerly side of Atlantic Avenue, a line 200 feet westerly of Underhill Avenue, centerline of Atlantic Avenue and Pacific Street, and a line 200 feet westerly of Vanderbilt Avenue as shown on a diagram (for illustrative purposes only) dated September 20, 2021.

(On December 15, 2021, Cal. No. 5, the Commission scheduled January 5, 2022 for a public hearing. On January 5, 2022, Cal. No. 23, the hearing was closed.)

For consideration.

No. 12

CD 8 N 210336 ZRK

IN THE MATTER OF an application submitted by Y & T Development LLC pursuant to Section 201 of the New York City Charter, for an amendment of the Zoning Resolution of the City of New York, modifying Article III Chapter 5 for the purpose of amending street wall location regulations and modifying APPENDIX F for the purpose of establishing a Mandatory Inclusionary Housing area.

Matter <u>underlined</u> is new, to be added;

Matter struck out is to be deleted;

Matter within # # is defined in Section 12-10;

* * indicates where unchanged text appears in the Zoning Resolution

ARTICLE III COMMERCIAL DISTRICT REGULATIONS

* * *

Chapter 5

Bulk Regulations for Mixed Buildings in Commercial Districts

* * *

35-60

MODIFICATION OF HEIGHT AND SETBACK REGULATIONS

* * *

Special Height and Setback Provisions for Certain Areas

* * *

<u>35-663</u>

<u>Special Height and Setback Provisions in C6-3A Districts along Atlantic Avenue within</u> <u>Community District 8, Borough of Brooklyn</u>

In C6-3A Districts in Community District 8, in the Borough of Brooklyn, for a #zoning lot# with frontage along Atlantic Avenue, the #street wall# provisions of paragraph (a) of Section 35-651 shall apply along the Atlantic Avenue #street# frontage.

* * *

APPENDIX F

Inclusionary Housing Designated Areas and Mandatory Inclusionary Housing Areas

* * *

BROOKLYN

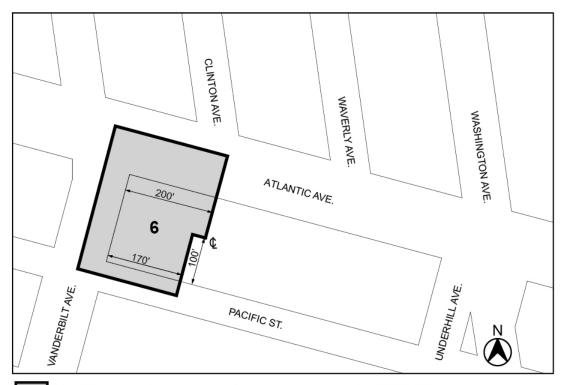
* * *

Brooklyn Community District 8

* * *

Map 4 – [Date of adoption]

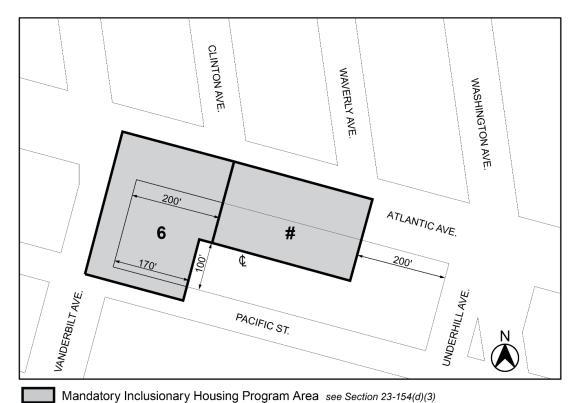
[EXISTING MAP]



Mandatory Inclusionary Housing Program Area see Section 23-154(d)(3)

Area 6 – 9/23/21 MIH Program Option 1 and Deep Affordability Option

[PROPOSED MAP]



Area 6 – 9/23/21 MIH Program Option 1 and Deep Affordability Option

Area # – [date of adoption] MIH Program Option 2 and Workforce Option

Portion of Community District 8, Brooklyn

* * *

(On December 15, 2021, Cal. No. 6, the Commission scheduled January 5, 2022 for a public hearing. On January 5, 2022, Cal. No. 24, the hearing was closed.)

No. 13

CD 8 C 210260 ZSK

IN THE MATTER OF an application submitted by Y & T Development LLC pursuant to Sections 197-c and 201 of the New York City Charter for the grant of a special permit pursuant to Section 74-533 of the Zoning Resolution to reduce the number of required accessory off-street parking spaces for dwelling units in a development within a Transit Zone, that includes at least 20 percent of all dwelling units as income-restricted housing units, in connection with a proposed mixed-use development, on property generally bounded by the northerly side of Atlantic Avenue, a line 200 feet westerly of Underhill Avenue, centerline of Atlantic Avenue and Pacific Street, and a line 200 feet westerly of Vanderbilt Avenue (Block 1122, Lots 21 & 26), in a C6-3A* District.

* Note: The development site is proposed to be rezoned by changing an existing M1-1 District to C6-3A District under a concurrent related application for a Zoning Map change (C 210335 ZMK).

Plans for this proposal are on file with the City Planning Commission and may be seen at 120 Broadway, 31st Floor, New York, N.Y. 10271-0001.

(On December 15, 2021, Cal. No. 7, the Commission scheduled January 5, 2022 for a public hearing. On January 5, 2022, Cal. No. 25, the hearing was closed.)

For consideration.

BOROUGH OF MANHATTAN

No. 14

WEST VILLAGE BID

CD 2 N 220217 BDM

IN THE MATTER OF an application submitted by New York City Department of Small Business Services on behalf of the West Village Business Improvement District Steering Committee pursuant to Section 25-405(a) of Chapter 4 of Title 25 of the Administrative Code of the City of New York, as amended, concerning the establishment of the West Village Business Improvement District.

(On January 5, 2022, Cal. No. 3, the Commission scheduled January 19, 2022 for a public hearing. On January 19, 2022. Cal. No. 14, the hearing was closed.)

For consideration.

Nos. 15 & 16

NEW PROVIDENCE REDEVELOPMENT - 225 EAST 45TH STREET

No. 15

CD 6 C 220131 PSM

IN THE MATTER OF an application submitted by the Department of Housing Preservation and Development (HPD) and the Department of Homeless Services (DHS), pursuant to Section 197-c of the New York City Charter, modifying the restriction limiting the capacity of the shelter facility located at 215-225 East 45th Street (Block 1319, Lots 8 and 11) for use as supportive and affordable housing.

(On January 5, 2022, Cal. No. 4, the Commission scheduled January 19, 2022 for a public hearing. On January 19, 2022. Cal. No. 16, the hearing was closed.)

For consideration.

No. 16

CD 6 C 220132 HAM

IN THE MATTER OF an application submitted by the Department of Housing Preservation and Development (HPD)

- 1) pursuant to Article 16 of the General Municipal Law of New York State for:
 - 1. the designation of property located at 215-225 East 45th Street (Block 1319, Lots 8 and 11) as an Urban Development Action Area; and
 - 2. an Urban Development Action Area Project for such area; and

2) pursuant to Section 197-c of the New York City Charter for the disposition of such property to a developer to be selected by HPD;

to facilitate a development containing approximately 171 shelter beds and 130 supportive and affordable housing units.

(On January 5, 2022, Cal. No. 5, the Commission scheduled January 19, 2022 for a public hearing. On January 19, 2022. Cal. No. 17, the hearing was closed.)

For consideration.

BOROUGH OF QUEENS

No. 17

SUTPHIN BOULEVARD BID EXPANSION

CD 12 N 220224 BDQ

IN THE MATTER OF an application submitted by New York City Department of Small Business Services pursuant to Section 25-405(a) of Chapter 4 of Title 25 of the Administrative Code of the City of New York, as amended, concerning amending of the Sutphin Boulevard Business Improvement District.

(On January 5, 2022, Cal. No. 6, the Commission scheduled January 19, 2022 for a public hearing. On January 19, 2022. Cal. No. 10, the hearing was closed.)

Nos. 18 & 19

98-81 QUEENS BOULEVARD REZONING

No. 18

CD 6 C 210161 ZMQ

IN THE MATTER OF an application submitted by Trylon LLC pursuant to Sections 197-c and 201 of the New York City Charter for an amendment of the Zoning Map, Section No. 14a:

- 1. eliminating from within an existing R7-1 District a C1-2 District bounded by 66th Avenue, 99th Street, 66th Road and Queens Boulevard;
- 2. changing from an R7-1 District to an R8X District property bounded by 66th Avenue, 99th Street, 66th Road and Queens Boulevard; and
- 3. establishing within the proposed R8X District a C2-4 District bounded by 66th Avenue, 99th Street, 66th Road and Queens Boulevard;

as shown on a diagram (for illustrative purposes only) dated October 4, 2021, and subject to the conditions of CEQR Declaration E-634.

(On January 5, 2022, Cal. No. 7, the Commission scheduled January 19, 2022 for a public hearing. On January 19, 2022. Cal. No. 12, the hearing was closed.)

For consideration.

No. 19

CD 6 N 210162 ZRQ

IN THE MATTER OF an application submitted by Trylon, LLC, pursuant to Section 201 of the New York City Charter, for an amendment of the Zoning Resolution of the City of New York, modifying APPENDIX F for the purpose of establishing an Mandatory Inclusionary Housing area.

Matter <u>underlined</u> is new, to be added;

Matter struck out is to be deleted;

Matter within # # is defined in Section 12-10;

* * indicates where unchanged text appears in the Zoning Resolution.

* * *

APPENDIX F

Inclusionary Housing Designated Areas and Mandatory Inclusionary Housing Areas

* * *

QUEENS

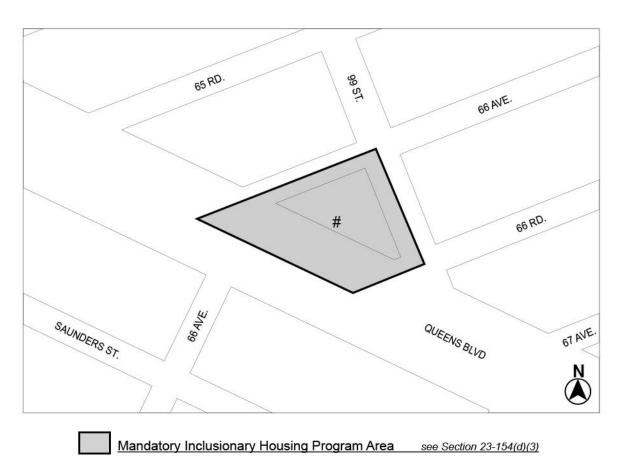
* * *

Queens Community District 6

* * *

Map 4 – [date of adoption]

[PROPOSED MAP]



Area # — [date of adoption] — MIH Program Option 1 and Option 2

Portion of Community District 6, Queens

* * *

(On January 5, 2022, Cal. No. 8, the Commission scheduled January 19, 2022 for a public hearing. On January 19, 2022. Cal. No. 13, the hearing was closed.)

BOROUGH OF STATEN ISLAND

No. 20

57 ST. JAMES PLACE

CD 2 N 220184 ZAR

IN THE MATTER OF an application submitted by Richard Cardinale for the grant of an authorization pursuant to Section 105-421 of the Zoning Resolution to facilitate the construction of an in-ground pool and patio area within the Special Natural Area District.

Plans for this proposal are on file with the City Planning Commission and may be seen at the Staten Island Office of the Department of City Planning, 130 Stuyvesant Place, 6th Floor, Staten Island, New York, 10301.

For consideration.

Nos. 21-23

303 FLAGG PLACE

No. 21

CD 2 N 210488 ZAR

IN THE MATTER OF an application submitted by Sam Antonio for the grant of an Authorization pursuant to Section 105-422 of the Zoning Resolution for development of a three-story, single-family home on a Tier II site at 303 Flagg Place (Block 898, Lot 9) within the Special Natural Area District.

Plans for this proposal are on file with the City Planning Commission and may be seen at the Staten Island Office of the Department of City Planning, 130 Stuyvesant Place, 6th Floor, Staten Island, New York, 10301.

No. 22

CD 2 N 210490 ZAR

IN THE MATTER OF an application submitted by Sam Antonio for the grant of an Authorization pursuant to Section 105-433 of the Zoning Resolution for the modification of grading controls to facilitate the development of a three-story, single-family house at 303 Flagg Place (Block 898, Lot 9) within the Special Natural Area District.

Plans for this proposal are on file with the City Planning Commission and may be seen at the Staten Island Office of the Department of City Planning, 130 Stuyvesant Place, 6th Floor, Staten Island, New York, 10301.

For consideration.

No. 23

CD 2 N 210491 ZAR

IN THE MATTER OF an application submitted by Sam Antonio for the grant of an Authorization pursuant to Section 105-433 of the Zoning Resolution for the modification of driveway requirements to facilitate the development of a three-story, single-family house at 303 Flagg Place (Block 898, Lot 9) within the Special Natural Area District.

Plans for this proposal are on file with the City Planning Commission and may be seen at the Staten Island Office of the Department of City Planning, 130 Stuyvesant Place, 6th Floor, Staten Island, New York, 10301.

III. PUBLIC HEARINGS

BOROUGH OF QUEENS

Nos. 24 & 25

146-93 GUY BREWER BLVD REZONING

No. 24

CD 13 C 200246 ZMQ

PUBLIC HEARING:

IN THE MATTER OF an application submitted by Ranbir LLC pursuant to Sections 197-c and 201 of the New York City Charter for an amendment of the Zoning Map, Section No. 19b:

- 1. changing from an R3-2 District to an R6A District property bounded by 146th Terrace, a line 100 feet easterly of Guy R. Brewer Boulevard, 147th Avenue, and Guy R. Brewer Boulevard; and
- 2. establishing within the proposed R6A District a C2-2 District bounded by 146th Terrace, a line 100 feet easterly of Guy R. Brewer Boulevard, 147th Avenue, and Guy R. Brewer Boulevard;

as shown on a diagram (for illustrative purposes only) dated November 1, 2021, and subject to the conditions of CEQR Declaration E-646.

(On January 31, 2022, Cal. No. 9, the Commission scheduled February 16, 2022 for a public hearing which has been duly advertised.)

Close the hearing.

No. 25

CD 13 N 200247 ZRQ

IN THE MATTER OF an application submitted by Ranbir LLC pursuant to Section 201 of the New York City Charter, for an amendment of the Zoning Resolution of the City of New York, modifying APPENDIX F for the purpose of establishing a Mandatory Inclusionary Housing area.

Matter <u>underlined</u> is new, to be added;

Matter struck out is to be deleted;

Matter within ## is defined in Section 12-10;

* * indicates where unchanged text appears in the Zoning Resolution.

* * *

APPENDIX F

Inclusionary Housing Designated Areas and Mandatory Inclusionary Housing Areas

* * *

QUEENS

* * *

Queens Community District 13

* * *

Map 1 – [date of adoption]

[PROPOSED MAP]



Area 1 — [date of adoption] — MIH Program Option 1 and Option 2

Portion of Community District 13, Queens

* * *

(On January 31, 2022, Cal. No. 10, the Commission scheduled February 16, 2022 for a public hearing which has been duly advertised.)

Close the hearing.

BOROUGH OF BROOKLYN

Nos. 26 & 27

103 LEE AVENUE

No. 26

CD 1 C 210312 ZMK

PUBLIC HEARING:

IN THE MATTER OF an application submitted by Sbeny Holdings LLC pursuant to Sections 197-c and 201 of the New York City Charter for an amendment of the Zoning Map, Section No. 12d:

- 1. eliminating from within an existing R6 District a C1-3 District bounded by Williamsburg Street East, Lee Avenue, and the southwesterly prolongation of a line midway between Keap Street and Hooper Street;
- 2. changing from an R6 District to an R7X District property bounded by Williamsburg Street East, Keap Street and its southwesterly centerline prolongation, a line 100 feet northeasterly of Lee Avenue, and a line midway between Keap Street and Hooper Street and its southwesterly prolongation; and
- 3. establishing within the proposed R7X District a C2-4 District bounded by Williamsburg Street East, Keap Street and its southwesterly centerline prolongation, a line 100 feet northeasterly of Lee Avenue, and a line midway between Keap Street and Hooper Street and its southwesterly prolongation;

as shown on a diagram (for illustrative purposes only) dated November 15, 2021.

(On January 31, 2022, Cal. No. 7, the Commission scheduled February 16, 2022 for a public hearing which has been duly advertised.)

No. 27

CD 1 N 210313 ZRK

PUBLIC HEARING:

IN THE MATTER OF an application submitted by Sbeny Holdings LLC pursuant to Section 201 of the New York City Charter, for an amendment of the Zoning Resolution of the City of New York, modifying APPENDIX F for the purpose of establishing a Mandatory Inclusionary Housing area.

Matter <u>underlined</u> is new, to be added;

Matter struck out is to be deleted;

Matter within # # is defined in Section 12-10;

* * indicates where unchanged text appears in the Zoning Resolution.

* * *

APPENDIX F

Inclusionary Housing Designated Areas and Mandatory Inclusionary Housing Areas

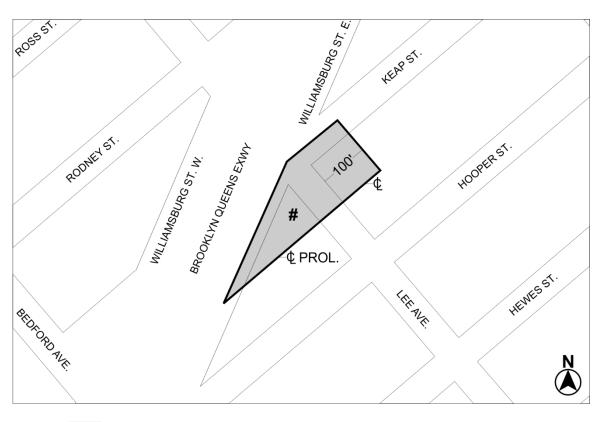
* * *

BROOKLYN

Brooklyn Community District 1

* * *

Map 5 – [date of adoption]



Mandatory Inclusionary Housing Area see Section 23-154(d)(3)

Area # — [date of adoption] — MIH Program Option 1 and Option 2

Portion of Community District 1, Brooklyn

* * *

(On January 31, 2022, Cal. No. 8, the Commission scheduled February 16, 2022 for a public hearing which has been duly advertised.)

Close the hearing.

Nos. 28 & 29

3285 FULTON STREET REZONING

No. 28

CD 5 C 220111 ZMK

PUBLIC HEARING:

IN THE MATTER OF an application submitted by MHANY Management, Inc. and Cypress Hills Local Development Corporation pursuant to Sections 197-c and 201 of the New York City Charter for an amendment of the Zoning Map, Section No. 17c:

- 1. eliminating from within an existing R5 District a C2-3 District bounded by a line 150 feet northerly of Fulton Street, Pine Street, Fulton Street, and Euclid Avenue Father John Kreg Place;
- 2. changing from an R5 District to an R7A District property bounded by a line 100 feet northerly of Fulton Street, Pine Street, Fulton Street, and Euclid Avenue Father John Kreg Place;
- 3. establishing within the proposed R7A District a C2-4 District bounded by a line 100 feet northerly of Fulton Street, Pine Street, Fulton Street, and Euclid Avenue Father John Kreg Place; and
- 4. establishing a Special Enhanced Commercial District (EC-6) bounded by a line 100 feet northerly of Fulton Street, Pine Street, Fulton Street, and Euclid Avenue Father John Kreg Place

as shown on a diagram (for illustrative purposes only) dated November 1, 2021, and subject to the conditions of CEQR Declaration E-654.

(On January 31, 2022, Cal. No. 3, the Commission scheduled February 16, 2022 for a public hearing which has been duly advertised.)

Close the hearing.

No. 29

CD 5 N 220112 ZRK

PUBLIC HEARING:

IN THE MATTER OF an application submitted by MHANY Management, Inc. and Cypress Hills Local Development Corporation pursuant to Section 201 of the New York City Charter, for an amendment of the Zoning Resolution of the City of New York, modifying Article XIII, Chapter 2 (Special Enhanced Commercial District), and modifying APPENDIX F for the purpose of establishing a Mandatory Inclusionary Housing area.

Matter <u>underlined</u> is new, to be added; Matter struck out is to be deleted;

Whater struck out is to be defeted,

Matter within # # is defined in Section 12-10;

* * indicates where unchanged text appears in the Zoning Resolution

ARTICLE XIII SPECIAL PURPOSE DISTRICTS

Chapter 2 Special Enhanced Commercial District (EC)

* * *

132-10 GENERAL PROVISIONS * * *

132-11 Special Enhanced Commercial Districts Specified

The #Special Enhanced Commercial District# is mapped in the following areas:

* * *

(f) #Special Enhanced Commercial District# 6

The #Special Enhanced Commercial District# 6 (EC-6) is established on April 20, 2016, on the following #designated commercial streets# as indicated on zoning map 17c:

(1) Fulton Street, in the Borough of Brooklyn, between Sheffield Avenue and Euclid Avenue Pine Street.

* * *

APPENDIX F

Inclusionary Housing Designated Areas and Mandatory Inclusionary Housing Areas

* * *

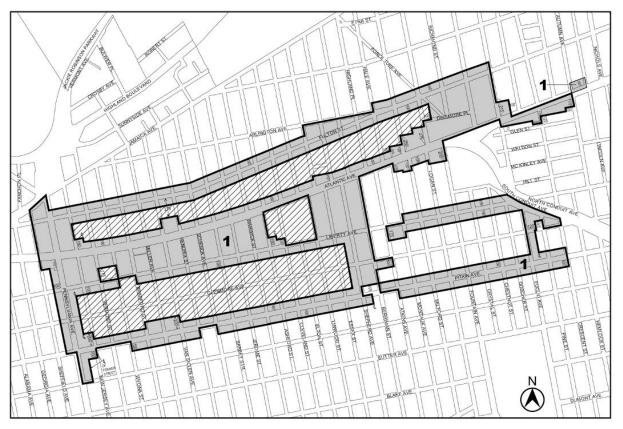
BROOKLYN

* * *

Brooklyn Community District 5

Map 1 [date of adoption]

[EXISTING MAP]

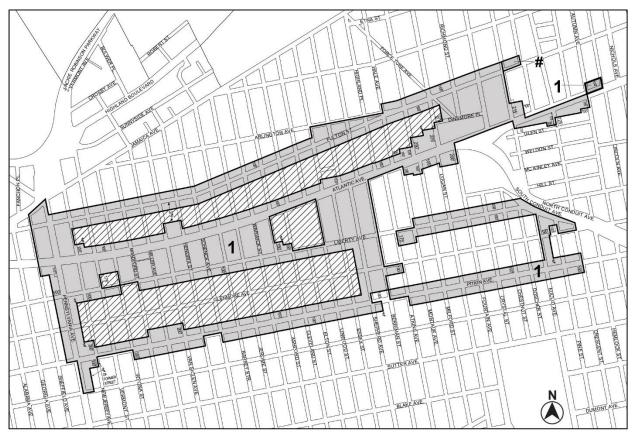


Mandatory Inclusionary Housing Program Area see Section 23-154(d)(3)

Area 1 — 4/20/16 MIH Program Option 1 and Deep Affordability Option

Excluded area

[PROPOSED MAP]



Mandatory Inclusionary Housing Program Area see Section 23-154(d)(3)

Area **1** – 4/20/16 MIH Program Option 1 and Deep Affordability Option

Area **#**– [date of adoption] MIH Program Options 1 and 2

Excluded area

Portion of Community District 5, Brooklyn

* * *

(On January 31, 2022, Cal. No. 4, the Commission scheduled February 16, 2022 for a public hearing which has been duly advertised.)

Nos. 30 & 31

1220 AVENUE P REZONING

No. 30

CD 15 C 210098 ZMK

PUBLIC HEARING:

IN THE MATTER OF an application submitted by Omni Enterprises, LLC pursuant to Sections 197-c and 201 of the New York City Charter for an amendment of the Zoning Map, Section No. 22d, by changing from an R5B District to an R7A District property bounded by Avenue P, East 13th Street, a line 140 feet southerly of Avenue P, East 12th Street, a line 100 feet southerly of Avenue P, and a line midway between Coney Island Avenue and East 12th Street, as shown on a diagram (for illustrative purposes only) dated November 1, 2021, and subject to the conditions of CEOR Declaration E-653.

(On January 31, 2022, Cal. No. 5, the Commission scheduled February 16, 2022 for a public hearing which has been duly advertised.)

Close the hearing.

No. 31

CD 15 N 210099 ZRK

PUBLIC HEARING:

IN THE MATTER OF an application submitted by Omni Enterprises, LLC pursuant to Section 201 of the New York City Charter, for an amendment of the Zoning Resolution of the City of New York, modifying APPENDIX F for the purpose of establishing a Mandatory Inclusionary Housing area.

Matter underlined is new, to be added;

Matter struck out is to be deleted;

Matter within # # is defined in Section 12-10;

* * indicates where unchanged text appears in the Zoning Resolution.

* * *

APPENDIX F

Inclusionary Housing Designated Areas and Mandatory Inclusionary Housing Areas

* * *

BROOKLYN

* * *

Brooklyn Community District 15

* * *

Map 1 – [date of adoption]

[PROPOSED MAP]



Mandatory Inclusionary Housing Program Area (see Section 23-154(d)(3))

Area 1 — [date of adoption] — MIH Program Option 1 and Option 2

Portion of Community District 15, Brooklyn

* * *

(On January 31, 2022, Cal. No. 6, the Commission scheduled February 16, 2022 for a public hearing which has been duly advertised.)

BOROUGH OF THE BRONX

No. 32 & 33

OUR LADY OF PITY - 272 EAST 151ST STREET REZONING

No. 32

CD 1 C 210321 ZMX

PUBLIC HEARING:

IN THE MATTER OF an application submitted by Our Lady of Pity Apartments LLC pursuant to Sections 197-c and 201 of the New York City Charter for an amendment of the Zoning Map, Section No. 6a, by changing from an R6 District to an R7A District property bounded by East 151st Street, a line 220 feet southeasterly of Morris Avenue, a line midway between East 150th Street and East 151st Street, a line 270 feet southeasterly of Morris Avenue, East 150th Street, and Morris Avenue, as shown on a diagram (for illustrative purposes only) dated November 1, 2021, and subject to the conditions of CEQR Declaration E-652.

(On January 31, 2022, Cal. No. 1, the Commission scheduled February 16, 2022 for a public hearing which has been duly advertised.)

Close the hearing.

No. 33

CD 1 N 210322 ZRX

PUBLIC HEARING:

IN THE MATTER OF an application submitted by Our Lady of Pity Apartments LLC pursuant to Section 201 of the New York City Charter, for an amendment of the Zoning Resolution of the City of New York, modifying APPENDIX F for the purpose of establishing a Mandatory Inclusionary Housing area.

Matter <u>underlined</u> is new, to be added; Matter struck out is to be deleted; Matter within # # is defined in Section 12-10; * * * indicates where unchanged text appears in the Zoning Resolution.

* * *

APPENDIX F

Inclusionary Housing Designated Areas and Mandatory Inclusionary Housing Areas

THE BRONX

The Bronx Community District 1

* * *

Map 10 - (date of adoption)



Mandatory Inclusionary Housing Area (see Section 23-154(d)(3))

Area 4 — [date of adoption] — MIH Program Option 1 and Option 2

Portion of Community District 1, The Bronx

* * *

(On January 31, 2022, Cal. No. 2, the Commission scheduled February 16, 2022 for a public hearing which has been duly advertised.)

IV. CITY PLANNING COMMISSION 2022 SCHEDULE OF MEETINGS

П	SUN	MON	TUE	WED	THU	FRI	SAT	П	SUN	MON	TUE	WED	THU	FRI	SAT
UARY							NEW CRES							1	2
	2	REVIEW 3	4	CPC 5 PUBLIC HEATING	6	7	8		3	namana	5	6	7	8	9
	9	10	11	12	13	14	15		10		12	orc 13	14	15	16
Ž	16		18 HIVER MARKEN	CPC 19 PUBLIC HEETING	20	21	22	ıF	17		19	20	21	22	23
Γ	23	A SECOND	25		27	28	29		34	25 SEVEW SESSION	26	OX 27 PUBLIC METING	28	29	30
RUARY			OHMESS SOM YOU	CPC 2 PLIBLIC HEETING	3	4	5			1	2		4	5	6
	6	7	8	9	10	11	12 UNCOLNO ERCHENO	TSC	7	8 SESSION	9	CPC 10 PUBLIC MEETING	11	12	13
	13	SESSION	15	CPC 16 PLBUC HEETING	17	18	19	100	14	15	16	17	18	19	20
FEBR	20	21 rangov	22	23	24	25	26	15	21	22 REVIEW SENSION	23	CVC 24 PUBLIC MEETING	25	26	27
	27	REVIEW SESSION							28		30	31			
П			1	PUBLE 2	3	4	5						1	2	3
듸	6	7	8	9	10	11	12	MBER	4	LABOR DAY	SENEW.	oc. 7	8	9	10
MARC	13	14 505504	15	CPC 16 PUBUC MEETING	17 STARROSS DAY	18	19	E.	11	12	13	14	15	16	17
Ş	20		22	23	24	25	26	SEPTE	18	SESSION		or 21	22	23	24
Ш	27	28 REVIEW NEWSION	29	CIC 30 PURIS MERTING	31			S	25	26 RDSH HISHIBAN	27	28	29	30	
П						'	2								'
L	RAMADAN	4	5	6	7	98	9	JER 3	2			REPER	6	7	8
APRII	PALW SUNDAY		12	crc 13 PURDS WEETING	14	0000 NIDW		TOBI	9	COUMBLE	11 REMEW SESSION	ov. 12 Politic METING	13	14	15
۲	17 EASTER	18	19	20	21	22	23	OCT	16	17	18		20	21	22
Ц	24	25 spera sission	26	CPC 27 PUBLIC WEETING	28	29	30	Ĺ	23	31/201		cec 26 Marika Marika	27	28	29
П	1	2	ALPER.	4	5	6	7	~			1	2	3	4	5
L	8	SESSION	10	CPC 11 PURDE BEETING	12	13		MBER	6	SESSION	HICHOV	CPC 9 PUBLIC MEETING	10	HTTESANS	12
٨	15		"	10	19	20	21	VEV	13		15	16	17	18	19
	22	EDVEDNI NESSION	24	crc 25 PUBLIC MEETING	26	27	28	NOVE	20		22		24 smorni	25	26
Ц	29	30 WW/99 M	31						27	28 REVIEW SESSION	29	OF 30 PUBLIC MHETING			
	_			1	9	3	4	2	L.,	_			1	2	3
Щ	5	EDVEN,	7	CPC B		10	11	IBE	4				- 8		10
S	12	13	14	15	16	17	18	DECEMBE	11	12 555% 19	13	MINTENG	15	16	17
Ē	19 Lection	LNITION ORBIND	21	22	23	24	25	PEC	18		20	21	22	23	31
\square	26	27 SESSION	.25	crc 29 PUBLIC MECTING	30				ORSTWG	DEFENSE DESCRIPTION	27	28	29	30	51

Review Sessions are held at 120 Broadway, lower level, starting at 1:00 PM Public Meetings are held at 120 Broadway, lower level, starting at 10:00 AM