CITY PLANNING COMMISSION DISPOSITION SHEET

Remote Public Meeting: Sara Avila, Calendar Officer 120 Broadway, 30th Floor Wednesday, March 30, 2022 New York, New York 10271 10:00 AM NYC City Planning Commission (212) 720-3366 Via the NYC Engage Portal CD CAL NO. **ULURP NO.** NO. **PROJECT NAME** C.P.C. ACTION C 200228 ZMX 12 Scheduled to be Heard on 4/13/2022 1 4541 Furman Avenue Rezoning N 200229 ZRX 2 12 " 2 3 C 200335 ZMK 98 Third Avenue 4 N 200336 ZRK 2 " 5 C 220174 ZSM 8 3 East 89th Street 6 N 220281 RAR 3 PS 005 Richmond - Huguenot Expansion **Authorization Approved** 7 N 220282 RCR 3 **Certification Approved** 8 N 220020 RCR 3 350 Edgegrove Avenue 9 N 210158 RCR 3 48 Poillon Avenue N 220085 RCR 10 3 63 Holcomb Avenue & 64 Canton Avenue 11 N 220168 PXX 4 HRA Office Space - 810 River Avenue **Hearing Closed** 4 12 C 210293 PSX **EMS Station 17 New Facility** C 210294 ZSX 4 13 14 C 210391 ZMX 12 1930 Adee Avenue Rezoning " " N 210392 ZRX 12 15 4 16 C 220212 PQK **Roundtable Senior Center** 5 17 C 220159 HAK **Sutter Place NCP COMMISSION ATTENDANCE:** COMMISSION VOTING RECORD: (P) Present (A) In Favor - Y Oppose - N Abstain - AB Recuse - R Absent **Calendar Numbers:** 8 9 10 Daniel R. Garodnick, Esq., Chair Р Υ Υ Υ Υ Υ Kenneth J. Knuckles, Esq., Vice Chair Ρ Υ Υ Υ Υ **David Burney** Р Υ Υ Υ Υ Υ Alfred C. Cerullo, III Р Joseph I. Douek P Υ Υ Υ Υ Richard W. Eaddy Р Υ Υ Υ Υ Υ Leah Goodridge Р Υ Υ Υ Υ Anna Hayes Levin Р Υ Υ Υ Υ Υ **Orlando Marin** Ρ Υ Υ Υ Υ Larisa Ortiz Р Υ Υ Υ Υ Υ Raj Rampershad, Commissioners Р

MEETING ADJOURNED AT: 12:03 PM

CITY PLANNING COMMISSION DISPOSITION SHEET

Wednes 10:00 A Via the	Public Meeting: Sday, March 30, 202 M NYC City Plannin NYC Engage Portal	g Commi	ssion								12 Ne	0 Broa	dway, k, New	endar O 30 th Flo 7 York	oor
CAL NO.	ULURP NO.	CD NO.			PROJ	ECT NA	ME					C.P.C.	ACTIO	N	
18	C 220232 ZMQ	14			Resilie	nt Edge	mere					Hearin	g Close	d	
19	N 220233 ZRQ	14				"						"	"		
20	C 220235 PPQ	14			"	"						"	"		
21	C 220236 HAQ	14				"						"	"		
22	C 220237 HUQ	14			"	"						ıı	"		
COMMISS	SION ATTENDANCE:	Presen Abser				Oppos		n - AB	Recus	e - R					
		Calendar	Numbers:												
	Garodnick, Esq., Chair			Р											
Kenneth J	. Knuckles, Esq., Vice C	hairman		Р											
David Bur	ney			Р											
Alfred C. Cerullo, III			Р												
			Р												
			Р												
Leah Goodridge P Anna Hayes Levin P			Р												
			Р												
			P												
Raj Rampershad, Commissioners			Р												
,		•		Р											

MEETING ADJOURNED AT: 12:03 PM

CITY PLANNING CALENDAR

of

The City of New York

CITY PLANNING COMMISSION

WEDNESDAY, MARCH 30, 2022

MEETING AT 10:00 A.M.

VIA NYC ENGAGE PORTAL



Eric Adams, Mayor
City of New York
[No. 6]
Prepared by Sara Avila, Calendar Officer

To view the Planning Commission Calendar and/or the Zoning Resolution on the Internet, visit the Department of City Planning (DCP) home page at:

nyc.gov/planning

A CITY PLANNING COMMISSION

GENERAL INFORMATION

HOW TO PARTICIPATE:

In support of the City's efforts to contain the spread of COVID-19, the City Planning Commission will hold this public meeting remotely. To join the meeting and comment, please visit NYC Engage at https://www1.nyc.gov/site/nycengage/events/city-planning-commission-public-meeting/349533/1 or dial 877-853-5247 (US Toll-free), 888-788-0099 (US Toll-free), (253) 215-8782 (Toll number) or (213) 338-8477 (Toll number). If calling into the meeting, please use the following Meeting ID 618 237 7396, and when prompted for a participation code, please enter "#" followed by the password "1" when prompted. Instructions on how to participate, as well as materials relating to the meeting, will be posted on NYC Engage in advance of the meeting. To help the meeting host effectively manage the meeting, those who do not intend to actively participate are invited to watch the meeting through the livestream/LINK provided on NYC Engage or the recording that will be posted after the meeting on DCP's website.

Please inform DCP if you need a reasonable accommodation, such as a sign language interpreter, in order to participate in the meeting. Requests for a reasonable accommodation or foreign language assistance should be emailed to AccessibilityInfo@planning.nyc.gov or made by calling 212-720-3508. Requests must be submitted at least five business days before the meeting.

Signing up to speak: Anyone wishing to speak on the items listed under "Public Hearings" in this Calendar should follow the instructions on NYC Engage Portal. Public officials will be given speaking priority. The first five speakers in favor will be heard and given the opportunity to conclude their testimony before the next five speakers in opposition are heard. The hearing will proceed in this manner until all speakers present have had an opportunity to be heard.

Length of Testimony: To give others an opportunity to speak, all speakers are asked to limit their remarks to three minutes.

Written Comments: Anyone wishing to present facts or to inform the Commission of their view on an item in this calendar but who cannot or does not wish to speak at the public hearing, may submit comments electronically using the CPC Comments Form on the public meeting page of the Department of City Planning website:

http://www1.nyc.gov/site/planning/about/commission-meetings.page

Written comments may also be submitted by filling out the form below and mailing to:

CITY PLANNING COMMISSION Calendar Information Office – 31st Floor 120 Broadway, New York, N.Y. 10271

Subject		
	Calendar No	
Borough	ULURP No.:	CD No.:
Position: Opposed	_	
In Favor	_	
Comments:		
Name:		
Organization (if any)		

В

CITY PLANNING COMMISSION

GENERAL RULES OF PROCEDURE AS PERTAINING TO PUBLIC MEETINGS

- 1. A quorum shall consist of seven members.
- 2. Final action by the Commission shall be by the affirmative vote of not less than seven members.
- 3. Except by unanimous consent, matters upon which public hearings are required by law shall lie over until the next meeting following the public hearing.
- 4. Matters not on the calendar may be considered by unanimous consent.

NOTE - Matters scheduled for public hearing by the City Planning Commission usually appear in three calendars: in Section I, (Scheduling Dates for Future Public Hearings), in Section II, (Reports), and in Section III, (Public Hearings).

NOTICE--CALENDARS: City Planning Commission calendars and disposition sheets are now available on the Department of City Planning's web site (<u>www.nyc.gov/planning</u>).

If you wish to be notified of the web site availability of calendars and disposition sheets, please send your name, organization and E-mail address to the address listed below.

City Planning Commission Calendar Information Office 120 Broadway – 31st Floor New York, New York 10271

For Additional Calendar Information: call (212) 720-3366.

CITY PLANNING COMMISSION

120 Broadway, 31st Floor, New York, N.Y. 10271

DANIEL R. GARODNICK, Esq., Chair KENNETH J. KNUCKLES, Esq., Vice Chairman **DAVID BURNEY** ALFRED C. CERULLO, III JOSEPH I. DOUEK RICHARD W. EADDY LEAH GOODRIDGE Anna Hayes Levin ORLANDO MARÍN LARISA ORTIZ RAJ RAMPERSHAD, Commissioners

SARA AVILA, Calendar Officer

The regular public meetings of the Commission shall be held twice monthly on Wednesday at 10:00 a.m., and will be accessible remotely via Zoom Webinar unless otherwise ordered.

TABLE OF CONTENTS

WEDNESDAY, MARCH 30, 2022

Roll Call; Approval of Minutes	1
I. Matters to Be Scheduled for Public Hearing on April 13, 2022	
II. Reports	
III. Public Hearings	
IV. Schedule of Meetings: January 1, 2022 – December 31, 2022	40

Community Board Public Hearing Notices are available in the Calendar Information Office, 31st Floor, 120 Broadway, New York, N.Y. 10271

The Next Regular Public Meeting of the City Planning Commission is scheduled for April 13, 2022 and will be held remotely via Zoom Webinar. In the event that the suspension of in-person meeting requirement of the Open Meetings Law lapses, this meeting will be held in person at 120 Broadway, with the remote participation available to the public. Please check our website or NYC.gov/Engage for updates.

MARCH 30, 2022

APPROVAL OF THE MINUTES OF the Public Meeting of March 16, 2022

I. PUBLIC HEARINGS OF THE FOLLOWING MATTERS TO BE SCHEDULED FOR WEDNESDAY, APRIL 13, 2022 STARTING AT 10:00 A. M. VIA ZOOM WEBINAR

BOROUGH OF THE BRONX

Nos. 1 & 2

4541 FURMAN AVENUE REZONING

No. 1

CD 12 C 200228 ZMX

IN THE MATTER OF an application submitted by Markland 4551 LLC pursuant to Sections 197-c and 201 of the New York City Charter for an amendment of the Zoning Map, Section No. 2a:

- 1. changing from an M1-1 District to an R7D District property bounded by White Plains Road, East 240th Street, Furman Avenue, and a line 300 feet northeasterly of East 239th Street; and
- 2. establishing within the proposed R7D District a C2-4 District bounded by White Plains Road, East 240th Street, a line midway between White Plains Road and Furman Avenue, and a line 300 feet northeasterly of East 239th Street

as shown on a diagram (for illustrative purposes only) dated January 3, 2022, and subject to the conditions of CEQR Declaration E-656.

Resolution for adoption scheduling April 13, 2022 for a public hearing.

No. 2

CD 12 N 200229 ZRX

IN THE MATTER OF an application submitted by Markland 4551 LLC pursuant to Section 201 of the New York City Charter, for an amendment of the Zoning Resolution of the City of New York, modifying APPENDIX F for the purpose of establishing a Mandatory Inclusionary Housing area and APPENDIX I for the purpose of modifying the existing Transit Zone.

Matter <u>underlined</u> is new, to be added;

Matter struck out is to be deleted;

Matter within # # is defined in Section 12-10;

* * indicates where unchanged text appears in the Zoning Resolution.

APPENDIX F

Inclusionary Housing Designated Areas and Mandatory Inclusionary Housing Areas

THE BRONX

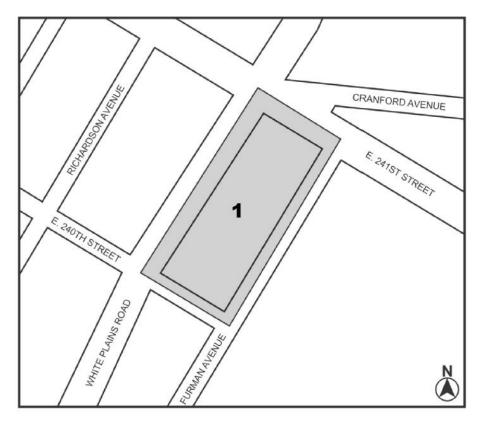
* * *

The Bronx Community District 12

* * *

Map 1 – [date of adoption]

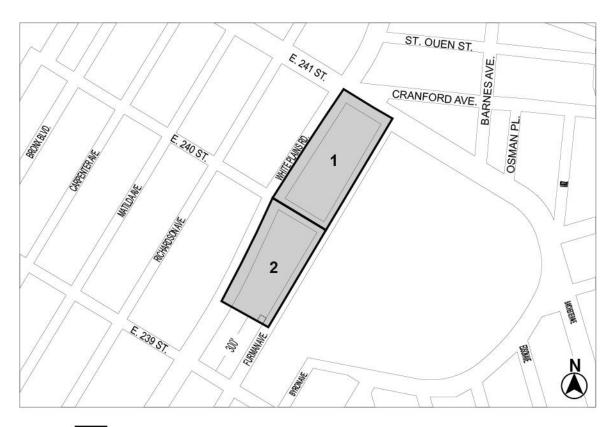
[EXISTING MAP]



Mandatory Inclusionary Housing Program Area see Section 23-154(d)(3)

Area 1 — 2/13/19 MIH Program Option 1 and Option 2

[PROPOSED MAP]



Mandatory Inclusionary Housing Area see Section 23-154(d)(3)

Area 1 — 2/13/19 MIH Program Option 1 and Option 2

Area 2 — [date of adoption] MIH Program Option 1 and Option 2

Portion of Community District 12, The Bronx

* * *

APPENDIX I

TRANSIT ZONE

[EXISTING MAP]



[PROPOSED MAP]



Resolution for adoption scheduling April 13, 2022 for a public hearing.

BOROUGH OF BROOKLYN

Nos. 3 & 4

98 THIRD AVENUE

No. 3

CD 2 C 200335 ZMK

IN THE MATTER OF an application submitted by 98 Third Avenue Realty LLC pursuant to Sections 197-c and 201 of the New York City Charter for an amendment of the Zoning Map, Section No. 16c:

- 1. changing from an M1-2 District to an R6B District property bounded by a line midway between Bergen Street and Wyckoff Street, a line 100 feet northwesterly of 3rd Avenue, Wyckoff Street, and a line 120 feet northwesterly of 3rd Avenue;
- 2. changing from an M1-2 District to an R7D District property bounded by Bergen Street, 3rd Avenue, Wyckoff Street, and a line 100 feet northwesterly of 3rd Avenue; and
- 3. establishing within the proposed R7D District a C2-4 District bounded by Bergen Street, 3rd Avenue, Wyckoff Street, and a line 100 feet northwesterly of 3rd Avenue;

as shown on a diagram (for illustrative purposes only) dated December 13, 2021, and subject to the conditions of CEQR Declaration E-647.

Resolution for adoption scheduling April 13, 2022 for a public hearing.

No. 4

CD 2 N 200336 ZRK

IN THE MATTER OF an application submitted by 98 Third Avenue Realty LLC pursuant to Section 201 of the New York City Charter, for an amendment of the Zoning Resolution of the City of New York, modifying APPENDIX F for the purpose of establishing a Mandatory Inclusionary Housing area.

Matter underlined is new, to be added;

Matter struck out is to be deleted;

Matter within # # is defined in Section 12-10;

* * indicates where unchanged text appears in the Zoning Resolution.

* * *

APPENDIX F

Inclusionary Housing Designated Areas and Mandatory Inclusionary Housing Areas

* * *

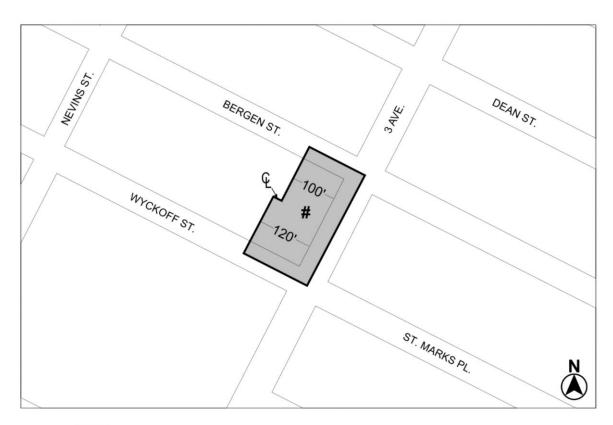
BROOKLYN

* * *

Brooklyn Community District 2

* * *

Map 10 – [date of adoption]



Mandatory Inclusionary Housing Area (see Section 23-154(d)(3))

Area # — [date of adoption] — MIH Program Option 1 and Option 2

Portion of Community District 2, Brooklyn

* * *

Resolution for adoption scheduling April 13, 2022 for a public hearing.

BOROUGH OF MANHATTAN

No. 5

3 EAST 89TH STREET

CD 8 C 220174 ZSM

IN THE MATTER OF an application submitted by 3 East 89th Holding LLC pursuant to Sections 197-c and 201 of the New York City Charter for the grant of a special permit pursuant to Section 74-711 of the Zoning Resolution:

- 1. to modify the use provisions of Section 22-10 (USES PERMITTED AS-OF-RIGHT) to allow Use Group 6 Uses (art gallery) on floors one through five; and
- 2. to modify the rear yard requirements of Section 23-47 (Minimum Required Rear Yards), the height and setback requirements of Sections 23-662 (Maximum height of buildings and setback regulations), and 23-692 (Height limitations for narrow buildings or enlargements), and the minimum distance between building requirements of Section 23-711 (Standard minimum distance between buildings),

in connection with a proposed enlargement and change of use of an existing 5-story residential building at 3 East 89th Street (Block 1501, Lot 5), on a zoning lot (Block 1501, Lots 4, 5 and 7), in R8B and R10 Districts, partially within the Special Park Improvement District, within the Expanded Carnegie Hill Historic District.

Plans for this proposal are on file with the City Planning Commission and may be seen at 120 Broadway, 31st Floor, New York, NY 10271-0001.

Resolution for adoption scheduling April 13, 2022 for a public hearing.

II. REPORTS

BOROUGH OF STATEN ISLAND

Nos. 6 & 7

PS 005 RICHMOND - HUGUENOT EXPANSION

No. 6

CD 3 N 220281 RAR

IN THE MATTER OF an application submitted by the New York City School Construction Authority for the grant of an authorization pursuant to Section 107-64 of the Zoning Resolution for the removal of trees to facilitate the development of a new three-story school facility at Public School 5 within the Special South Richmond Development District.

Plans for this proposal are on file with the City Planning Commission and may be seen at the Staten Island Office of the Department of City Planning, 130 Stuyvesant Place, 6th Floor, Staten Island, New York, 10301.

For consideration.

No. 7

CD 3 N 220282 RCR

IN THE MATTER OF an application submitted by the New York City School Construction Authority for the grant of a certification pursuant to Section 107-323 of the Zoning Resolution for the substitution of plant material to satisfy planting requirements at Public School 5 within the Special South Richmond Development District.

Plans for this proposal are on file with the City Planning Commission and may be seen at the Staten Island Office of the Department of City Planning, 130 Stuyvesant Place, 6th Floor, Staten Island, New York, 10301.

For consideration.

No. 8

350 EDGEGROVE AVENUE

CD 3 N 220020 RCR

IN THE MATTER OF an application submitted by Nessa 21 LLC for the grant of a certification pursuant to Section 107-08 of the Zoning Resolution to facilitate a future subdivision of an existing zoning lot into two new zoning lots located at 350 Edgegrove Avenue (Block 6277, Existing Lot 61, Tentative Lots 61 and 62) within the Special South Richmond Development District.

Plans for this proposal are on file with the City Planning Commission and may be seen at the Staten Island Office of the Department of City Planning, 130 Stuyvesant Place, 6th floor, Staten Island, New York, 10301.

For consideration.

No. 9

48 POILLON AVENUE

CD 3 N 210158 RCR

IN THE MATTER OF an application submitted by Robert Woloshen for the grant of a certification pursuant to Section 107-08 of the Zoning Resolution to facilitate the future subdivision of an existing zoning lot (Block 6469, Lot 78) into two tentative zoning lots (Block 6469, Tentative Lot 76 and Tentative Lots 77 and 78) at 48 Poillon Avenue within the Special South Richmond Development District.

Plans for this proposal are on file with the City Planning Commission and may be seen at the Staten Island Office of the Department of City Planning, 130 Stuyvesant Place, 6th Floor, Staten Island, New York, 10301.

For consideration.

No. 10

63 HOLCOMB AVENUE & 64 CANTON AVENUE

CD 3 N 220085 RCR

IN THE MATTER OF an application submitted by Carmine Cautela for the grant of a certification pursuant to Section 107-08 of the Zoning Resolution to facilitate a reapportionment of two existing zoning lots located at 63 Holcomb Avenue and 64 Canton Avenue (Block 6014, Existing Lots 14 and 76) within the Special South Richmond Development District.

Plans for this proposal are on file with the City Planning Commission and may be seen at the Staten Island Office of the Department of City Planning, 130 Stuyvesant Place, 6th floor, Staten Island, New York, 10301.

For consideration.

III. PUBLIC HEARINGS

BOROUGH OF THE BRONX

No. 11

HRA OFFICE SPACE - 810 RIVER AVENUE

CD 4 N 220168 PXX

PUBLIC HEARING:

IN THE MATTER OF a Notice of Intent to acquire office space submitted by the Department of Citywide Administrative Services and the Human Resources Administration, pursuant to Section 195 of the New York City Charter for use of property located at 810 River Avenue (Block 2483, Lot 7501) (Human Resources Administration office).

(On March 16, 2022, the Commission scheduled March 30, 2022 for a public hearing which has been duly advertised.)

Close the hearing.

Nos. 12 & 13

EMS STATION 17 NEW FACILITY

No. 12

CD 4 C 210293 PSX

PUBLIC HEARING:

IN THE MATTER OF an application submitted by the NYC Fire Department and the Department of Citywide Administrative Services, pursuant to Section 197-c of the New York City Charter, for the site selection of property located at 1257 Morris Avenue (Block 2450, Lot 42) for use as an ambulance station.

(On March 16, 2022, Cal. No. 1, the Commission scheduled March 30, 2022 for a public hearing which has been duly advertised.)

Close the hearing.

No. 13

CD 4 C 210294 ZSX

PUBLIC HEARING:

IN THE MATTER OF an application submitted by the NYC Fire Department (FDNY) and the Department of Citywide Administrative Services pursuant to Sections 197-c and 201 of the New York City Charter for the grant of a special permit pursuant to Section 74-67 of the Zoning Resolution to allow a FDNY Emergency Medical Service (EMS) Station use to be located in a residence district, in connection with a proposed 2-story EMS station building, on property located at 1257 Morris Avenue (Block 2450, Lot 42), in an R7-1 District.

Plans for this proposal are on file with the City Planning Commission and may be seen at 120 Broadway, 31st Floor, New York, NY 10271-0001 or on-line at https://zap.planning.nyc.gov/projects/P2018X0310.

(On March 16, 2022, Cal. No. 2, the Commission scheduled March 30, 2022 for a public hearing which has been duly advertised.)

Close the hearing.

Nos. 14 & 15

1930 ADEE AVENUE REZONING

No. 14

CD 12 C 210391 ZMX

PUBLIC HEARING:

IN THE MATTER OF an application submitted by Centerland Realty LLC pursuant to Sections 197-c and 201 of the New York City Charter for an amendment of the Zoning Map, Section Nos. 2b and 4a, by changing from an R4 District to an R6B District property bounded by Adee Avenue, Edson Avenue, a line 75 feet southeasterly of Adee Avenue, and Grace Avenue, as shown on a diagram (for illustrative purposes only) dated December 13, 2021.

(On March 16, 2022, Cal. No. 3, the Commission scheduled March 30, 2022 for a public hearing which has been duly advertised.)

Close the hearing.

No. 15

CD 12 N 210392 ZRX

PUBLIC HEARING:

IN THE MATTER OF an application submitted by Centerland Realty LLC pursuant to Section 201 of the New York City Charter, for an amendment of the Zoning Resolution of the City of New York, modifying APPENDIX F for the purpose of establishing an Mandatory Inclusionary Housing area.

Matter <u>underlined</u> is new, to be added;

Matter struck out is to be deleted;

Matter within # # is defined in Section 12-10;

* * indicates where unchanged text appears in the Zoning Resolution.

APPENDIX F

Inclusionary Housing Designated Areas and Mandatory Inclusionary Housing Areas

* * *

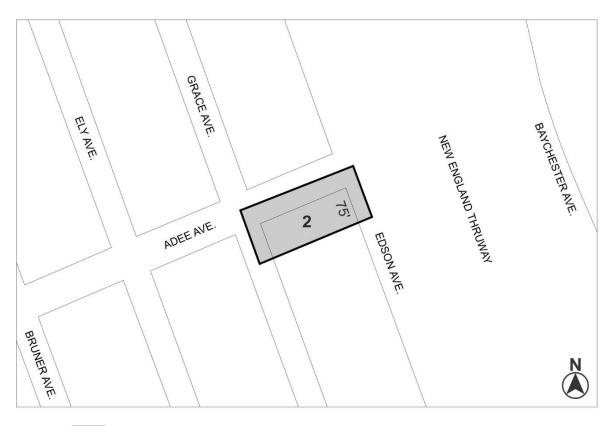
THE BRONX

* * *

The Bronx Community District 12

* * *

Map 2 – [date of adoption]



Mandatory Inclusionary Housing Area see Section 23-154(d)(3)

Area 2 — [date of adoption] — MIH Program Option 1 and Option 2

Portion of Community District 12, The Bronx

* * *

(On March 16, 2022, Cal. No. 4, the Commission scheduled March 30, 2022 for a public hearing which has been duly advertised.)

Close the hearing.

BOROUGH OF BROOKLYN

No. 16

ROUNDTABLE SENIOR CENTER

CD 4 C 220212 PQK

PUBLIC HEARING:

IN THE MATTER OF an application submitted by the Department for the Aging and the Department of Citywide Administrative Services, pursuant to Section 197-c of the New York City Charter, for the acquisition of property located at 1175 Gates Avenue (Block 3331, Lot 25) for continued use as a senior center.

(On March 16, 2022, Cal. No. 6, the Commission scheduled March 30, 2022 for a public hearing which has been duly advertised.)

Close the hearing.

No. 17

SUTTER PLACE NCP

CD 5 C 220159 HAK

PUBLIC HEARING:

IN THE MATTER OF an application submitted by the Department of Housing Preservation and Development (HPD)

- 1. pursuant to Article 16 of the General Municipal Law of New York State for:
 - a. the designation of property located at 492-496 Glenmore Avenue (Block 3725, Lots 12 and 13), 2358-2362 Pitkin Avenue (Block 4015, Lots 22, 23, and 24), 943 Dumont Avenue (Block 4063, Lot 52), and 743 Blake Avenue (Block 3775, Lot 150) as an Urban Development Action Area; and
 - b. an Urban Development Action Area Project for such area; and

2. pursuant to Section 197-c of the New York City Charter for the disposition of such property to a developer to be selected by HPD;

to facilitate the development of four buildings containing an approximate total of 46 affordable housing units and a commercial space.

(On March 16, 2022, Cal. No. 5, the Commission scheduled March 30, 2022 for a public hearing which has been duly advertised.)

Close the hearing.

BOROUGH OF QUEENS

Nos. 18 - 22

RESILIENT EDGEMERE

No. 18

CD 14 C 220232 ZMQ

PUBLIC HEARING:

IN THE MATTER OF an application submitted by the Department of Housing Preservation and Development pursuant to Sections 197-c and 201 of the New York City Charter for an amendment of the Zoning Map, Section Nos. 30c and 31a:

- 1. eliminating from within an existing R4 District a C1-2 District bounded by:
 - a. a line 100 feet northerly of Beach Channel Drive, Beach 43rd Street, a line 100 feet southerly of Beach Channel Drive, and Beach 44th Street; and
 - b. a line 150 feet northerly of Beach Channel Drive, Beach 37th Street, Beach Channel Drive, and Beach 38th Street;
- 2. eliminating from within an existing R4 District, a C2-2 District bounded by Beach Channel Drive, Beach 39th Street, a line 150 feet southerly of Beach Channel Drive, and Beach 40th Street;

- 3. eliminating from within an existing R5 District a C1-2 bounded by Beach Channel Drive, Beach 49th Street, a line 275 feet northerly of Rockaway Beach Boulevard, and Beach 50th Street:
- 4. changing from an R4 District to an R3A District property bounded by Norton Avenue, the centerline of former Norton Avenue, a line 100 feet easterly of Beach 43rd Street, a line 335 feet northerly of Beach Channel Drive, a line 125 feet westerly of Beach 43rd Street, Edgemere Drive, Beach 44th Street, a line 180 feet southerly of Norton Avenue, and Beach 45th Street, Norton Avenue, , the northeasterly prolongation of a line 40 feet southeasterly of the northwestern streetline of Norton Avenue, and Beach 45th Street;
- 5. changing from an R4-1 District to an R3A District property bounded by the U.S. Pierhead and Bulkhead Line, the U.S Pierhead Line and its southerly prolongation, the centerline of former Norton Avenue, Norton Avenue, Beach 45th Street, a line 40 feet southeasterly of the northwesterly street line of Norton Avenue and its northeasterly prolongation, and the northerly centerline prolongation of Beach 47th Street;
- 6. changing from an R4 District to an R4-1 District property bounded by a line 40 feet southeasterly of the northwesterly street line of Norton Avenue, Norton Avenue, Beach 45th Street, a line 180 feet southerly of Norton Avenue, Beach 44th Street, Edgemere Drive, a line 125 feet westerly of Beach 43rd Street, a line 335 feet northerly of Beach Channel Drive, a line 100 feet easterly of Beach 43rd Street, a line 120 feet northerly of Beach Channel Drive, and Beach 49th Street;
- 7. changing from an R4 District to an R6A District property bounded by Rockaway Beach Boulevard, Beach 38th Street, a line 85 feet northerly of Shorefront Parkway, and the centerline of former Beach 43rd Street;
- 8. changing from an R5 District to an R6A District property bounded by Beach Channel Drive, Beach 49th Street, a line 275 Feet northerly of Rockaway Beach Boulevard and Beach 50th Street;
- 9. changing from a C8-1 District to an R6A District property bounded by a line 275 Feet northerly of Rockaway Beach Boulevard, Beach 49th Street, Rockaway Beach Boulevard, and Beach 50th Street;
- 10. changing from a C3 District to an C3A District property bounded by the southerly, southeasterly and easterly boundary line of a Park, the U.S. Pierhead and Bulkhead Line, the northerly centerline prolongation of Beach 47th Street, a line 40 feet southeasterly of the northwesterly street line of Norton Avenue, and the southeasterly prolongation of the centerline of former Almeda Avenue;

- 11. establishing within an existing R4 District a C2-4 District bounded by a line 100 feet northerly of Beach Channel Drive, Beach 43rd Street, a line 100 feet southerly of Beach Channel Drive, and Beach 44th Street;
- 12. establishing within a proposed R6A District a C2-4 District bounded by:
 - a. Beach Channel Drive, Beach 49th Street Rockaway Beach Boulevard, Beach 50th Street; and
 - b. Rockaway Beach Boulevard, Beach 38th Street, a line 85 northerly of Shore Front Parkway, and the centerline of former Beach 43rd Street;
- 13. establishing a Special Coastal Risk District (CR) bounded by the U.S. Pierhead and Bulkhead Line, the U.S Pierhead Line and its southerly prolongation, the centerline of former Norton Avenue, a line 100 feet easterly of Beach 43rd Street, a line 120 feet northerly of Beach Channel Drive, Beach 49th Street, the southeasterly prolongation of the centerline of former Alameda Avenue, and the southerly, southeasterly and easterly boundary line of a Park;

as shown on a diagram (for illustrative purposes only) dated December 13, 2021.

(On March 16, 2022, Cal. No. 7, the Commission scheduled March 30, 2022 for a public hearing which has been duly advertised.)

Close the hearing.

No. 19

CD 14 N 220233 ZRQ

PUBLIC HEARING:

IN THE MATTER OF an application submitted by the Department of Housing Preservation and Development, pursuant to Section 201 of the New York City Charter, for an amendment of the Zoning Resolution of the City of New York, modifying Article XIII, Chapter 7 (Special Coastal Risk District) to establish the Edgemere Special Coastal Risk District, and modifying APPENDIX F to establish Mandatory Inclusionary Housing areas.

Matter underlined is new, to be added;

Matter struck out is to be deleted;

Matter within # # is defined in Section 12-10;

* * indicates where unchanged text appears in the Zoning Resolution.

* * *

ARTICLE XIII SPECIAL PURPOSE DISTRICTS

* * *

Chapter 7
Special Coastal Risk District (CR)

* * *

137-10 GENERAL PROVISIONS

* * *

137-11 District Plan and Maps

The District Maps are located in the Appendix to this Chapter and are hereby incorporated and made part of this Resolution. They are incorporated for the purpose of specifying locations where special regulations and requirements set forth in this Chapter apply.

- Map 1 #Special Coastal Risk District# 1 (CR-1), in Broad Channel, Community District 14, Borough of Queens
- Map 2 #Special Coastal Risk District# 2 (CR-2), in Hamilton Beach, Community District 10, Borough of Queens

- Map 3 #Special Coastal Risk District# 3 (CR-3), encompassing New York State Enhanced Buyout Areas in Graham Beach and Ocean Breeze, Community District 2, Borough of Staten Island
- Map 4 #Special Coastal Risk District# 3 (CR-3), encompassing New York State Enhanced Buyout Areas in Oakwood Beach, Community District 3, Borough of Staten Island
- Map 5 #Special Coastal Risk District# 4 (CR-4), in Gerritsen Beach, Community District 15, Borough of Brooklyn-
- Map 6 #Special Coastal Risk District# 5 (CR-5), in Edgemere, Community District 14, Borough of Queens.

137-12 Applicability of Special Regulations

The special #use# and #bulk# regulations of this Chapter shall apply in the #Special Coastal Risk District# as set forth in the following table:

SPECIAL REGULATIONS

#Special Coastal Risk District#	#Residential Use# (137- 21)	#Community Facility Use# (137-22)	Modified #Bulk# Requirements (137-31)	Modifications to Article V (137-40)	Special Requirements (137-50)
CR-1 (Broad Channel, Queens)	x	x			
CR-2 (Hamilton Beach, Queens)	X	X	X		
CR-3 (buyout areas, Staten Island)	X	X		X	x

CR-4				
(Gerritsen				
Beach,	X	X	X	
Brooklyn)				
<u>CR-5</u>				
(Edgemere,	<u>x</u>	<u>x</u>		
Queens)				

137-20 SPECIAL USE REGULATIONS

The special #use# regulations of this Section 137-20, inclusive, shall apply in the #Special Coastal Risk Districts# as set forth in the table in Section 137-12 (Applicability of Special Regulations).

137-21 Residential Use

<u>In #Special Coastal Risk Districts#, #residential uses# shall be permitted as follows:</u>

- (a) In #Special Coastal Risk Districts# 1 and 3, #residential uses# shall be limited to #single-family detached residences#.
- (b) In #Special Coastal Risk District# 2, #residential uses# shall be limited to #single-# or #two-family detached residences#.
- (c) In #Special Coastal Risk District# 4, #residential uses# shall be permitted as follows:
- (a) (1) for #zoning lots# with a #lot area# of less than 3,000 square feet, #residential uses# shall be limited to #detached# or #semi-detached single-family residences#; and
- (b) (2) for #zoning lots# with a #lot area# of 3,000 square feet or more, #residential uses# shall be limited to #detached# or #semi-detached# #single-# or #two-family residences#.
- (d) In #Special Coastal Risk District# 5, #residential uses# shall be permitted as follows:
 - (1) in R3A and C3A Districts, #residential uses# shall be limited to #single-family detached residences#; and

(2) in R4-1 Districts:

- (i) for #zoning lots# with a #lot width# of less than 25 feet, #residential uses# shall be limited to #single-family detached residences#; and
- (ii) for #zoning lots# with a #lot width# of 25 feet or more, #residential uses# shall be limited to #single-# or #two-family detached residences#.

The inclusion of #accessory# #residential uses# shall not be precluded by the provisions of this Section.

137-22

Community Facility Use

* * *

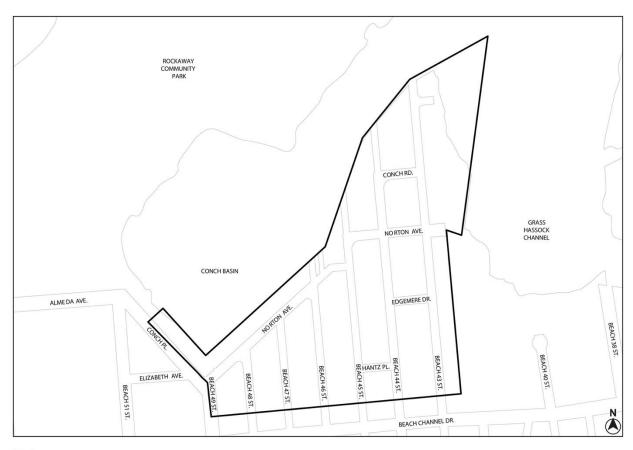
APPENDIX

Special Coastal Risk District Plan

* * *

<u>Map 6 – Special Coastal Risk District 5, in Edgemere, Community District 14, Borough of Queens [date of adoption]</u>

[PROPOSED MAP]



District boundary

* * *

* * *

APPENDIX F

QUEENS

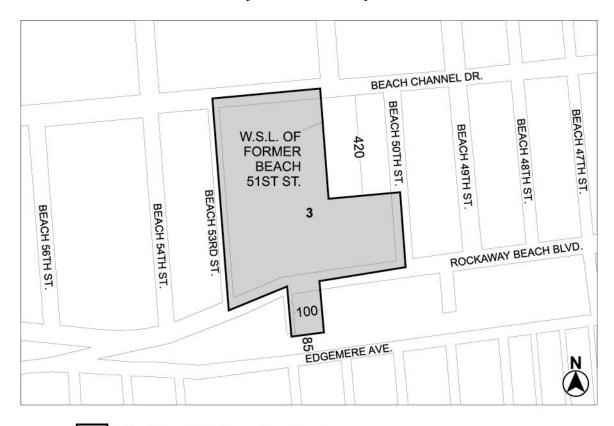
* * *

Queens Community District 14

* * *

Map $3 - \frac{(11/14/19)}{[date of adoption]}$

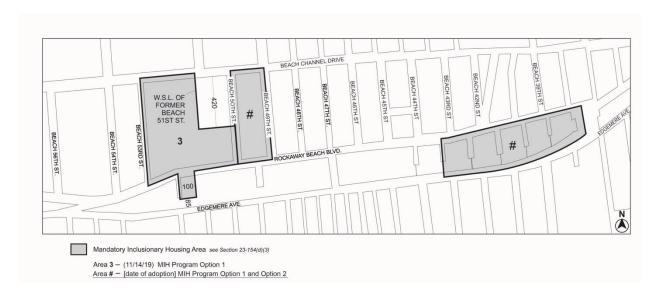
[EXISTING MAP]



Mandatory Inclusionary Housing Area see Section 23-154(d)(3)

Area 3 — (11/14/19) MIH Program Option 1

[PROPOSED MAP]



Portion of Community District 14, Queens

* * *

(On March 16, 2022, Cal. No. 8, the Commission scheduled March 30, 2022 for a public hearing which has been duly advertised.)

Close the hearing.

No. 20

CD 14 C 220235 PPQ

PUBLIC HEARING:

IN THE MATTER OF an application submitted by the Department of Housing Preservation and Development pursuant to Section 197-c of the New York City Charter, for the disposition of city owned properties listed below for uses identified in the Edgemere Urban Renewal Plan.

Address	Block	Lot
35-01 BEACH CHANNEL	15825	7
DRIVE		
312 BEACH 37 STREET	15826	1

Address	Block	Lot
	15953	
BEACH 36 STREET		47
443 BEACH 36 STREET	15953	50

318 BEACH 37 STREET 15826 4 320 BEACH 37 STREET 15826 5 324 BEACH 37 STREET 15826 8 326 BEACH 37 STREET 15826 8 330 BEACH 37 STREET 15826 9 332 BEACH 37 STREET 15826 11 331 BEACH 36 STREET 15826 12 329 BEACH 36 STREET 15826 13 325 BEACH 36 STREET 15826 15 323 BEACH 36 STREET 15826 16 319 BEACH 36 STREET 15826 16 319 BEACH 36 STREET 15826 17 317 BEACH 36 STREET 15826 16 319 BEACH 36 STREET 15826 17 317 BEACH 36 STREET 15826 18 ROCKAWAY BEACH BLVD 15826 31 3-14 BEACH 39 STREET 15828 7 3-18 BEACH 39 STREET 15828 1 3-20 BEACH 39 STREET 15828 15 3-20 BEACH 39 STREET 15828 15 3-30 BEACH 39 STREET 15828 15 3-38 BEACH 38 STREET 15828 21	314 BEACH 37 STREET	15826	3
324 BEACH 37 STREET 15826 8 326 BEACH 37 STREET 15826 9 330 BEACH 37 STREET 15826 9 332 BEACH 37 STREET 15826 11 331 BEACH 36 STREET 15826 12 329 BEACH 36 STREET 15826 13 325 BEACH 36 STREET 15826 15 323 BEACH 36 STREET 15826 16 319 BEACH 36 STREET 15826 17 317 BEACH 36 STREET 15826 17 317 BEACH 36 STREET 15826 18 ROCKAWAY BEACH BLVD 15826 31 3-14 BEACH 39 STREET 15828 7 3-18 BEACH 39 STREET 15828 9 3-20 BEACH 39 STREET 15828 15 3-20 BEACH 39 STREET 15828 15 3-30 BEACH 39 STREET 15828 15 3-30 BEACH 39 STREET 15828 21 3-31 BEACH 38 STREET 15828 21 331 BEACH 38 STREET 15828 37 331 BEACH 38 STREET 15828 51 305 BEACH 38 STREET 15828 51 </td <td>318 BEACH 37 STREET</td> <td>15826</td> <td>4</td>	318 BEACH 37 STREET	15826	4
326 BEACH 37 STREET 15826 9 330 BEACH 37 STREET 15826 9 332 BEACH 37 STREET 15826 11 331 BEACH 36 STREET 15826 12 329 BEACH 36 STREET 15826 13 325 BEACH 36 STREET 15826 15 323 BEACH 36 STREET 15826 16 319 BEACH 36 STREET 15826 17 317 BEACH 36 STREET 15826 18 ROCKAWAY BEACH BLVD 15826 31 3-14 BEACH 39 STREET 15828 7 3-18 BEACH 39 STREET 15828 9 3-20 BEACH 39 STREET 15828 11 3-24 BEACH 39 STREET 15828 15 3-30 BEACH 39 STREET 15828 15 3-30 BEACH 39 STREET 15828 15 3-38 BEACH 39 STREET 15828 21 38-19 BEACH CHANNEL 15828 26 DRIVE 331 BEACH 38 STREET 15828 37 331 BEACH 38 STREET 15828 51 305 BEACH 38 STREET 15828 51 305 BEACH 38 STREET 158	320 BEACH 37 STREET	15826	5
330 BEACH 37 STREET 15826 9 332 BEACH 37 STREET 15826 11 331 BEACH 36 STREET 15826 12 329 BEACH 36 STREET 15826 13 325 BEACH 36 STREET 15826 15 323 BEACH 36 STREET 15826 16 319 BEACH 36 STREET 15826 17 317 BEACH 36 STREET 15826 18 ROCKAWAY BEACH BLVD 15826 31 3-14 BEACH 39 STREET 15828 7 3-18 BEACH 39 STREET 15828 9 3-20 BEACH 39 STREET 15828 11 3-24 BEACH 39 STREET 15828 15 3-26 BEACH 39 STREET 15828 15 3-30 BEACH 39 STREET 15828 17 3-38 BEACH 39 STREET 15828 17 3-38 BEACH 39 STREET 15828 21 331 BEACH 38 STREET 15828 37 331 BEACH 38 STREET 15828 51 305 BEACH 38 STREET 15828 51 305 BEACH 38 STREET 15828 52 303 BEACH 38 STREET 15828 5	324 BEACH 37 STREET	15826	6
332 BEACH 37 STREET 15826 11 331 BEACH 36 STREET 15826 12 329 BEACH 36 STREET 15826 15 323 BEACH 36 STREET 15826 15 323 BEACH 36 STREET 15826 16 319 BEACH 36 STREET 15826 17 317 BEACH 36 STREET 15826 18 ROCKAWAY BEACH BLVD 15826 31 3-14 BEACH 39 STREET 15828 7 3-18 BEACH 39 STREET 15828 9 3-20 BEACH 39 STREET 15828 11 3-24 BEACH 39 STREET 15828 15 3-30 BEACH 39 STREET 15828 15 3-30 BEACH 39 STREET 15828 17 3-36 BEACH 39 STREET 15828 17 3-38 BEACH 39 STREET 15828 21 38-19 BEACH CHANNEL 15828 21 331 BEACH 38 STREET 15828 37 331 BEACH 38 STREET 15828 50 309 BEACH 38 STREET 15828 51 305 BEACH 38 STREET 15828 52 303 BEACH 38 STREET 15828	326 BEACH 37 STREET	15826	8
331 BEACH 36 STREET 15826 12 329 BEACH 36 STREET 15826 13 325 BEACH 36 STREET 15826 15 323 BEACH 36 STREET 15826 16 319 BEACH 36 STREET 15826 17 317 BEACH 36 STREET 15826 18 ROCKAWAY BEACH BLVD 15826 31 3-14 BEACH 39 STREET 15828 7 3-18 BEACH 39 STREET 15828 9 3-20 BEACH 39 STREET 15828 11 3-24 BEACH 39 STREET 15828 15 3-30 BEACH 39 STREET 15828 15 3-30 BEACH 39 STREET 15828 17 3-38 BEACH 39 STREET 15828 21 38-19 BEACH CHANNEL 15828 26 DRIVE 333 BEACH 38 STREET 15828 37 331 BEACH 38 STREET 15828 50 309 BEACH 38 STREET 15828 51 305 BEACH 38 STREET 15828 52 303 BEACH 38 STREET 15828 52 303 BEACH 38 STREET 15828 52 303 BEACH 38 STREET 1	330 BEACH 37 STREET	15826	9
329 BEACH 36 STREET 15826 13 325 BEACH 36 STREET 15826 15 323 BEACH 36 STREET 15826 16 319 BEACH 36 STREET 15826 17 317 BEACH 36 STREET 15826 18 ROCKAWAY BEACH BLVD 15826 31 3-14 BEACH 39 STREET 15828 7 3-18 BEACH 39 STREET 15828 9 3-20 BEACH 39 STREET 15828 11 3-24 BEACH 39 STREET 15828 13 3-26 BEACH 39 STREET 15828 15 3-30 BEACH 39 STREET 15828 17 3-36 BEACH 39 STREET 15828 18 3-38 BEACH 39 STREET 15828 21 38-19 BEACH CHANNEL 15828 26 DRIVE 333 BEACH 38 STREET 15828 37 331 BEACH 38 STREET 15828 50 309 BEACH 38 STREET 15828 50 305 BEACH 38 STREET 15828 51 305 BEACH 38 STREET 15828 52 303 BEACH 38 STREET 15828 52 303 BEACH 38 STREET	332 BEACH 37 STREET	15826	11
325 BEACH 36 STREET 15826 15 323 BEACH 36 STREET 15826 16 319 BEACH 36 STREET 15826 17 317 BEACH 36 STREET 15826 18 ROCKAWAY BEACH BLVD 15826 31 3-14 BEACH 39 STREET 15828 7 3-18 BEACH 39 STREET 15828 9 3-20 BEACH 39 STREET 15828 11 3-24 BEACH 39 STREET 15828 13 3-26 BEACH 39 STREET 15828 15 3-30 BEACH 39 STREET 15828 17 3-36 BEACH 39 STREET 15828 17 3-38 BEACH 39 STREET 15828 21 38-19 BEACH CHANNEL 15828 26 DRIVE 333 BEACH 38 STREET 15828 37 331 BEACH 38 STREET 15828 50 309 BEACH 38 STREET 15828 51 305 BEACH 38 STREET 15828 52 303 BEACH 38 STREET 15828 52 303 BEACH 38 STREET 15828 53 3-32 BEACH 39 STREET 15828 11 327 BEACH 38 STREET <td< td=""><td>331 BEACH 36 STREET</td><td>15826</td><td>12</td></td<>	331 BEACH 36 STREET	15826	12
323 BEACH 36 STREET 15826 16 319 BEACH 36 STREET 15826 17 317 BEACH 36 STREET 15826 18 ROCKAWAY BEACH BLVD 15826 31 3-14 BEACH 39 STREET 15828 7 3-18 BEACH 39 STREET 15828 9 3-20 BEACH 39 STREET 15828 11 3-24 BEACH 39 STREET 15828 13 3-26 BEACH 39 STREET 15828 15 3-30 BEACH 39 STREET 15828 17 3-36 BEACH 39 STREET 15828 18 3-38 BEACH 39 STREET 15828 21 38-19 BEACH CHANNEL 15828 26 DRIVE 15828 26 331 BEACH 38 STREET 15828 37 331 BEACH 38 STREET 15828 50 309 BEACH 38 STREET 15828 51 305 BEACH 38 STREET 15828 51 303 BEACH 38 STREET 15828 52 303 BEACH 38 STREET 15828 53 3-32 BEACH 39 STREET 15828 117 327 BEACH 38 STREET 15828 140	329 BEACH 36 STREET	15826	13
319 BEACH 36 STREET 15826 17 317 BEACH 36 STREET 15826 18 ROCKAWAY BEACH BLVD 15826 31 3-14 BEACH 39 STREET 15828 7 3-18 BEACH 39 STREET 15828 9 3-20 BEACH 39 STREET 15828 11 3-24 BEACH 39 STREET 15828 11 3-26 BEACH 39 STREET 15828 15 3-30 BEACH 39 STREET 15828 15 3-36 BEACH 39 STREET 15828 15 3-38 BEACH 39 STREET 15828 18 3-38 BEACH 39 STREET 15828 21 38-19 BEACH CHANNEL 15828 26 DRIVE 333 BEACH 38 STREET 15828 37 331 BEACH 38 STREET 15828 37 331 BEACH 38 STREET 15828 50 309 BEACH 38 STREET 15828 50 309 BEACH 38 STREET 15828 51 305 BEACH 38 STREET 15828 51 307 BEACH 38 STREET 15828 51 308 BEACH 38 STREET 15828 51 309 BEACH 38 STREET 15828 51 309 BEACH 38 STREET 15828 51 301 BEACH 38 STREET 15828 51 302 BEACH 38 STREET 15828 52 303 BEACH 38 STREET 15828 52 304 BEACH 38 STREET 15828 52 305 BEACH 38 STREET 15828 53 3-32 BEACH 38 STREET 15828 140 ROCKAWAY BEACH BLVD 15829 1	325 BEACH 36 STREET	15826	15
317 BEACH 36 STREET 15826 18 ROCKAWAY BEACH BLVD 15826 31 3-14 BEACH 39 STREET 15828 7 3-18 BEACH 39 STREET 15828 9 3-20 BEACH 39 STREET 15828 11 3-24 BEACH 39 STREET 15828 13 3-26 BEACH 39 STREET 15828 15 3-30 BEACH 39 STREET 15828 17 3-36 BEACH 39 STREET 15828 18 3-38 BEACH 39 STREET 15828 21 38-19 BEACH CHANNEL 15828 26 DRIVE 333 BEACH 38 STREET 15828 37 331 BEACH 38 STREET 15828 40 311 BEACH 38 STREET 15828 50 309 BEACH 38 STREET 15828 51 305 BEACH 38 STREET 15828 52 303 BEACH 38 STREET 15828 53 3-32 BEACH 39 STREET 15828 117 327 BEACH 38 STREET 15828 140 ROCKAWAY BEACH BLVD 15829 1 ROCKAWAY BEACH BLVD 15829 2	323 BEACH 36 STREET	15826	16
ROCKAWAY BEACH BLVD 15826 31 3-14 BEACH 39 STREET 15828 7 3-18 BEACH 39 STREET 15828 9 3-20 BEACH 39 STREET 15828 11 3-24 BEACH 39 STREET 15828 13 3-26 BEACH 39 STREET 15828 15 3-30 BEACH 39 STREET 15828 17 3-36 BEACH 39 STREET 15828 21 38-19 BEACH CHANNEL 15828 26 DRIVE 15828 26 331 BEACH 38 STREET 15828 37 331 BEACH 38 STREET 15828 40 311 BEACH 38 STREET 15828 50 309 BEACH 38 STREET 15828 51 305 BEACH 38 STREET 15828 52 303 BEACH 38 STREET 15828 52 303 BEACH 38 STREET 15828 53 3-32 BEACH 39 STREET 15828 117 327 BEACH 38 STREET 15828 140 ROCKAWAY BEACH BLVD 15829 1 ROCKAWAY BEACH BLVD 15829 2	319 BEACH 36 STREET	15826	17
3-14 BEACH 39 STREET 15828 7 3-18 BEACH 39 STREET 15828 9 3-20 BEACH 39 STREET 15828 11 3-24 BEACH 39 STREET 15828 13 3-26 BEACH 39 STREET 15828 15 3-30 BEACH 39 STREET 15828 17 3-36 BEACH 39 STREET 15828 18 3-38 BEACH 39 STREET 15828 21 38-19 BEACH CHANNEL 15828 26 DRIVE 333 BEACH 38 STREET 15828 37 331 BEACH 38 STREET 15828 40 311 BEACH 38 STREET 15828 50 309 BEACH 38 STREET 15828 51 305 BEACH 38 STREET 15828 51 305 BEACH 38 STREET 15828 51 305 BEACH 38 STREET 15828 51 307 BEACH 38 STREET 15828 51 308 BEACH 38 STREET 15828 51 309 BEACH 38 STREET 15828 51 307 BEACH 38 STREET 15828 52 308 BEACH 38 STREET 15828 117 327 BEACH 38 STREET 15828 117 327 BEACH 38 STREET 15828 140 ROCKAWAY BEACH BLVD 15829 1 ROCKAWAY BEACH BLVD 15829 2	317 BEACH 36 STREET	15826	18
3-18 BEACH 39 STREET 15828 11 3-20 BEACH 39 STREET 15828 13 3-24 BEACH 39 STREET 15828 13 3-26 BEACH 39 STREET 15828 15 3-30 BEACH 39 STREET 15828 17 3-36 BEACH 39 STREET 15828 18 3-38 BEACH 39 STREET 15828 21 38-19 BEACH CHANNEL 15828 26 DRIVE 333 BEACH 38 STREET 15828 37 331 BEACH 38 STREET 15828 40 311 BEACH 38 STREET 15828 50 309 BEACH 38 STREET 15828 51 305 BEACH 38 STREET 15828 51 307 BEACH 38 STREET 15828 51 308 BEACH 38 STREET 15828 51 309 BEACH 38 STREET 15828 51 301 BEACH 38 STREET 15828 51 302 BEACH 38 STREET 15828 52 303 BEACH 38 STREET 15828 117 327 BEACH 38 STREET 15828 117 327 BEACH 38 STREET 15828 140 ROCKAWAY BEACH BLVD 15829 1 ROCKAWAY BEACH BLVD 15829 2	ROCKAWAY BEACH BLVD	15826	31
3-20 BEACH 39 STREET 15828 13 3-24 BEACH 39 STREET 15828 15 3-26 BEACH 39 STREET 15828 15 3-30 BEACH 39 STREET 15828 17 3-36 BEACH 39 STREET 15828 18 3-38 BEACH 39 STREET 15828 21 38-19 BEACH CHANNEL 15828 26 DRIVE 333 BEACH 38 STREET 15828 37 331 BEACH 38 STREET 15828 40 311 BEACH 38 STREET 15828 50 309 BEACH 38 STREET 15828 51 305 BEACH 38 STREET 15828 51 305 BEACH 38 STREET 15828 51 305 BEACH 38 STREET 15828 51 307 BEACH 38 STREET 15828 51 308 BEACH 38 STREET 15828 51 309 BEACH 38 STREET 15828 51 309 BEACH 38 STREET 15828 52 301 BEACH 38 STREET 15828 52 302 BEACH 38 STREET 15828 117 327 BEACH 38 STREET 15828 117 327 BEACH 38 STREET 15828 140 ROCKAWAY BEACH BLVD 15829 1	3-14 BEACH 39 STREET	15828	7
3-24 BEACH 39 STREET 15828 13 3-26 BEACH 39 STREET 15828 15 3-30 BEACH 39 STREET 15828 17 3-36 BEACH 39 STREET 15828 18 3-38 BEACH 39 STREET 15828 21 38-19 BEACH CHANNEL 15828 26 DRIVE 333 BEACH 38 STREET 15828 37 331 BEACH 38 STREET 15828 40 311 BEACH 38 STREET 15828 50 309 BEACH 38 STREET 15828 51 305 BEACH 38 STREET 15828 51 305 BEACH 38 STREET 15828 51 305 BEACH 38 STREET 15828 52 303 BEACH 38 STREET 15828 53 3-32 BEACH 39 STREET 15828 117 327 BEACH 38 STREET 15828 140 ROCKAWAY BEACH BLVD 15829 1	3-18 BEACH 39 STREET	15828	9
3-26 BEACH 39 STREET 15828 15 3-30 BEACH 39 STREET 15828 17 3-36 BEACH 39 STREET 15828 18 3-38 BEACH 39 STREET 15828 21 38-19 BEACH CHANNEL 15828 26 DRIVE 333 BEACH 38 STREET 15828 37 331 BEACH 38 STREET 15828 40 311 BEACH 38 STREET 15828 50 309 BEACH 38 STREET 15828 51 305 BEACH 38 STREET 15828 51 305 BEACH 38 STREET 15828 51 305 BEACH 38 STREET 15828 51 307 BEACH 38 STREET 15828 52 308 BEACH 38 STREET 15828 52 309 BEACH 38 STREET 15828 117 327 BEACH 38 STREET 15828 117 327 BEACH 38 STREET 15828 140 ROCKAWAY BEACH BLVD 15829 1	3-20 BEACH 39 STREET	15828	11
3-30 BEACH 39 STREET 15828 17 3-36 BEACH 39 STREET 15828 18 3-38 BEACH 39 STREET 15828 21 38-19 BEACH CHANNEL 15828 26 DRIVE 333 BEACH 38 STREET 15828 37 331 BEACH 38 STREET 15828 40 311 BEACH 38 STREET 15828 50 309 BEACH 38 STREET 15828 51 305 BEACH 38 STREET 15828 51 305 BEACH 38 STREET 15828 52 303 BEACH 38 STREET 15828 52 303 BEACH 38 STREET 15828 53 3-32 BEACH 39 STREET 15828 117 327 BEACH 38 STREET 15828 140 ROCKAWAY BEACH BLVD 15829 1	3-24 BEACH 39 STREET	15828	13
3-36 BEACH 39 STREET 15828 21 3-38 BEACH 39 STREET 15828 21 38-19 BEACH CHANNEL 15828 26 DRIVE 333 BEACH 38 STREET 15828 37 331 BEACH 38 STREET 15828 40 311 BEACH 38 STREET 15828 50 309 BEACH 38 STREET 15828 51 305 BEACH 38 STREET 15828 51 305 BEACH 38 STREET 15828 52 303 BEACH 38 STREET 15828 52 303 BEACH 38 STREET 15828 53 3-32 BEACH 39 STREET 15828 117 327 BEACH 38 STREET 15828 140 ROCKAWAY BEACH BLVD 15829 1 ROCKAWAY BEACH BLVD 15829 2	3-26 BEACH 39 STREET	15828	15
3-38 BEACH 39 STREET 15828 21 38-19 BEACH CHANNEL 15828 26 DRIVE 333 BEACH 38 STREET 15828 37 331 BEACH 38 STREET 15828 40 311 BEACH 38 STREET 15828 50 309 BEACH 38 STREET 15828 51 305 BEACH 38 STREET 15828 52 303 BEACH 38 STREET 15828 52 303 BEACH 38 STREET 15828 52 3-32 BEACH 39 STREET 15828 117 327 BEACH 38 STREET 15828 140 ROCKAWAY BEACH BLVD 15829 1 ROCKAWAY BEACH BLVD 15829 2	3-30 BEACH 39 STREET	15828	17
38-19 BEACH CHANNEL 15828 26 DRIVE 333 BEACH 38 STREET 15828 37 331 BEACH 38 STREET 15828 40 311 BEACH 38 STREET 15828 50 309 BEACH 38 STREET 15828 51 305 BEACH 38 STREET 15828 52 303 BEACH 38 STREET 15828 53 3-32 BEACH 39 STREET 15828 117 327 BEACH 38 STREET 15828 140 ROCKAWAY BEACH BLVD 15829 1 ROCKAWAY BEACH BLVD 15829 2	3-36 BEACH 39 STREET	15828	18
DRIVE 333 BEACH 38 STREET 15828 37 331 BEACH 38 STREET 15828 40 311 BEACH 38 STREET 15828 50 309 BEACH 38 STREET 15828 51 305 BEACH 38 STREET 15828 52 303 BEACH 38 STREET 15828 53 3-32 BEACH 39 STREET 15828 117 327 BEACH 38 STREET 15828 140 ROCKAWAY BEACH BLVD 15829 1 ROCKAWAY BEACH BLVD 15829 2	3-38 BEACH 39 STREET	15828	21
333 BEACH 38 STREET 15828 37 331 BEACH 38 STREET 15828 40 311 BEACH 38 STREET 15828 50 309 BEACH 38 STREET 15828 51 305 BEACH 38 STREET 15828 52 303 BEACH 38 STREET 15828 53 3-32 BEACH 39 STREET 15828 117 327 BEACH 38 STREET 15828 140 ROCKAWAY BEACH BLVD 15829 1 ROCKAWAY BEACH BLVD 15829 2		15828	26
311 BEACH 38 STREET 15828 50 309 BEACH 38 STREET 15828 51 305 BEACH 38 STREET 15828 52 303 BEACH 38 STREET 15828 53 3-32 BEACH 39 STREET 15828 117 327 BEACH 38 STREET 15828 140 ROCKAWAY BEACH BLVD 15829 1 ROCKAWAY BEACH BLVD 15829 2		15828	37
309 BEACH 38 STREET 15828 51 305 BEACH 38 STREET 15828 52 303 BEACH 38 STREET 15828 53 3-32 BEACH 39 STREET 15828 117 327 BEACH 38 STREET 15828 140 ROCKAWAY BEACH BLVD 15829 1 ROCKAWAY BEACH BLVD 15829 2	331 BEACH 38 STREET	15828	40
305 BEACH 38 STREET 15828 52 303 BEACH 38 STREET 15828 53 3-32 BEACH 39 STREET 15828 117 327 BEACH 38 STREET 15828 140 ROCKAWAY BEACH BLVD 15829 1 ROCKAWAY BEACH BLVD 15829 2	311 BEACH 38 STREET	15828	50
303 BEACH 38 STREET 15828 53 3-32 BEACH 39 STREET 15828 117 327 BEACH 38 STREET 15828 140 ROCKAWAY BEACH BLVD 15829 1 ROCKAWAY BEACH BLVD 15829 2	309 BEACH 38 STREET	15828	51
3-32 BEACH 39 STREET 15828 117 327 BEACH 38 STREET 15828 140 ROCKAWAY BEACH BLVD 15829 1 ROCKAWAY BEACH BLVD 15829 2	305 BEACH 38 STREET	15828	52
327 BEACH 38 STREET 15828 140 ROCKAWAY BEACH BLVD 15829 1 ROCKAWAY BEACH BLVD 15829 2	303 BEACH 38 STREET	15828	53
ROCKAWAY BEACH BLVD 15829 1 ROCKAWAY BEACH BLVD 15829 2	3-32 BEACH 39 STREET	15828	117
ROCKAWAY BEACH BLVD 15829 2	327 BEACH 38 STREET	15828	140
	ROCKAWAY BEACH BLVD	15829	1
ROCKAWAY BEACH BLVD 15829 6	ROCKAWAY BEACH BLVD	15829	2
	ROCKAWAY BEACH BLVD	15829	6
ROCKAWAY BEACH BLVD 15829 8	ROCKAWAY BEACH BLVD	15829	8

15953	54
15953	56
15953	58
15953	59
15953	60
15953	61
15953	62
15953	64
15953	66
15953	68
15953	70
15953	114
15954	10
15954	13
15954	18
15954	20
15954	23
15954	25
15954	27
15954	28
15954	30
15954	31
15954	
1595/	33
	51
	56
	60
/	63
	65
	67
	68
	72
	74
	75
	77
15954	79
	15953 15953 15953 15953 15953 15953 15953 15953 15953 15953 15954 15954 15954 15954 15954 15954 15954 15954 15954 15954 15954 15954 15954 15954

ROCKAWAY BEACH BLVD	15829	9
306 BEACH 40 STREET	15829	11
310 BEACH 40 STREET	15829	13
BEACH 40 STREET	15829	15
330 BEACH 40 STREET	15829	21
332 BEACH 40 STREET	15829	22
340 BEACH 40 STREET	15829	25
342 BEACH 40 STREET	15829	26
346 BEACH 40 STREET	15829	32
348 BEACH 40 STREET	15829	33
350 BEACH 40 STREET	15829	34
3-43 BEACH 39 STREET	15829	35
3-41 BEACH 39 STREET	15829	36
3-37 BEACH 39 STREET	15829	37
3-35 BEACH 39 STREET	15829	38
3-31 BEACH 39 STREET	15829	47
3-27 BEACH 39 STREET	15829	49
3-23 BEACH 39 STREET	15829	51
BEACH 39 STREET	15829	52
BEACH 39 STREET	15829	54
BEACH 39 STREET	15829	58
336 BEACH 40 STREET	15829	123
40-16 ROCKAWAY BEACH BLVD	15830	8
40-18 ROCKAWAY BEACH BLVD	15830	10
3-18 BEACH 41 STREET	15830	18
3-20 BEACH 41 STREET	15830	20
3-24 BEACH 41 STREET	15830	21
3-26 BEACH 41 STREET	15830	22
3-30 BEACH 41 STREET	15830	24
3-32 BEACH 41 STREET	15830	25
3-36 BEACH 41 STREET	15830	27
3-38 BEACH 41 STREET	15830	29

 	15954	
405 BEACH 37 STREET	15954	81
403 BEACH 37 STREET		82
37-10 BEACH CHANNEL DRIVE	15954	83
37-12 BEACH CHANNEL	15954	0.5
DRIVE		84
37-16 BEACH CHANNEL DRIVE	15954	85
37-18 BEACH CHANNEL	15954	83
DRIVE	10,0.	86
37-20 BEACH CHANNEL	15954	0.5
DRIVE	15954	87
BEACH 38 STREET	15960	131
BEACH 43 STREET		3
404 BEACH 43 STREET	15960	4
408 BEACH 43 STREET	15960	7
410 BEACH 43 STREET	15960	8
420 BEACH 43 STREET	15960	15
422 BEACH 43 STREET	15960	16
424 BEACH 43 STREET	15960	17
BEACH 43 STREET	15960	18
430 BEACH 43 STREET	15960	20
BEACH 43 STREET	15960	21
434 BEACH 43 STREET	15960	22
436 BEACH 43 STREET	15960	23
438 BEACH 43 STREET	15960	24
BEACH 43 STREET	15960	28
	15960	
BEACH 43 STREET	1.50.50	29
BEACH 43 STREET	15960	30
462 BEACH 43 STREET	15960	34
464 BEACH 43 STREET	15960	35
466 BEACH 43 STREET	15960	37
472 BEACH 43 STREET	15960	39
476 BEACH 43 STREET	15960	41
	15960	
478 BEACH 43 STREET	15960	42
480 BEACH 43 STREET	15960	43
BEACH 43 STREET	13700	46

40-09 BEACH CHANNEL DRIVE	15830	32
40-07 BEACH CHANNEL DRIVE	15830	35
40-05 BEACH CHANNEL DRIVE	15830	41
337A BEACH 40 STREET	15830	44
337 BEACH 40 STREET	15830	47
335 BEACH 40 STREET	15830	48
333 BEACH 40 STREET	15830	49
331 BEACH 40 STREET	15830	56
329 BEACH 40 STREET	15830	57
327 BEACH 40 STREET	15830	58
323 BEACH 40 STREET	15830	59
325 BEACH 40 STREET	15830	158
321 BEACH 40 STREET	15830	159
324 BEACH 42 STREET	15831	17
326 BEACH 42 STREET	15831	18
330 BEACH 42 STREET	15831	19
332 BEACH 42 STREET	15831	21
338 BEACH 42 STREET	15831	26
344 BEACH 42 STREET	15831	27
41-19 BEACH CHANNEL DRIVE	15831	28
41-15 BEACH CHANNEL DRIVE	15831	31
3-43 BEACH 41 STREET	15831	33
3-41 BEACH 41 STREET	15831	34
3-37 BEACH 41 STREET	15831	36
3-35 BEACH 41 STREET	15831	38
3-25 BEACH 41 STREET	15831	39
3-21 BEACH 41 STREET	15831	40
3-15 BEACH 41 STREET	15831	43
41-02 ROCKAWAY BEACH BLVD	15831	46
41-06 ROCKAWAY BEACH BLVD	15831	47
41-08 ROCKAWAY BEACH BLVD	15831	49
336 BEACH 42 STREET	15831	121

	15960	
BEACH 43 STREET		48
498 BEACH 43 STREET	15960	49
496 DEACH 43 STREET	15960	49
502 BEACH 43 STREET		51
406 BEACH 43 STREET	15960	104
518 BEACH 43 STREET	15961	61
BEACH 43 STREET	15961	63
BEACH 43 STREET	15961	78
546 BEACH 43 STREET	15961	83
BEACH 43 STREET	15961	85
552 BEACH 43 STREET	15961	87
584A BEACH 43 STREET	15961	95
584 BEACH 43 STREET	15961	97
590 BEACH 43 STREET	15961	100
518 BEACH 44 STREET	15962	1
524 BEACH 44 STREET	15962	3
526 BEACH 44 STREET	15962	5
528 BEACH 44 STREET	15962	6
530 BEACH 44 STREET	15962	7
534 BEACH 44 STREET	15962	9
526 DE ACIL 44 GEDEET	15962	10
536 BEACH 44 STREET	15962	10
BEACH 44 STREET	13702	11
BEACH 44 STREET	15962	14
542 BEACH 44 STREET	15962	15
544 BEACH 44 STREET	15962	17
BEACH 44 STREET	15962	19
574 BEACH 44 STREET	15962	28
BEACH 44 STREET	15962	30
BEACH 44 STREET	15962	33
DE 4 GV 42 GED EEE	15962	
BEACH 43 STREET	15962	54
BEACH 43 STREET	13702	56
575 DE ACIL 42 CEDEET	15962	
575 BEACH 43 STREET	15962	57
569 BEACH 43 STREET	13702	59

342 BEACH 42 STREET	15831	126
41-21 BEACH CHANNEL DRIVE	15831	127
41-17 BEACH CHANNEL DRIVE	15831	128
41-11 BEACH CHANNEL DRIVE	15831	131
312 BEACH 43 STREET	15833	5
316 BEACH 43 STREET	15833	6
320 BEACH 43 STREET	15833	8
322 BEACH 43 STREET	15833	11
326 BEACH 43 STREET	15833	13
328 BEACH 43 STREET	15833	15
332 BEACH 43 STREET	15833	17
334 BEACH 43 STREET	15833	19
338 BEACH 43 STREET	15833	21
343 BEACH 42 STREET	15833	46
341 BEACH 42 STREET	15833	47
337 BEACH 42 STREET	15833	48
335 BEACH 42 STREET	15833	49
331 BEACH 42 STREET	15833	50
327 BEACH 42 STREET	15833	51
325 BEACH 42 STREET	15833	52
321 BEACH 42 STREET	15833	53
319 BEACH 42 STREET	15833	54
42-12 ROCKAWAY BEACH BLVD	15833	72
42-14 ROCKAWAY BEACH BLVD	15833	74
42-16 ROCKAWAY BEACH BLVD	15833	75
312 BEACH 44 STREET	15834	8
322 BEACH 44 STREET	15834	12
338 BEACH 44 STREET	15834	18
340 BEACH 44 STREET	15834	20
354 BEACH 44 STREET	15834	27
356 BEACH 44 STREET	15834	29
363 BEACH 43 STREET	15834	38
357 BEACH 43 STREET	15834	42
_	1	

565 BEACH 43 STREET	15962	61
	15962	
561 BEACH 43 STREET	15062	63
557 BEACH 43 STREET	15962	64
BEACH 43 STREET	15962	73
533 BEACH 43 STREET	15962	78
531 BEACH 43 STREET	15962	80
529 BEACH 43 STREET	15962	81
DELMORE COURT	15962	82
DELMORE COURT	15962	83
DELMORE COURT	15962	84
DELMORE COURT	15962	85
DELMORE COURT	15962	86
DELMORE COURT	15962	89
DELMORE COURT	15962	90
527 BEACH 43 STREET	15962	91
525 BEACH 43 STREET	15962	92
DELMORE COURT	15962	95
508 BEACH 44 STREET	15962	101
510 BEACH 44 STREET	15962	102
514 BEACH 44 STREET	15962	104
BEACH 43 STREET	15962	183
5 DELMORE COURT	15962	201
	15963	
BEACH 45 STREET	15062	1
BEACH 44 STREET	15963	21
	15963	
555 BEACH 44 STREET	15062	30
551 BEACH 44 STREET	15963	33
549 BEACH 44 STREET	15963	34
547 BEACH 44 STREET	15963	35
545 BEACH 44 STREET	15963	36
BEACH 44 STREET	15963	38
BEACH 44 STREET	15963	39
BEACH 44 STREET	15963	40
BEACH 44 STREET	15963	41

335 BEACH 43 STREET 15834 53 333 BEACH 43 STREET 15834 54 331 BEACH 43 STREET 15834 55 329 BEACH 43 STREET 15834 57 327 BEACH 43 STREET 15834 59 323 BEACH 43 STREET 15834 60 319 BEACH 43 STREET 15834 61 317 BEACH 43 STREET 15834 63 315 BEACH 43 STREET 15834 65 311 BEACH 43 STREET 15834 66 43-02 ROCKAWAY BEACH 15834 66 43-06 ROCKAWAY BEACH 15834 68 BLVD 43-10 ROCKAWAY BEACH 15834 69 BLVD 43-12 ROCKAWAY BEACH 15834 70 BLVD 43-18 ROCKAWAY BEACH 15834 72 BLVD 348 BEACH 44 STREET 15834 123 350 BEACH 44 STREET 15834 124 353 BEACH 45 STREET 15834 144 351 BEACH 45 STREET 15836 1 312 BEACH 45 STREET 15836	355 BEACH 43 STREET	15834	44
331 BEACH 43 STREET 15834 55 329 BEACH 43 STREET 15834 57 327 BEACH 43 STREET 15834 59 323 BEACH 43 STREET 15834 60 319 BEACH 43 STREET 15834 61 317 BEACH 43 STREET 15834 63 315 BEACH 43 STREET 15834 65 311 BEACH 43 STREET 15834 65 311 BEACH 43 STREET 15834 66 43-02 ROCKAWAY BEACH 15834 67 BLVD 43-10 ROCKAWAY BEACH 15834 69 BLVD 43-12 ROCKAWAY BEACH 15834 69 BLVD 43-18 ROCKAWAY BEACH 15834 70 BLVD 43-18 ROCKAWAY BEACH 15834 72 BLVD 348 BEACH 44 STREET 15834 124 350 BEACH 44 STREET 15834 124 353 BEACH 43 STREET 15834 124 351 BEACH 43 STREET 15834 144 351 BEACH 43 STREET 15834 145 332 BEACH 45 STREET 15836 18 BLVD 312 BEACH 45 STREET 15836 18 BLVD 315 BEACH 45 STREET 15836 17 BLVD 316 ROCKAWAY BEACH 15836 17 BLVD 317 ROCKAWAY BEACH 15836 17 BLVD 318 ROCKAWAY BEACH 15836 18 BLVD 44-10 ROCKAWAY BEACH 15836 19 BLVD 44-10 ROCKAWAY BEACH 15836 19 BLVD 44-12 ROCKAWAY BEACH 15836 20 BLVD 44-16 ROCKAWAY BEACH 15836 20 BLVD 44-16 ROCKAWAY BEACH 15836 20 BLVD 44-16 ROCKAWAY BEACH 15836 20	335 BEACH 43 STREET	15834	53
329 BEACH 43 STREET 15834 59 323 BEACH 43 STREET 15834 60 319 BEACH 43 STREET 15834 61 317 BEACH 43 STREET 15834 61 317 BEACH 43 STREET 15834 65 311 BEACH 43 STREET 15834 65 311 BEACH 43 STREET 15834 66 43-02 ROCKAWAY BEACH 15834 67 BLVD 43-06 ROCKAWAY BEACH 15834 69 BLVD 43-12 ROCKAWAY BEACH 15834 70 BLVD 43-16 ROCKAWAY BEACH 15834 71 BLVD 43-18 ROCKAWAY BEACH 15834 72 BLVD 348 BEACH 44 STREET 15834 123 350 BEACH 44 STREET 15834 124 351 BEACH 43 STREET 15834 124 352 BEACH 44 STREET 15834 144 351 BEACH 43 STREET 15834 144 351 BEACH 44 STREET 15834 144 351 BEACH 45 STREET 15836 14 44-02 ROCKAWAY BEACH 15836 17 BLVD 44-06 ROCKAWAY BEACH 15836 17 BLVD 44-10 ROCKAWAY BEACH 15836 19 BLVD 44-10 ROCKAWAY BEACH 15836 19 BLVD 44-12 ROCKAWAY BEACH 15836 20 BLVD 44-16 ROCKAWAY BEACH 15836 20 BLVD 44-16 ROCKAWAY BEACH 15836 20 BLVD 44-16 ROCKAWAY BEACH 15836 20	333 BEACH 43 STREET	15834	54
327 BEACH 43 STREET 15834 59 323 BEACH 43 STREET 15834 60 319 BEACH 43 STREET 15834 61 317 BEACH 43 STREET 15834 63 315 BEACH 43 STREET 15834 65 311 BEACH 43 STREET 15834 66 43-02 ROCKAWAY BEACH 15834 67 BLVD 43-06 ROCKAWAY BEACH 15834 69 BLVD 43-12 ROCKAWAY BEACH 15834 70 BLVD 43-18 ROCKAWAY BEACH 15834 71 BLVD 348 BEACH 44 STREET 15834 123 350 BEACH 44 STREET 15834 124 351 BEACH 43 STREET 15834 124 353 BEACH 44 STREET 15834 144 351 BEACH 43 STREET 15834 144 351 BEACH 43 STREET 15834 145 332 BEACH 45 STREET 15836 1 BLVD 312 BEACH 45 STREET 15836 14 44-02 ROCKAWAY BEACH 15836 17 BLVD 44-06 ROCKAWAY BEACH 15836 17 BLVD 44-10 ROCKAWAY BEACH 15836 19 BLVD 44-10 ROCKAWAY BEACH 15836 19 BLVD 44-10 ROCKAWAY BEACH 15836 20 BLVD 44-12 ROCKAWAY BEACH 15836 20 BLVD 44-16 ROCKAWAY BEACH 15836 20 BLVD 44-16 ROCKAWAY BEACH 15836 20 BLVD 44-16 ROCKAWAY BEACH 15836 20	331 BEACH 43 STREET	15834	55
323 BEACH 43 STREET 15834 60 319 BEACH 43 STREET 15834 61 317 BEACH 43 STREET 15834 63 315 BEACH 43 STREET 15834 65 311 BEACH 43 STREET 15834 66 43-02 ROCKAWAY BEACH 15834 67 BLVD 43-06 ROCKAWAY BEACH 15834 69 BLVD 43-10 ROCKAWAY BEACH 15834 70 BLVD 43-16 ROCKAWAY BEACH 15834 70 BLVD 348 BEACH 44 STREET 15834 72 BLVD 348 BEACH 44 STREET 15834 123 350 BEACH 44 STREET 15834 124 353 BEACH 43 STREET 15834 144 351 BEACH 43 STREET 15834 145 332 BEACH 45 STREET 15836 14 BLVD 312 BEACH 45 STREET 15836 14 44-02 ROCKAWAY BEACH 15836 17 BLVD 44-16 ROCKAWAY BEACH 15836 19 BLVD 44-10 ROCKAWAY BEACH 15836 19 BLVD 44-10 ROCKAWAY BEACH 15836 20 BLVD 44-16 ROCKAWAY BEACH 15836 20 BLVD 44-16 ROCKAWAY BEACH 15836 20 BLVD 44-16 ROCKAWAY BEACH 15836 20 BLVD	329 BEACH 43 STREET	15834	57
319 BEACH 43 STREET 15834 61 317 BEACH 43 STREET 15834 63 315 BEACH 43 STREET 15834 65 311 BEACH 43 STREET 15834 66 43-02 ROCKAWAY BEACH 15834 67 BLVD 43-06 ROCKAWAY BEACH 15834 69 BLVD 43-12 ROCKAWAY BEACH 15834 70 BLVD 43-16 ROCKAWAY BEACH 15834 71 BLVD 348 BEACH 44 STREET 15834 123 350 BEACH 44 STREET 15834 124 351 BEACH 43 STREET 15834 144 351 BEACH 45 STREET 15835 29 44-18 ROCKAWAY BEACH 15836 1 BLVD 312 BEACH 44 STREET 15836 14 44-02 ROCKAWAY BEACH 15836 14 44-02 ROCKAWAY BEACH 15836 17 BLVD 44-10 ROCKAWAY BEACH 15836 18 BLVD 44-10 ROCKAWAY BEACH 15836 19 BLVD 44-12 ROCKAWAY BEACH 15836 20 BLVD 44-16 ROCKAWAY BEACH 15836 21 44-16 ROCKAWAY BEA	327 BEACH 43 STREET	15834	59
317 BEACH 43 STREET 15834 63 315 BEACH 43 STREET 15834 65 311 BEACH 43 STREET 15834 66 43-02 ROCKAWAY BEACH 15834 67 BLVD 43-06 ROCKAWAY BEACH 15834 69 BLVD 43-10 ROCKAWAY BEACH 15834 70 BLVD 43-12 ROCKAWAY BEACH 15834 70 BLVD 43-18 ROCKAWAY BEACH 15834 71 BLVD 348 BEACH 44 STREET 15834 123 350 BEACH 44 STREET 15834 124 353 BEACH 43 STREET 15834 144 351 BEACH 43 STREET 15834 145 332 BEACH 45 STREET 15835 29 44-18 ROCKAWAY BEACH 15836 1 BLVD 312 BEACH 44 STREET 15836 14 44-02 ROCKAWAY BEACH 15836 17 BLVD 44-06 ROCKAWAY BEACH 15836 17 BLVD 44-10 ROCKAWAY BEACH 15836 19 BLVD 44-10 ROCKAWAY BEACH 15836 19 BLVD 44-10 ROCKAWAY BEACH 15836 20 BLVD 44-16 ROCKAWAY BEACH 15836 20 BLVD 44-16 ROCKAWAY BEACH 15836 20 BLVD	323 BEACH 43 STREET	15834	60
315 BEACH 43 STREET 15834 65 311 BEACH 43 STREET 15834 66 43-02 ROCKAWAY BEACH 15834 67 BLVD 43-06 ROCKAWAY BEACH 15834 69 BLVD 43-10 ROCKAWAY BEACH 15834 70 BLVD 43-16 ROCKAWAY BEACH 15834 71 BLVD 43-18 ROCKAWAY BEACH 15834 72 BLVD 348 BEACH 44 STREET 15834 123 350 BEACH 44 STREET 15834 124 353 BEACH 43 STREET 15834 144 351 BEACH 43 STREET 15834 145 332 BEACH 45 STREET 15836 1 BLVD 312 BEACH 45 STREET 15836 1 BLVD 312 BEACH 44 STREET 15836 14 44-02 ROCKAWAY BEACH 15836 17 BLVD 44-10 ROCKAWAY BEACH 15836 18 BLVD 44-10 ROCKAWAY BEACH 15836 19 BLVD 44-10 ROCKAWAY BEACH 15836 19 BLVD 44-12 ROCKAWAY BEACH 15836 20 BLVD 44-16 ROCKAWAY BEACH 15836 20 BLVD 44-16 ROCKAWAY BEACH 15836 20 BLVD 44-16 ROCKAWAY BEACH 15836 20	319 BEACH 43 STREET	15834	61
311 BEACH 43 STREET 15834 66 43-02 ROCKAWAY BEACH 15834 67 BLVD 43-06 ROCKAWAY BEACH 15834 68 BLVD 43-10 ROCKAWAY BEACH 15834 69 BLVD 43-12 ROCKAWAY BEACH 15834 70 BLVD 43-16 ROCKAWAY BEACH 15834 71 BLVD 43-18 ROCKAWAY BEACH 15834 72 BLVD 348 BEACH 44 STREET 15834 123 350 BEACH 44 STREET 15834 124 351 BEACH 43 STREET 15834 145 332 BEACH 43 STREET 15835 29 44-18 ROCKAWAY BEACH 15836 1 BLVD 312 BEACH 45 STREET 15836 8 315 BEACH 44 STREET 15836 14 44-02 ROCKAWAY BEACH 15836 17 BLVD 44-06 ROCKAWAY BEACH 15836 17 BLVD 44-10 ROCKAWAY BEACH 15836 19 BLVD 44-10 ROCKAWAY BEACH 15836 19 BLVD 44-12 ROCKAWAY BEACH 15836 20 BLVD 44-16 ROCKAWAY BEACH 15836 20 BLVD 44-16 ROCKAWAY BEACH 15836 20	317 BEACH 43 STREET	15834	63
43-02 ROCKAWAY BEACH BLVD 43-06 ROCKAWAY BEACH BLVD 43-10 ROCKAWAY BEACH BLVD 43-12 ROCKAWAY BEACH BLVD 43-16 ROCKAWAY BEACH BLVD 43-18 ROCKAWAY BEACH BLVD 348 BEACH 44 STREET 350 BEACH 44 STREET 15834 124 351 BEACH 43 STREET 15834 144 351 BEACH 45 STREET 15835 29 44-18 ROCKAWAY BEACH BLVD 312 BEACH 45 STREET 15836 1 BLVD 315 BEACH 44 STREET 15836 1 BLVD 416 ROCKAWAY BEACH BLVD 417 BEACH BLVD 418 ROCKAWAY BEACH BLVD 419 BEACH BLVD 410 ROCKAWAY BEACH BLVD 44-10 ROCKAWAY BEACH BLVD 44-10 ROCKAWAY BEACH BLVD 44-12 ROCKAWAY BEACH BLVD 44-12 ROCKAWAY BEACH BLVD 44-16 ROCKAWAY BEACH BLVD	315 BEACH 43 STREET	15834	65
BLVD 43-06 ROCKAWAY BEACH BLVD 43-10 ROCKAWAY BEACH BLVD 43-12 ROCKAWAY BEACH BLVD 43-16 ROCKAWAY BEACH BLVD 43-18 ROCKAWAY BEACH BLVD 348 BEACH 44 STREET 15834 123 350 BEACH 44 STREET 15834 144 351 BEACH 43 STREET 15834 145 332 BEACH 45 STREET 15835 29 44-18 ROCKAWAY BEACH BLVD 312 BEACH 45 STREET 15836 1 BLVD 315 BEACH 45 STREET 15836 1 BLVD 41-02 ROCKAWAY BEACH BLVD 44-06 ROCKAWAY BEACH BLVD 44-10 ROCKAWAY BEACH BLVD 44-10 ROCKAWAY BEACH BLVD 44-10 ROCKAWAY BEACH BLVD 44-11 ROCKAWAY BEACH BLVD 44-12 ROCKAWAY BEACH BLVD 44-16 ROCKAWAY BEACH BLVD	311 BEACH 43 STREET	15834	66
BLVD 43-10 ROCKAWAY BEACH 15834 69 BLVD 43-12 ROCKAWAY BEACH 15834 70 BLVD 43-16 ROCKAWAY BEACH 15834 71 BLVD 43-18 ROCKAWAY BEACH 15834 72 BLVD 348 BEACH 44 STREET 15834 123 350 BEACH 44 STREET 15834 124 353 BEACH 43 STREET 15834 144 351 BEACH 43 STREET 15834 145 332 BEACH 45 STREET 15835 29 44-18 ROCKAWAY BEACH 15836 1 BLVD 312 BEACH 45 STREET 15836 8 315 BEACH 45 STREET 15836 1 BLVD 44-02 ROCKAWAY BEACH 15836 17 BLVD 44-06 ROCKAWAY BEACH 15836 17 BLVD 44-10 ROCKAWAY BEACH 15836 18 BLVD 44-10 ROCKAWAY BEACH 15836 19 BLVD 44-12 ROCKAWAY BEACH 15836 20 BLVD 44-16 ROCKAWAY BEACH 15836 20 BLVD		15834	67
BLVD 43-12 ROCKAWAY BEACH 15834 70 BLVD 43-16 ROCKAWAY BEACH 15834 71 BLVD 43-18 ROCKAWAY BEACH 15834 72 BLVD 348 BEACH 44 STREET 15834 123 350 BEACH 44 STREET 15834 124 353 BEACH 43 STREET 15834 144 351 BEACH 43 STREET 15835 29 44-18 ROCKAWAY BEACH 15836 1 BLVD 312 BEACH 45 STREET 15836 8 315 BEACH 44 STREET 15836 14 44-02 ROCKAWAY BEACH 15836 17 BLVD 44-06 ROCKAWAY BEACH 15836 17 BLVD 44-10 ROCKAWAY BEACH 15836 19 BLVD 44-10 ROCKAWAY BEACH 15836 19 BLVD 44-12 ROCKAWAY BEACH 15836 20 BLVD 44-16 ROCKAWAY BEACH 15836 20 BLVD		15834	68
BLVD 43-16 ROCKAWAY BEACH 15834 71 BLVD 43-18 ROCKAWAY BEACH 15834 72 BLVD 348 BEACH 44 STREET 15834 123 350 BEACH 44 STREET 15834 124 353 BEACH 43 STREET 15834 144 351 BEACH 43 STREET 15834 145 332 BEACH 45 STREET 15835 29 44-18 ROCKAWAY BEACH 15836 1 BLVD 312 BEACH 45 STREET 15836 8 315 BEACH 44 STREET 15836 14 44-02 ROCKAWAY BEACH 15836 17 BLVD 44-06 ROCKAWAY BEACH 15836 17 BLVD 44-10 ROCKAWAY BEACH 15836 19 BLVD 44-12 ROCKAWAY BEACH 15836 20 BLVD 44-16 ROCKAWAY BEACH 15836 20		15834	69
BLVD 43-18 ROCKAWAY BEACH 15834 72 BLVD 348 BEACH 44 STREET 15834 123 350 BEACH 44 STREET 15834 124 353 BEACH 43 STREET 15834 144 351 BEACH 43 STREET 15834 145 332 BEACH 45 STREET 15835 29 44-18 ROCKAWAY BEACH 15836 1 BLVD 312 BEACH 45 STREET 15836 8 315 BEACH 44 STREET 15836 14 44-02 ROCKAWAY BEACH 15836 17 BLVD 44-06 ROCKAWAY BEACH 15836 17 BLVD 44-10 ROCKAWAY BEACH 15836 18 BLVD 44-10 ROCKAWAY BEACH 15836 19 BLVD 44-12 ROCKAWAY BEACH 15836 20 BLVD 44-16 ROCKAWAY BEACH 15836 20		15834	70
BLVD 348 BEACH 44 STREET 15834 123 350 BEACH 44 STREET 15834 124 353 BEACH 43 STREET 15834 144 351 BEACH 43 STREET 15834 145 332 BEACH 45 STREET 15835 29 44-18 ROCKAWAY BEACH 15836 1 BLVD 312 BEACH 45 STREET 15836 8 315 BEACH 44 STREET 15836 14 44-02 ROCKAWAY BEACH 15836 17 BLVD 44-06 ROCKAWAY BEACH 15836 17 BLVD 44-10 ROCKAWAY BEACH 15836 18 BLVD 44-10 ROCKAWAY BEACH 15836 19 BLVD 44-12 ROCKAWAY BEACH 15836 20 BLVD 44-16 ROCKAWAY BEACH 15836 20		15834	71
348 BEACH 44 STREET 15834 123 350 BEACH 44 STREET 15834 124 353 BEACH 43 STREET 15834 144 351 BEACH 43 STREET 15834 145 332 BEACH 45 STREET 15835 29 44-18 ROCKAWAY BEACH 15836 1 BLVD 15836 8 315 BEACH 45 STREET 15836 8 315 BEACH 44 STREET 15836 14 44-02 ROCKAWAY BEACH 15836 17 BLVD 15836 18 BLVD 15836 19 BLVD 15836 20 BLVD 15836 20 44-12 ROCKAWAY BEACH 15836 20 BLVD 15836 21		15834	72
353 BEACH 43 STREET 15834 144 351 BEACH 43 STREET 15834 145 332 BEACH 45 STREET 15835 29 44-18 ROCKAWAY BEACH 15836 1 BLVD 312 BEACH 45 STREET 15836 8 315 BEACH 44 STREET 15836 14 44-02 ROCKAWAY BEACH 15836 17 BLVD 44-06 ROCKAWAY BEACH 15836 18 BLVD 44-10 ROCKAWAY BEACH 15836 19 BLVD 44-12 ROCKAWAY BEACH 15836 20 BLVD 44-16 ROCKAWAY BEACH 15836 20		15834	123
351 BEACH 43 STREET 15834 145 332 BEACH 45 STREET 15835 29 44-18 ROCKAWAY BEACH 15836 1 BLVD 312 BEACH 45 STREET 15836 8 315 BEACH 44 STREET 15836 14 44-02 ROCKAWAY BEACH 15836 17 BLVD 44-06 ROCKAWAY BEACH 15836 18 BLVD 44-10 ROCKAWAY BEACH 15836 19 BLVD 44-12 ROCKAWAY BEACH 15836 20 BLVD 44-16 ROCKAWAY BEACH 15836 21	350 BEACH 44 STREET	15834	124
332 BEACH 45 STREET 15835 29 44-18 ROCKAWAY BEACH 15836 1 BLVD 312 BEACH 45 STREET 15836 8 315 BEACH 44 STREET 15836 14 44-02 ROCKAWAY BEACH 15836 17 BLVD 44-06 ROCKAWAY BEACH 15836 18 BLVD 44-10 ROCKAWAY BEACH 15836 19 BLVD 44-12 ROCKAWAY BEACH 15836 20 BLVD 44-16 ROCKAWAY BEACH 15836 20	353 BEACH 43 STREET	15834	144
44-18 ROCKAWAY BEACH BLVD 312 BEACH 45 STREET 15836 8 315 BEACH 44 STREET 15836 14 44-02 ROCKAWAY BEACH BLVD 44-06 ROCKAWAY BEACH BLVD 44-10 ROCKAWAY BEACH BLVD 44-12 ROCKAWAY BEACH BLVD 44-12 ROCKAWAY BEACH BLVD 44-16 ROCKAWAY BEACH 15836 20 BLVD	351 BEACH 43 STREET	15834	145
BLVD 312 BEACH 45 STREET 15836 8 315 BEACH 44 STREET 15836 14 44-02 ROCKAWAY BEACH 15836 17 BLVD 44-06 ROCKAWAY BEACH 15836 18 BLVD 44-10 ROCKAWAY BEACH 15836 19 BLVD 44-12 ROCKAWAY BEACH 15836 20 BLVD 44-16 ROCKAWAY BEACH 15836 21	332 BEACH 45 STREET	15835	29
315 BEACH 44 STREET 15836 14 44-02 ROCKAWAY BEACH 15836 17 BLVD 44-06 ROCKAWAY BEACH 15836 18 BLVD 44-10 ROCKAWAY BEACH 15836 19 BLVD 44-12 ROCKAWAY BEACH 15836 20 BLVD 44-16 ROCKAWAY BEACH 15836 21		15836	1
44-02 ROCKAWAY BEACH 15836 17 BLVD 44-06 ROCKAWAY BEACH 15836 18 BLVD 44-10 ROCKAWAY BEACH 15836 19 BLVD 44-12 ROCKAWAY BEACH 15836 20 BLVD 44-16 ROCKAWAY BEACH 15836 21	312 BEACH 45 STREET	15836	8
BLVD 44-06 ROCKAWAY BEACH 15836 18 BLVD 44-10 ROCKAWAY BEACH 15836 19 BLVD 44-12 ROCKAWAY BEACH 15836 20 BLVD 44-16 ROCKAWAY BEACH 15836 21	315 BEACH 44 STREET	15836	14
BLVD 44-10 ROCKAWAY BEACH 15836 19 BLVD 44-12 ROCKAWAY BEACH 15836 20 BLVD 44-16 ROCKAWAY BEACH 15836 21		15836	17
BLVD 44-12 ROCKAWAY BEACH 15836 20 BLVD 44-16 ROCKAWAY BEACH 15836 21		15836	18
44-12 ROCKAWAY BEACH 15836 20 BLVD 44-16 ROCKAWAY BEACH 15836 21	44-10 ROCKAWAY BEACH	15836	19
	44-12 ROCKAWAY BEACH	15836	20
		15836	21

1	15963	I
BEACH 44 STREET		42
BEACH 44 STREET	15963	43
529 BEACH 44 STREET	15963	44
527 BEACH 44 STREET	15963	45
44-02 NORTON AVENUE	15963	46
44-04 NORTON AVENUE	15963	47
44-06 NORTON AVENUE	15963	48
44-16 NORTON AVENUE	15963	53
NORTON AVENUE	15963	54
528 BEACH 45 STREET	15963	55
45-18 NORTON AVENUE	15964	50
	15964	
45-16 NORTON AVENUE	15964	51
45-14 NORTON AVENUE	13904	53
	15964	
NORTON AVENUE	15964	54
BEACH 45 STREET	13904	55
	15964	
BEACH 45 STREET	15964	58
45-02 NORTON AVENUE	13904	61
45-04 NORTON AVENUE	15964	62
45-06 NORTON AVENUE	15964	63
45-08 NORTON AVENUE	15964	64
45-10 NORTON AVENUE	15964	65
45-12R NORTON AVENUE	15964	152
	15964	
45-12 NORTON AVENUE	15065	153
402 BEACH 44 STREET	15965	3
416 BEACH 44 STREET	15965	12
432 BEACH 44 STREET	15965	19
+32 BEACH +4 STREET	15965	19
434 BEACH 44 STREET		20
420 DE A CH 44 CTDEET	15965	21
438 BEACH 44 STREET	15965	21
BEACH 44 STREET	15705	29
DE A CIU AA GERREET	15965	2.1
BEACH 44 STREET		31

BEACH 46 STREET 15837 BEACH 46 STREET 15837	10
BEACH 46 STREET 15837	
	12
338 BEACH 46 STREET 15837	19
BEACH 46 STREET 15837	23
354 BEACH 46 STREET 15837	27
358 BEACH 46 STREET 15837	29
BEACH 46 STREET 15837	31
BEACH CHANNEL DRIVE 15837	33
BEACH 45 STREET 15837	41
BEACH 45 STREET 15837	47
BEACH 45 STREET 15837	49
BEACH 45 STREET 15837	51
BEACH 45 STREET 15837	52
BEACH 45 STREET 15837	54
319 BEACH 45 STREET 15837	64
317 BEACH 45 STREET 15837	68
315 BEACH 45 STREET 15837	70
311 BEACH 45 STREET 15837	71
309 BEACH 45 STREET 15837	72
305 BEACH 45 STREET 15837	73
303 BEACH 45 STREET 15837	74
316 BEACH 47 STREET 15838	3
318 BEACH 47 STREET 15838	5
320 BEACH 47 STREET 15838	6
BEACH 47 STREET 15838	7
BEACH 47 STREET 15838	9
334 BEACH 47 STREET 15838	11
336 BEACH 47 STREET 15838	12
BEACH 47 STREET 15838	13
BEACH 47 STREET 15838	15
BEACH 47 STREET 15838	17
BEACH 47 STREET 15838	19
BEACH 47 STREET 15838	20
354 BEACH 47 STREET 15838	21

BEACH 44 STREET	15965	34
BEACH 44 STREET	15965	35
466 BEACH 44 STREET	15965	36
468 BEACH 44 STREET	15965	37
BEACH 44 STREET	15965	38
474 BEACH 44 STREET	15965	40
482 BEACH 44 STREET	15965	43
498 BEACH 44 STREET	15965	51
500 BEACH 44 STREET	15965	52
502 BEACH 44 STREET	15965	53
504 BEACH 44 STREET	15965	54
BEACH 44 STREET	15965	55
BEACH 43 STREET	15965	67
BEACH 43 STREET	15965	68
BEACH 43 STREET	15965	69
BEACH 43 STREET	15965	70
BEACH 43 STREET	15965	71
BEACH 43 STREET	15965	73
489 BEACH 43 STREET	15965	75
483 BEACH 43 STREET	15965	79
481 BEACH 43 STREET	15965	80
479 BEACH 43 STREET	15965	81
473 BEACH 43 STREET	15965	84
471 BEACH 43 STREET	15965	85
469 BEACH 43 STREET	15965	86
467 BEACH 43 STREET	15965	87
453 BEACH 43 STREET	15965	93
BEACH 43 STREET	15965	95
443 BEACH 43 STREET	15965	96
441 BEACH 43 STREET	15965	97
439 BEACH 43 STREET	15965	98
437 BEACH 43 STREET	15965	99
435 BEACH 43 STREET	15965	100
BEACH 43 STREET	15965	101
433 BEACH 43 STREET	15965	103

356 BEACH 47 STREET	15838	22
360 BEACH 47 STREET	15838	24
BEACH 47 STREET	15838	25
46-15 BEACH CHANNEL DRIVE	15838	27
46-11 BEACH CHANNEL DRIVE	15838	30
46-09 BEACH CHANNEL DRIVE	15838	31
46-05 BEACH CHANNEL DRIVE	15838	34
BEACH 46 STREET	15838	37
357 BEACH 46 STREET	15838	39
BEACH 46 STREET	15838	51
47-15 BEACH CHANNEL DRIVE	15839	26
357 BEACH 47 STREET	15839	40
351 BEACH 47 STREET	15839	44
335 BEACH 47 STREET	15839	51
3-02 BEACH 49 STREET	15840	1
ROCKAWAY BEACH BLVD	15845	4
ROCKAWAY BEACH BLVD	15845	8
37-01 ROCKAWAY BEACH BLVD	15845	10
ROCKAWAY BEACH BLVD	15845	13
ROCKAWAY BEACH BLVD	15845	14
ROCKAWAY BEACH BLVD	15845	15
ROCKAWAY BEACH BLVD	15845	21
ROCKAWAY BEACH BLVD	15845	44
BEACH 39 STREET	15847	79
2-04 BEACH 39 STREET	15847	80
BEACH 39 STREET	15847	81
BEACH 39 STREET	15847	82
BEACH 39 STREET	15847	83
ROCKAWAY BEACH BLVD	15847	84
ROCKAWAY BEACH BLVD	15847	85
ROCKAWAY BEACH BLVD	15847	86
ROCKAWAY BEACH BLVD	15847	87

1		
431 BEACH 43 STREET	15965	104
425 BEACH 43 STREET	15965	107
BEACH 43 STREET	15965	108
410 DE ACUL 42 CEDEET	15965	100
419 BEACH 43 STREET	15965	109
417 BEACH 43 STREET	13703	110
	15965	
415 BEACH 43 STREET	15965	111
BEACH 43 STREET	13903	112
BEACH 43 STREET	15965	114
43-00 BEACH CHANNEL	15965	
DRIVE	15065	115
478 BEACH 44 STREET	15965	140
440 BEACH 45 STREET	15966	3
444 BEACH 45 STREET	15966	5
446 BEACH 45 STREET	15966	7
448 BEACH 45 STREET	15966	8
468 BEACH 45 STREET	15966	17
470 BEACH 45 STREET	15966	18
472 BEACH 45 STREET	15966	19
472 DEACH 43 STREET	15966	19
474 BEACH 45 STREET		20
480 BEACH 45 STREET	15966	23
482 BEACH 45 STREET	15966	25
BEACH 45 STREET	15966	27
504 BEACH 45 STREET	15966	28
506 BEACH 45 STREET	15966	29
BEACH 45 STREET	15966	30
NORTON AVENUE	15966	36
BEACH 44 STREET	15966	45
BEACH 44 STREET	15966	52
493 BEACH 44 STREET	15966	53
491 BEACH 44 STREET	15966	54
479 BEACH 44 STREET	15966	59
477 BEACH 44 STREET	15966	61
469 BEACH 44 STREET	15966	65
DELICIT IT DITUELL		0.5

ROCKAWAY BEACH BLVD	15847	88
ROCKAWAY BEACH BLVD	15847	89
222 BEACH 40 STREET	15848	48
222 BEACH 40 STREET	15848	50
ROCKAWAY BEACH BLVD	15848	52
ROCKAWAY BEACH BLVD	15848	54
ROCKAWAY BEACH BLVD	15848	55
ROCKAWAY BEACH BLVD	15848	57
ROCKAWAY BEACH BLVD	15848	58
ROCKAWAY BEACH BLVD	15848	60
2-19 BEACH 39 STREET	15848	62
BEACH 39 STREET	15848	63
BEACH 39 STREET	15848	65
BEACH 39 STREET	15848	67
BEACH 41 STREET	15849	6
BEACH 41 STREET	15849	8
BEACH 41 STREET	15849	9
BEACH 41 STREET	15849	10
ROCKAWAY BEACH BLVD	15849	17
ROCKAWAY BEACH BLVD	15849	18
ROCKAWAY BEACH BLVD	15849	19
ROCKAWAY BEACH BLVD	15849	20
BEACH 40 STREET	15849	27
BEACH 40 STREET	15849	28
BEACH 40 STREET	15849	29
41-19 ROCKAWAY BEACH BLVD	15850	1
41-17 ROCKAWAY BEACH BLVD	15850	2
41-13 ROCKAWAY BEACH BLVD	15850	3
41-11 ROCKAWAY BEACH BLVD	15850	4
BEACH 41 STREET	15850	6
ROCKAWAY BEACH BLVD	15851	33
ROCKAWAY BEACH BLVD	15851	35
ROCKAWAY BEACH BLVD	15851	40

	1 1	i
465 BEACH 44 STREET	15966	66
461 BEACH 44 STREET	15966	68
459 BEACH 44 STREET	15966	70
BEACH 44 STREET	15966	72
BEACH 44 STREET	15966	74
BEACH 44 STREET	15966	75
447 BEACH 44 STREET	15966	76
BEACH 44 STREET	15966	77
BEACH 44 STREET	15966	78
441 BEACH 44 STREET	15966	79
439 BEACH 44 STREET	15966	80
437 BEACH 44 STREET	15966	81
BEACH 45 STREET	15967	10
BEACH 45 STREET	15967	12
BEACH 45 STREET	15967	13
429 BEACH 44 STREET	15967	18
BEACH 45 STREET	15967	111
406 BEACH 46 STREET	15968	5
408 BEACH 46 STREET	15968	6
BEACH 46 STREET	15968	10
BEACH 46 STREET	15968	11
424 BEACH 46 STREET	15968	12
426 BEACH 46 STREET	15968	14
430 BEACH 46 STREET	15968	16
432 BEACH 46 STREET	15968	17
	15968	
492 BEACH 46 STREET	15968	44
477 BEACH 45 STREET	13908	72
	15968	
475 BEACH 45 STREET	15968	73
BEACH 45 STREET	13900	74
BEACH 45 STREET	15968	79
463 BEACH 45 STREET	15968	80
459 BEACH 45 STREET	15968	82
457 BEACH 45 STREET	15968	83

216 BEACH 43 STREET 15851 BEACH 43 STREET 15851 ROCKAWAY BEACH BLVD 15852 BEACH 43 STREET 15852 15853 (C114	48
BEACH 43 STREET 15851 ROCKAWAY BEACH BLVD 15852 BEACH 43 STREET 15852 15853 (C114	59 64 68 40 (2) 48
ROCKAWAY BEACH BLVD 15852 BEACH 43 STREET 15852 15853 (C114	64 68 40 (2) 48
BEACH 43 STREET 15852 (C114	68 40 (2) 48
15853 (C114	40 (2) 48
15853 (C114	(2) 48
1.5050	
15853	(7)
402 BEACH 36 STREET 15952 (C96	1
406 BEACH 36 STREET 15952	
	4
408 BEACH 36 STREET 15952	4
412 BEACH 36 STREET 15952	6
414 BEACH 36 STREET 15952	8
BEACH 36 STREET 15952	13
BEACH 36 STREET 15952	25
BEACH 36 STREET 15952	27
BEACH 35 STREET 15952	38
BEACH 35 STREET 15952	42
4-31 BEACH 35 STREET 15952	46
4-23 BEACH 35 STREET 15952	48
4-21 BEACH 35 STREET 15952	50
4-17 BEACH 35 STREET 15952	52
4-15 BEACH 35 STREET 15952	53
407 BEACH 35 STREET 15952	56
405 BEACH 35 STREET 15952	58
403 BEACH 35 STREET 15952	60
401 BEACH 35 STREET 15952	61
402 BEACH 37 STREET 15953	1
404 BEACH 37 STREET 15953	2
406 BEACH 37 STREET 15953	4
422 BEACH 37 STREET 15953	10
424 BEACH 37 STREET 15953	12
426 BEACH 37 STREET 15953	14
434 BEACH 37 STREET 15953	16

1		
455 BEACH 45 STREET	15968	84
453 BEACH 45 STREET	15968	85
451 BEACH 45 STREET	15968	86
BEACH 45 STREET	15968	87
447 BEACH 45 STREET	15968	88
445 BEACH 45 STREET	15968	89
443 BEACH 45 STREET	15968	90
441 BEACH 45 STREET	15968	91
429 BEACH 45 STREET	15968	97
403 BEACH 45 STREET	15968	108
45-08 BEACH CHANNEL DRIVE	15968	208
414 BEACH 47 STREET	15969	6
416 BEACH 47 STREET	15969	7
466 BEACH 47 STREET	15969	30
468 BEACH 47 STREET	15969	31
472 BEACH 47 STREET	15969	33
BEACH 47 STREET	15969	35
481 BEACH 46 STREET	15969	40
479 BEACH 46 STREET	15969	42
BEACH 46 STREET	15969	47
BEACH 46 STREET	15969	48
BEACH 46 STREET	15969	49
BEACH 46 STREET	15969	50
457 BEACH 46 STREET	15969	51
413 BEACH 46 STREET	15969	73
BEACH 47 STREET	15969	135
NORTON AVENUE	15970	32
NORTON AVENUE	15971	1
47-10 NORTON AVENUE	15971	16
NORTON AVENUE	15971	21
NORTON AVENUE	15971	100
BEACH 48 STREET	15972	3
BEACH 47 STREET	15972	33
420 BEACH 49 STREET	15973	1

436 BEACH 37 STREET	15953	18
440 BEACH 37 STREET	15953	20
442 BEACH 37 STREET	15953	22
BEACH 37 STREET	15953	25
BEACH 37 STREET	15953	27
BEACH 37 STREET	15953	31
BEACH 36 STREET	15953	40
BEACH 36 STREET	15953	43
(Formerly Rockaway Beach Blvd. aka former Lot 9)	15825	
Rockaway Beach Blvd.	15826	
Beach 41st Place	15831	
Formerly Beach 39th Street now demapped	15847	
Formerly Beach 43 Street now demapped	15851	
Formerly Norton Avenue and Beach 36th Street now demapped	15952	

409 BEACH 48 STREET	15973	38
407 BEACH 48 STREET	15973	39
405 BEACH 48 STREET	15973	40
403 BEACH 48 STREET	15973	41
ELIZABETH AVENUE	15976	45
CONCH PLACE	15977	1
CONCH PLACE	15977	50
	15977	
CONCH PLACE		75
Formerly Beach 37th Street and	15953	
Beach 38th Street now		
demapped		
Norton Avenue	15961	
Formerly Norton Avenue now	15961	
demapped		
Formerly Beach 44th Street,	15962	
Beach 45th Street, Beach 46th		
Street now		
demapped		
Conch Place (formerly Almeda	15971	
Avenue)		
Formerly Almeda Avenue now demapped	15977	

(On March 16, 2022, Cal. No. 9, the Commission scheduled March 30, 2022 for a public hearing which has been duly advertised.)

Close the hearing.

No. 21

CD 14 C 220236 HAQ

PUBLIC HEARING:

IN THE MATTER OF an application submitted by the Department of Housing Preservation and Development (HPD)

1. pursuant to Article 16 of the General Municipal Law of New York State for:

- a. the designation of property located at Rockaway Beach Boulevard (Block 15852, Lots 64, 68); (Block 15851, Lots 33, 35, 40, 42, 44, 58, 59); (Block 15850, Lot 6), (Block 15849 Lots 6, 8, 9, 10, 17, 18, 19, 20, 27, 28, 29); (Block 15848, Lots 52, 54, 55, 57, 58, 60, 62, 63, 65, 67), (Block 15847, Lots 79, 80, 81, 82, 83, 84, 85, 86, 87, 88, 89), the demapped roadbed of Beach 43rd Street between Blocks 15852 and 15851 and the demapped roadbed of Beach 39th Street between Blocks 15848 and 15849
- b. an Urban Development Action Area Project for such area; and
- 2. pursuant to Section 197-c of the New York City Charter for the disposition of such property to a developer to be selected by HPD;

to facilitate the development of approximately 1,222 residential housing units, and commercial, community facility and open space.

(On March 16, 2022, Cal. No. 10, the Commission scheduled March 30, 2022 for a public hearing which has been duly advertised.)

Close the hearing.

No. 22

CD 14 C 220237 HUQ

PUBLIC HEARING:

IN THE MATTER OF an application submitted by the Department of Housing Preservation and Development pursuant to Section 505 of Article 15 of the General Municipal (Urban Renewal) Law of New York State and Section 197-c of the New York City Charter, for the second amendment to the Edgemere Urban Renewal Plan.

(On March 16, 2022, Cal. No. 11, the Commission scheduled March 30, 2022 for a public hearing which has been duly advertised.)

Close the hearing.

NOTICE

On Wednesday, March 30, 2022, a public hearing is being held by the City Planning Commission (CPC), accessible remotely, in conjunction with the above ULURP hearing to receive comments related to a Draft Environmental Impact Statement (DEIS) concerning an application by the New York City Department of Housing Preservation and Development ("HPD"). HPD is seeking a series of land use actions including zoning map amendments, zoning text amendments, amendments to the Edgemere URP including acquisition of real property, disposition of City-owned property, Urban Development Action Area (UDAA) designation and Urban Development Action Area Project (UDAAP) approval, and a Mayoral Zoning Override and potential future construction financing from HPD (the "Proposed Actions") to facilitate the development of market-rate and affordable housing and community amenities to benefit the neighborhood in transit-oriented areas and discourage future development in areas at greater risk to coastal hazards.

The Project Area is generally bounded by Beach 35th Street to the east, Rockaway Freeway and Rockaway Beach Boulevard to the south, Beach 50th Street and Beach 51st Street to the west, and Jamaica Bay to the north in the neighborhood of Edgemere in Queens Community District 14 on the Rockaway Peninsula.

In total, the reasonable worst-case development scenario (RWCDS) for the Proposed Actions is expected to result in 1,222 residential units in approximately 1,313,659 gross square feet (gsf), including up to 465 affordable units; approximately 115,849 gsf of local retail uses; and approximately 640 new parking spaces. Under the RWCDS, the Proposed Actions would also result in a net increment of 3,568 residents and 389 workers.

Written comments on the DEIS are requested and will be received and considered by the Lead Agency through 5 p.m. on Monday, April 11, 2022.

For instructions on how to submit comments and participate remotely, please refer to the instructions at the beginning of this agenda.

This hearing is being held pursuant to the State Environmental Quality Review Act (SEQRA) and City Environmental Quality Review (CEQR), CEQR No. 21HPD009Q.

IV. CITY PLANNING COMMISSION 2022 SCHEDULE OF MEETINGS

2								DDI.								
A	Н	SUN	MON	TUE	WED	THU	FRI	SAT	⊢	SUN	MON	TUE	WED	THU	FRI	SAT
Street	Ш							NEW YEAR'S DAY							'	
Station Matthio Matt	\Z	2	REVIEW SESSION	4	CPC 5 PUBLIC MEETING	6	7	8		3	NERFINERE	5	6	7	8	9
Second S	N	9	10	11	12	13	14	15		10	REVIEW SESSION	12	CPC 13 PUBLIC MEETING	14	15	16
23 24 25 26 27 28 29 30	X	16	MARTIN LLITHER KING, JR. DAY	18 REVIEW SESSION	CPC 19 PUBLIC MEETING	20	21	22	▎▎▔	17	18			21	22	23
The content of the	'		31 24	25	26	27	28	29			25 REVIEW SESSION	26	CPC 27 PUBLIC MEETING	28	29	30
C					CPC 2 PUBLIC MEETING	3	4	5			1	2	3	4	5	6
C	K	6	7	8	9	10	11		SI	7	REVIEW	9	PUBLIC	11	12	13
27	Š	13	REVIEW SESSION	15	CPC 16 PUBLIC MEETING	17	18	19		14	15			18	19	
27	EB	20	PRESIDENTS	22	23	24	25	26		21	REVIEW SESSION	23	CPC 24 PUBLIC MEETING	25	26	27
The image is a company of the company of the image is a company of the image is a company of t		27	28 REVIEW SESSION							28	29	30	31			
27 28 29 29 30 31				1	MEETING	3	4	5	~					1	2	3
27 28 29 29 30 31	크	6	7	8	9	10		12	BEI	4	LABOR	REVIEW SESSION	CPC 7 PUBLIC MEETING	8	9	10
27 28 29 29 30 31	ARC	13	14 REVIEW SESSION	15	PUBLIC MEETING	SEPATRICKS		19	EM	11	12			15		
REVIEW SESSION SESSION	Ş	20	21	22	23	24	25	26	EP		REVIEW SESSION	20	CPC 21 PUBLIC MEETING	22	23	24
A		27	28 REVIEW SESSION	29	CPC 30 PUBLIC MEETING	31			S	25	ROSH	27	28	29	30	
RAMADAN 10 11 12 12 13 14 15 16 16 17 18 19 20 21 22 23 24 25 25 26 27 28 29 30 20 21 22 23 24 25 25 26 27 28 29 30 20 21 22 23 24 25 25 26 27 28 29 30 20 21 22 23 24 25 25 26 27 28 29 30 20 21 22 23 24 25 25 25 26 27 28 29 20 21 22 23 24 25 25 25 25 25 25 25							1	2								1
To To To To To To To To	L		4	5	6	7	8	9	ER	2	3	4	YOM KIPPUR	6	7	8
24 25 26 CPC 27 28 29 30	PRI	PALM SUNDAY	REVIEW SESSION	12	PUBLIC MEETING	14	GOOD FRIDAY	PASSOVER		9	COLUMBUS DAY	SESSION	MEETING	13		
24 25 26 CPC 27 28 29 30	۲	EASTER							0							
No. Public Session Service Session Session Service Service Session Service Service Service Session Service	L		REVIEW SESSION		MEETING					· \			PUBLIC MEETING			
SESSION METING				AL HIR					~							
SESSION METING	_		REVIEW SESSION		PUBLIC MEETING				1BE		REVIEW SESSION	ELECTION DAY	PUBLIC MEETING		VETERANS' DAY	
SESSION METING	X								VEV.							
27 SEVIEW SESSION 28 CPC 29 30 31 31 32 33 4 5 6 7 8 9 10 11 7 18 7 12 13 14 15 16 17 18 7 18 19 20 21 22 23 24 25 25 25 25 25 25 25			REVIEW SESSION		CPC 25 PUBLIC MEETING	26	27	28	S						25	26
The image is a second of the image is a seco	Ш	29		31						27	REVIEW SESSION	29	CPC 30 PUBLIC MEETING			
	JUNE															3
			REVIEW SESSION		PUBLIC MEETING				BE							10
									EM		REVIEW SESSION	13	CPC 14 PUBLIC MEETING			
		JUNITEENIN	JUNETHENTH OBSERVED				24	25	SEC	HANDIKAH		20	21			24
		26	REVIEW	28	CPC 29 PUBLIC MEETING	30				ı		27	28	29	30	31

Review Sessions are held at 120 Broadway, lower level, starting at $1:00\,\mathrm{PM}$ **Public Meetings** are held at 120 Broadway, lower level, starting at $10:00\,\mathrm{AM}$