

. . .



**ZONING MAP** 

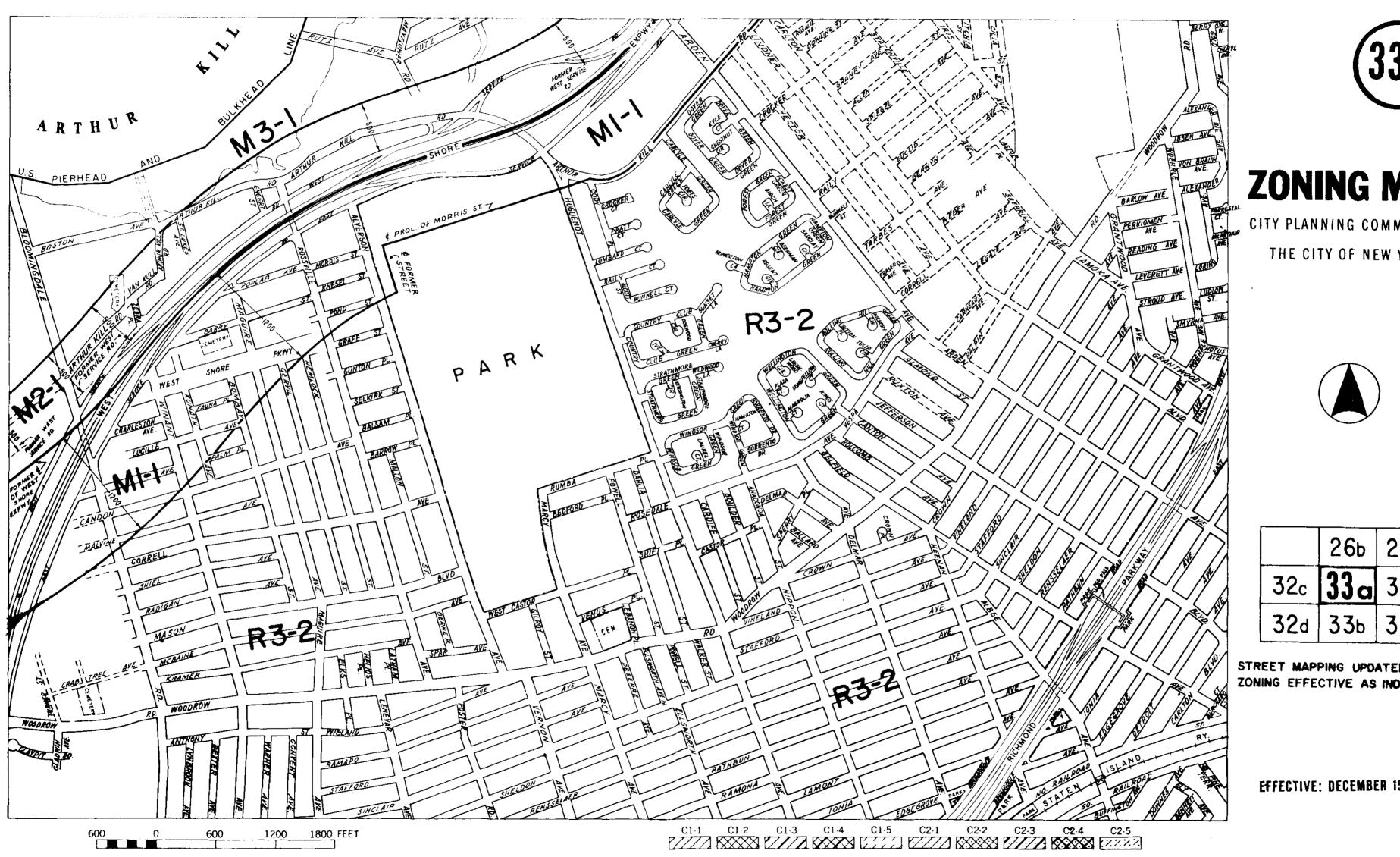
CITY PLANNING COMMISSION THE CITY OF NEW YORK



	26b	26d
32c	33a	33c
<b>32</b> d	<b>33</b> b	<b>33</b> d

EFFECTIVE: DECEMBER 15, 1961

COPYRIGHTED BY THE CITY OF NEW YORK



القرابية المتعولهم فرفاته ا

. . . . . .

. . . . . .

JJC

# **ZONING MAP**

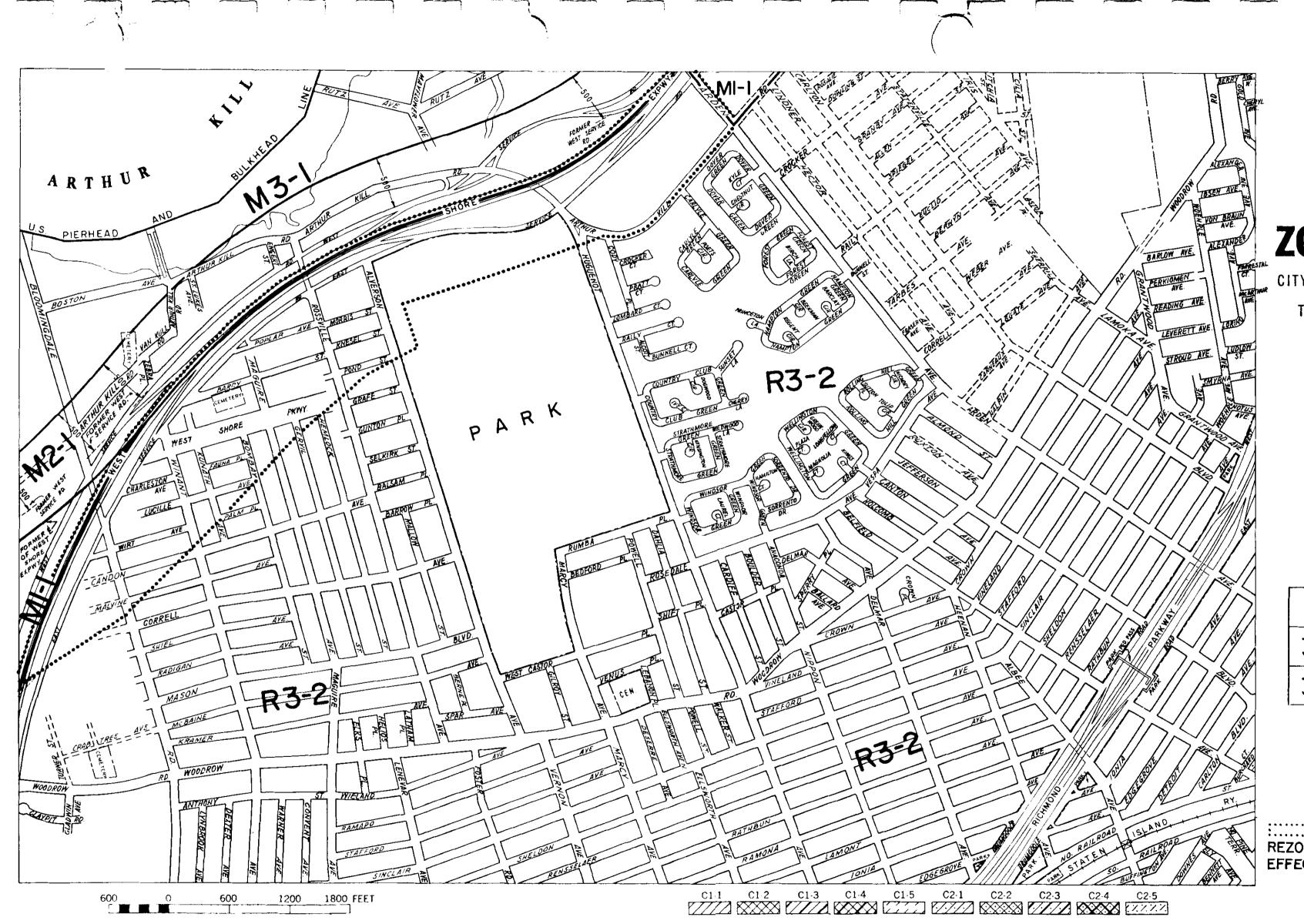
CITY PLANNING COMMISSION THE CITY OF NEW YORK

	26b	2 <b>6</b> d
32c	33a	33c
<b>32</b> d	<b>33</b> b	<b>33</b> d

STREET MAPPING UPDATED : MAY 7, 1970. ZONING EFFECTIVE AS INDICATED.

EFFECTIVE: DECEMBER 15, 1961

DOIR



والمروانية والمتعادية المروانية والمتعادي والمروان

· · · · · · · · · · · · · · · ·

. . . .

. . . . . .

. . . . .



# **ZONING MAP**

· · · · · ·

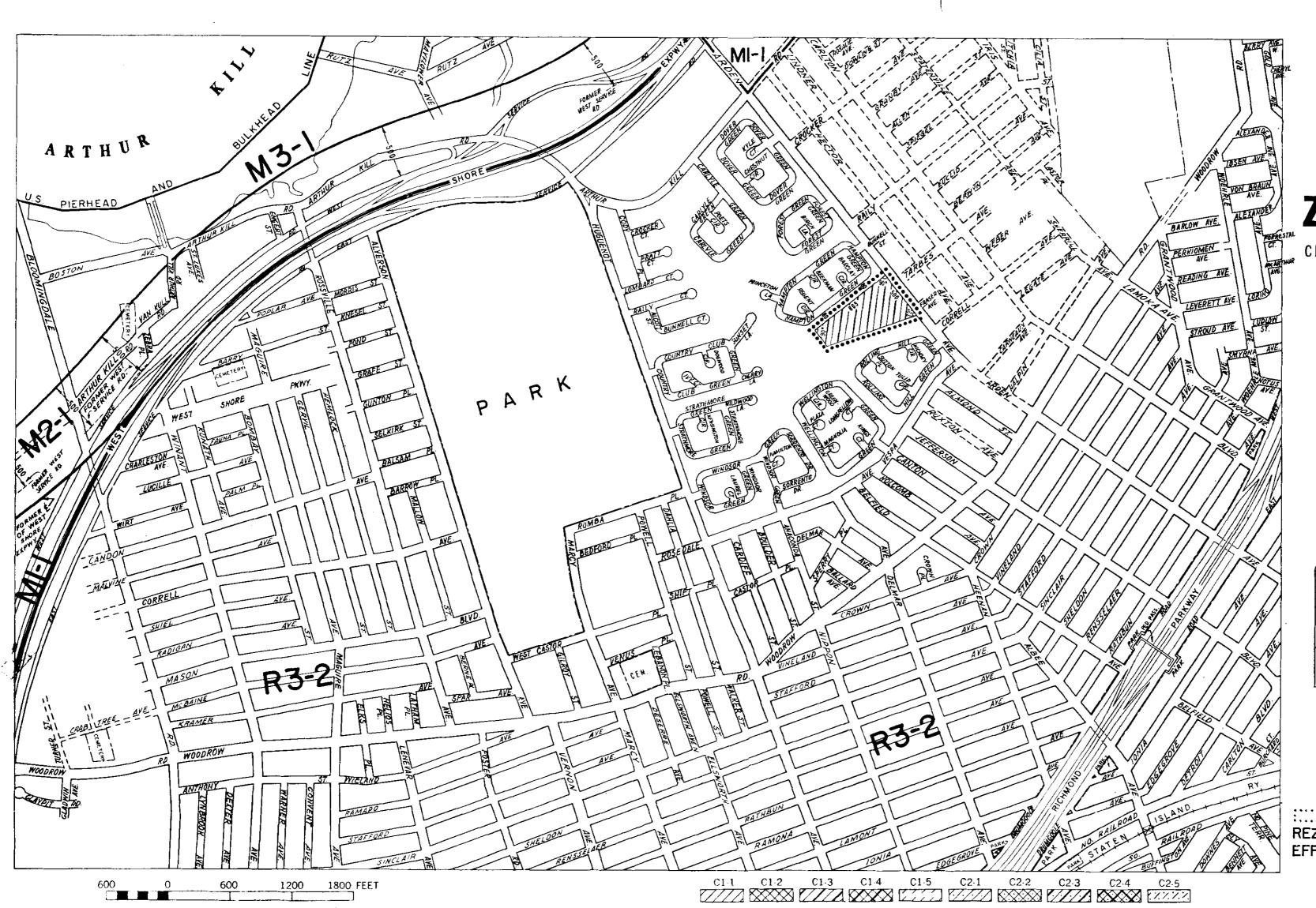
CITY PLANNING COMMISSION THE CITY OF NEW YORK



	26b	26d
32c	33a	33c
<b>32</b> d	<b>33</b> b	<b>33</b> d

EFFECTIVE:SEPTEMBER 16,1971

COPYRIGHTED BY THE CITY OF NEW YORK



· · ·

on all all a met to the second of the local

يواريها متعاريف والانتقارين بحديد فتقته تهاور والانعار بالعالم تقما فالغار

e 1

. . . . . . . .

57



**ZONING MAP** 

 $i \leq i$ 

ويهموا والمراجع والمراجع والمراجع

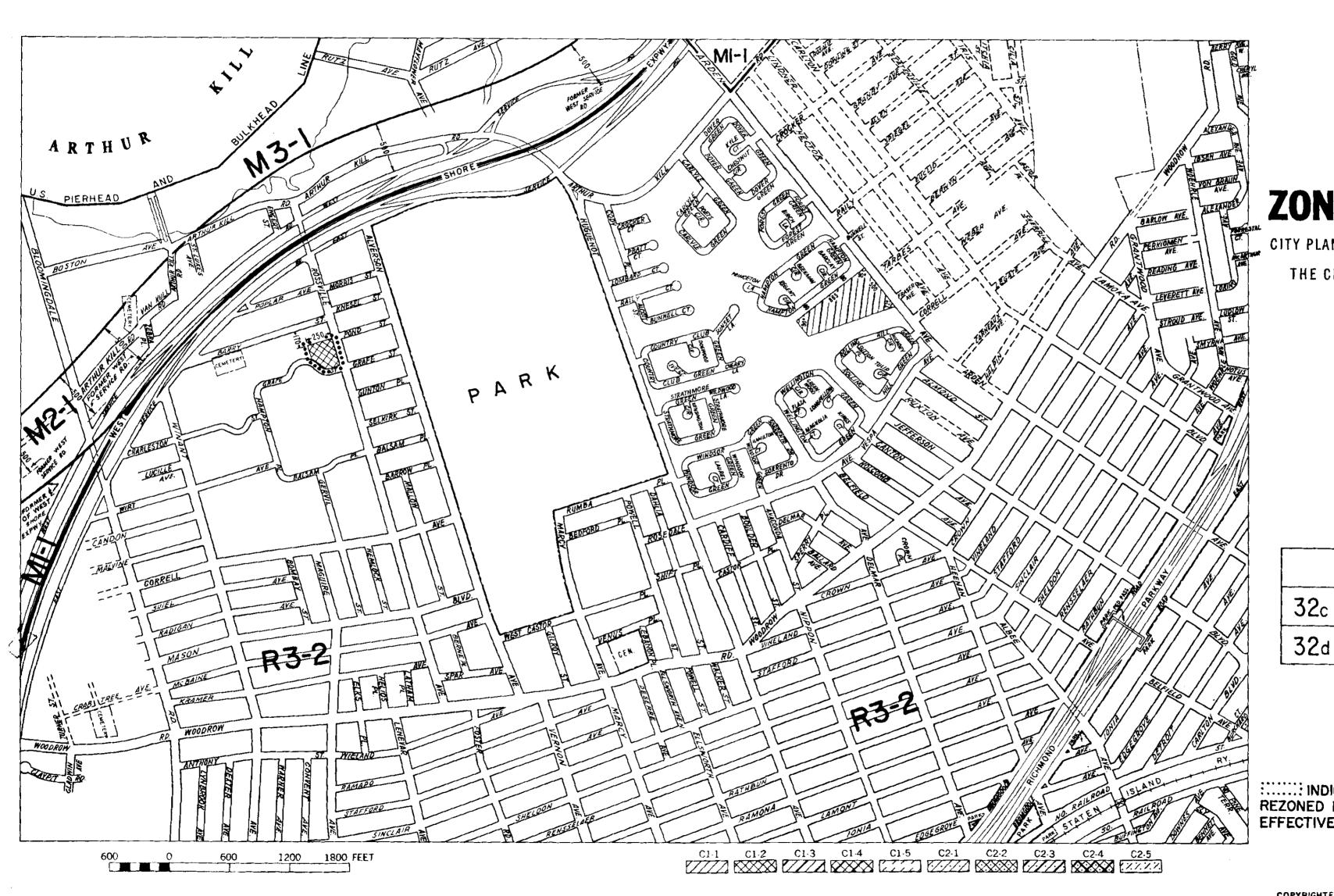
CITY PLANNING COMMISSION THE CITY OF NEW YORK



	26b	26d
32c	33a	33c
32d	<b>33</b> b	<b>33</b> d

EFFECTIVE: MAY 25, 1972 A-1057

003



1611 - States

الا مىمىرى بى بى دەرەمىمىيە كەرى بىلەردىكى يەرەپ يۇرىيىلار. أسهست برنجا الانتقاف الاستعاطة اسأا JJa

# **ZONING MAP**

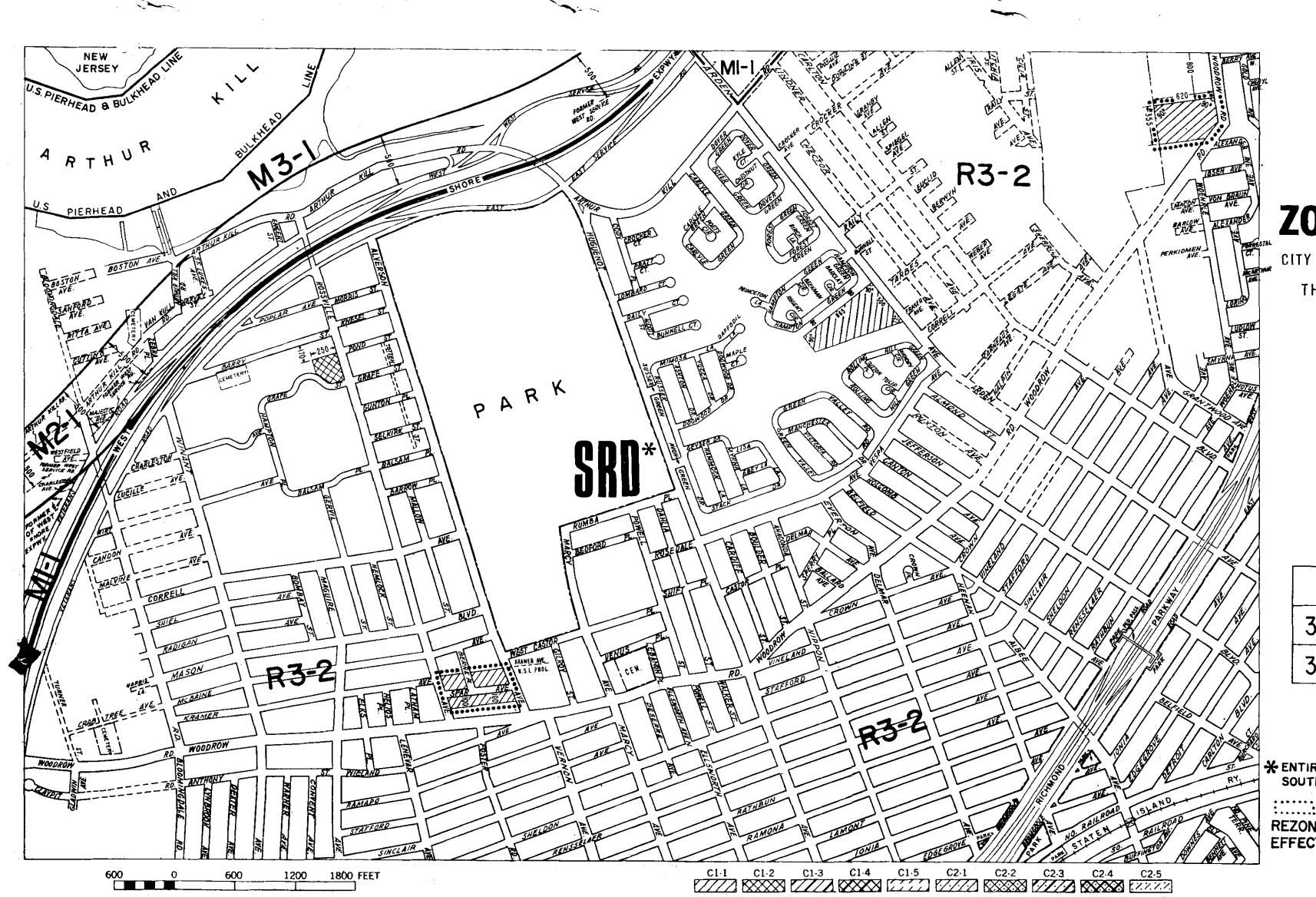
CITY PLANNING COMMISSION

THE CITY OF NEW YORK



	26b	26d
32c	33a	33c
32d	<b>33</b> b	<b>33</b> d

INDICATES PROPERTY REZONED BY AMENDMENT EFFECTIVE: JUNE 21, 1973 A-1125



. . . . . . . . . . .



## **ZONING MAP**

CITY PLANNING COMMISSION THE CITY OF NEW YORK

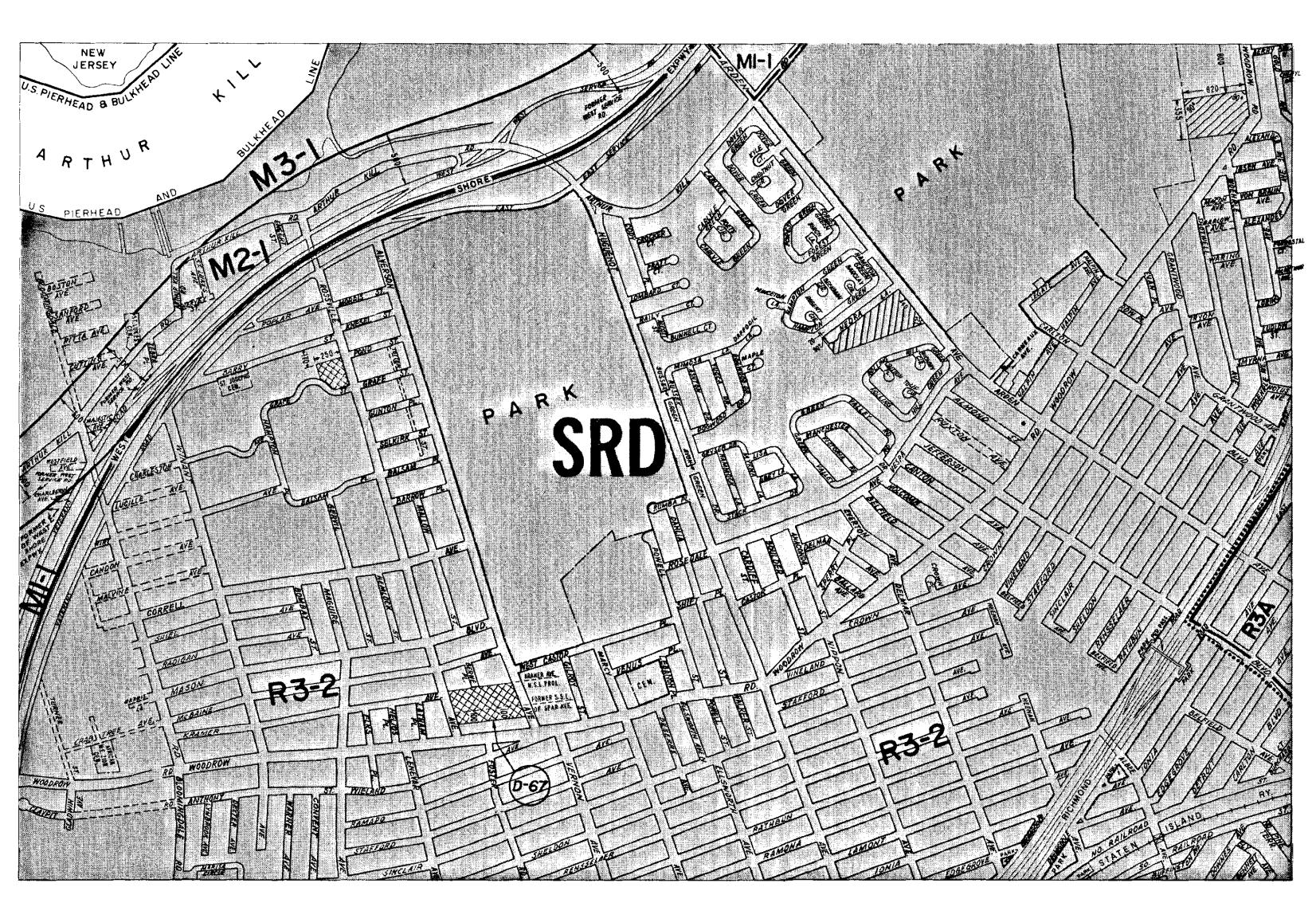


	26b	26d
32c	33a	33c
<b>32</b> d	<b>33</b> b	<b>33</b> d

\* ENTIRE MAP IS PART OF A SPECIAL SOUTH RICHMOND DISTRICT.

EFFECTIVE: SEPTEMBER 11, 1975

005



. . . . . .

600 1200 1800 FEET 600

### **ZONING MAP**

THE NEW YORK CITY PLANNING COMMISSION

## MAJOR ZONING CLASSIFICATIONS



- **R** RESIDENTIAL DISTRICT
- **C** --- COMMERCIAL DISTRICT
- MANUFACTURING DISTRICT M

The number(s) and/or letter(s) which follows an "R", "C", or "M" district designation indicates use, bulk, and other controls as described in the text of the Zoning Resolution.



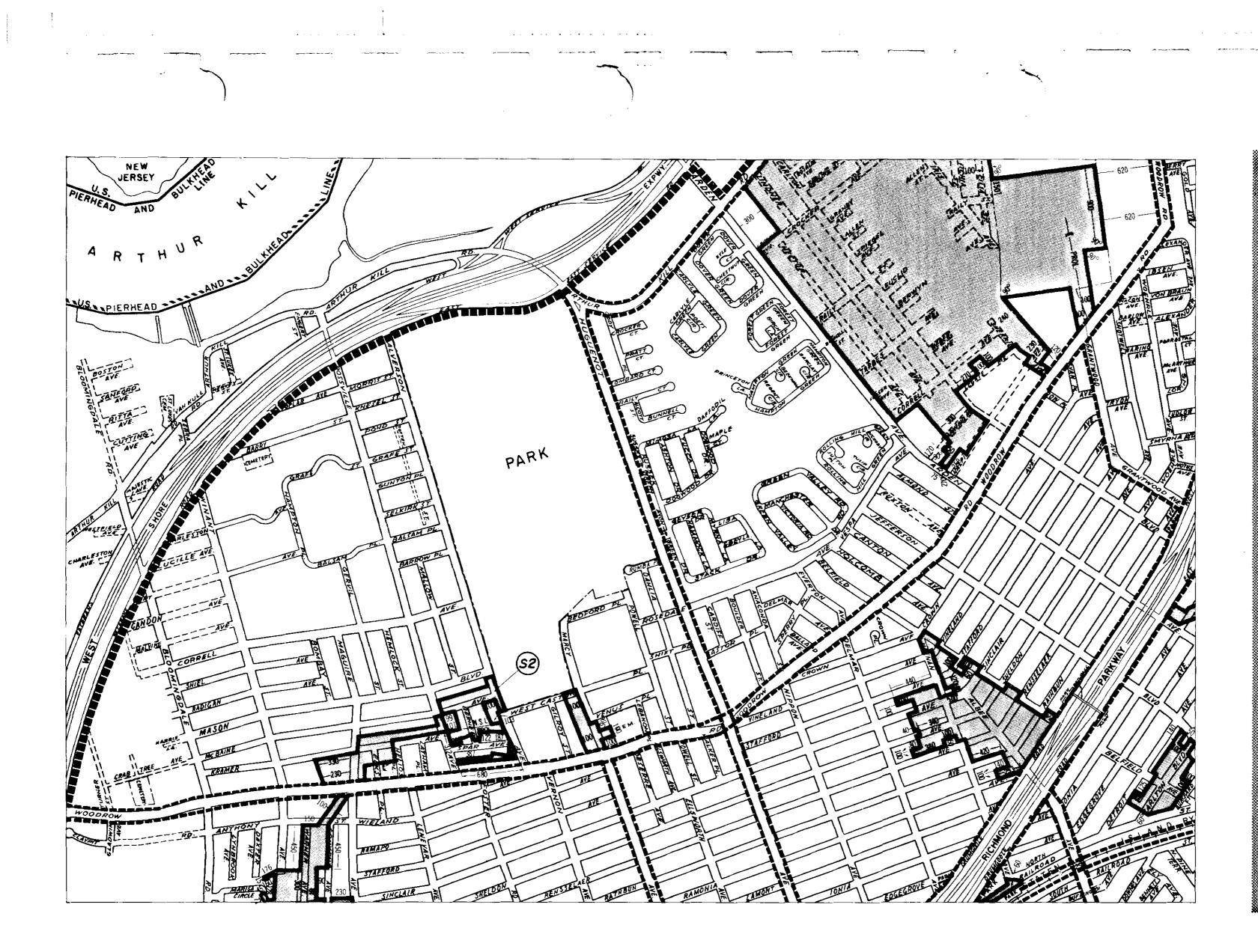
SPECIAL PURPOSE DISTRICTS

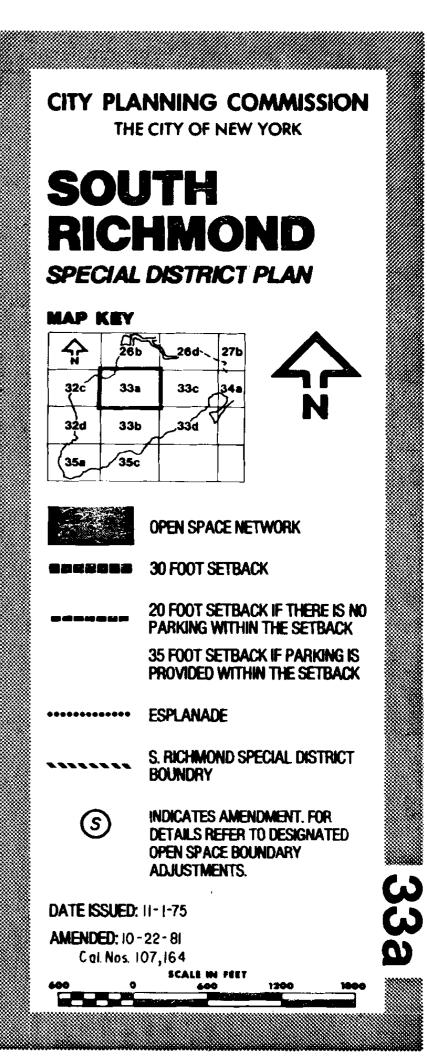
The letter(s) within the shaded area designates the special purpose district as described in the text of the Zoning Resolution.

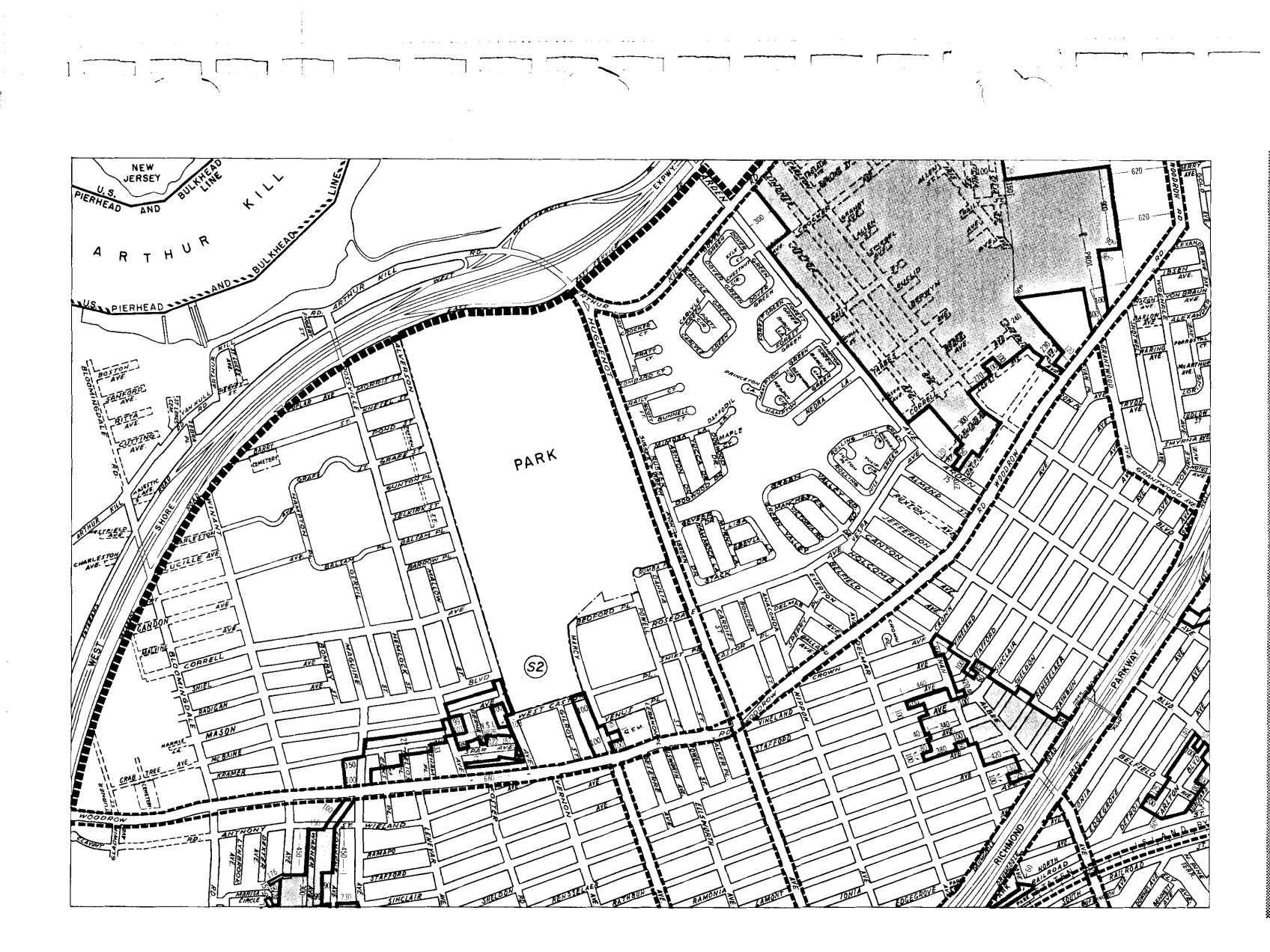
INDICATES PROPERTY REZONED BY AMENDMENT EFFECTIVE : 6-29-94 930547 ZMR A-1680 *D* RESTRICTIVE DECLARATION, FOR DETAIL REFER TO R.D. SHEET.

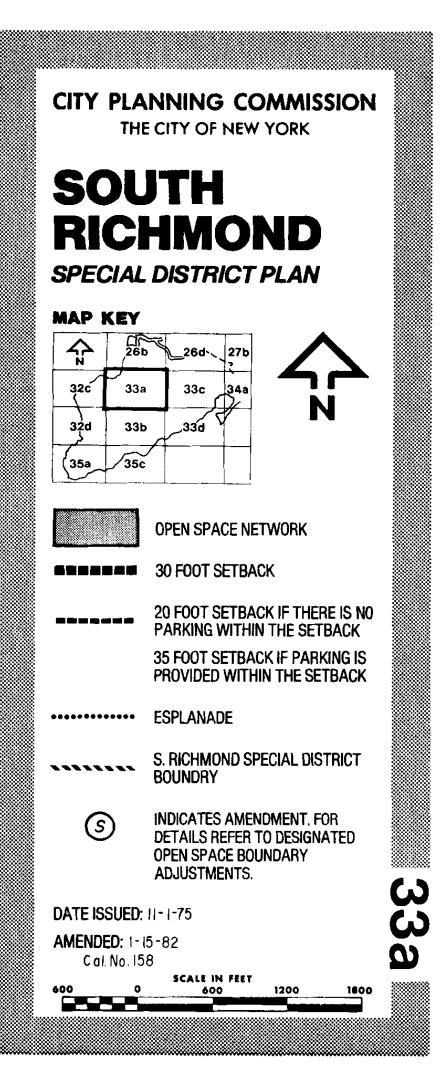
### ZONING 33 MAP KEY 26b 26d 33a $33_{\text{c}}$ 32c Ŵ 32d 33b 33d

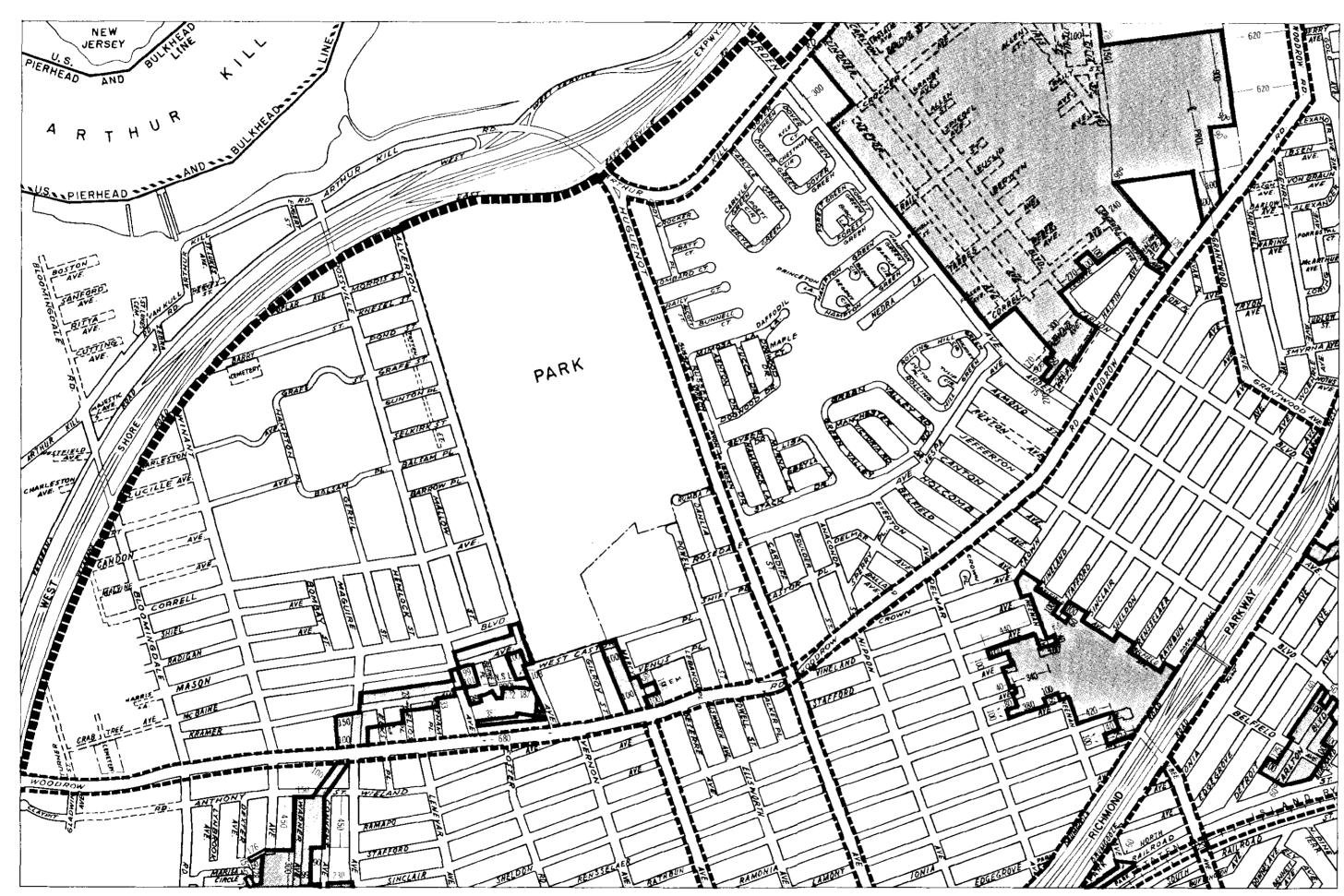
007











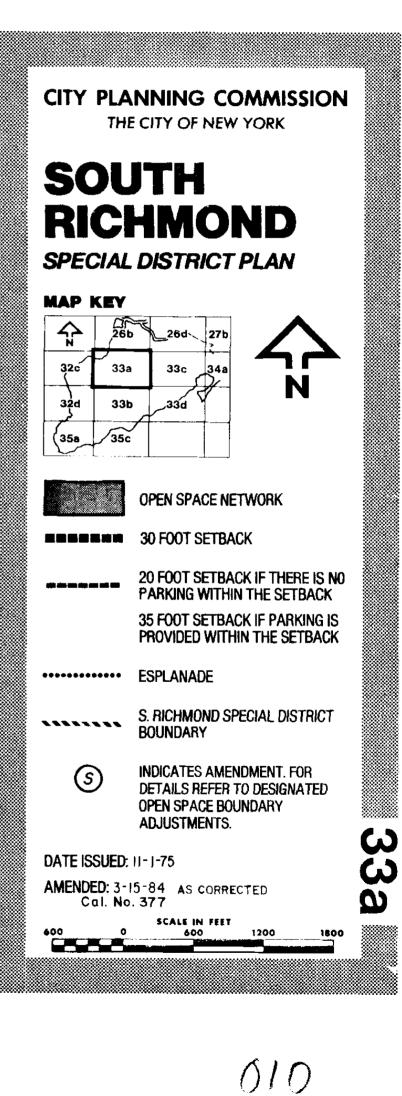
ويرجد وراد والارتيان والمراجع والتراجي والمتحم والمحمد والمحاف والمراج

. . . .

والمحتم فرادية الروح المعتم فتتعاد

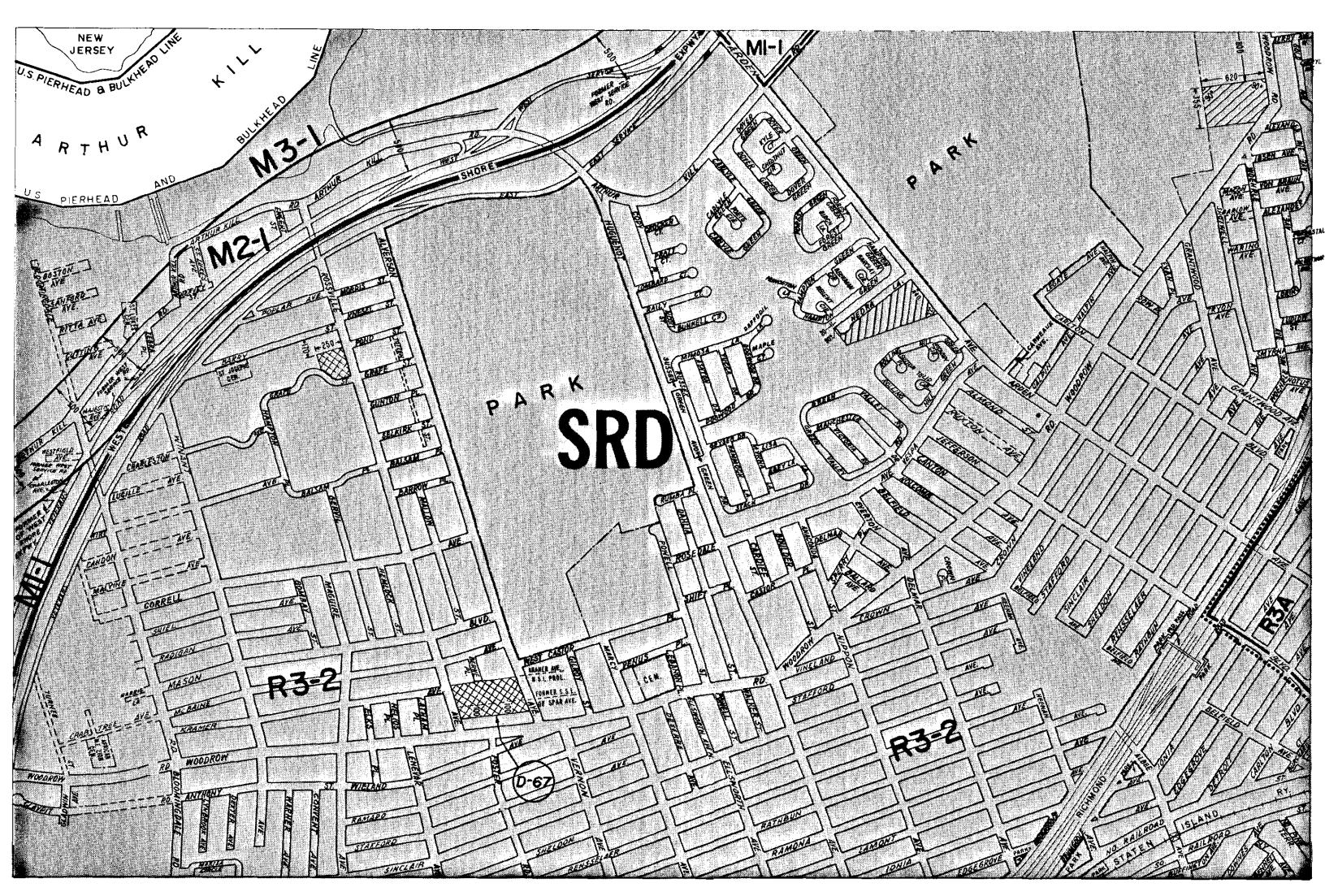
781

. . .

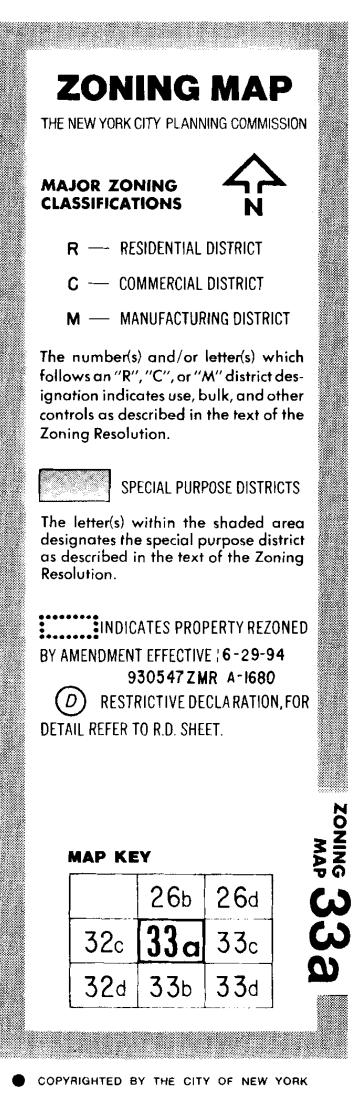


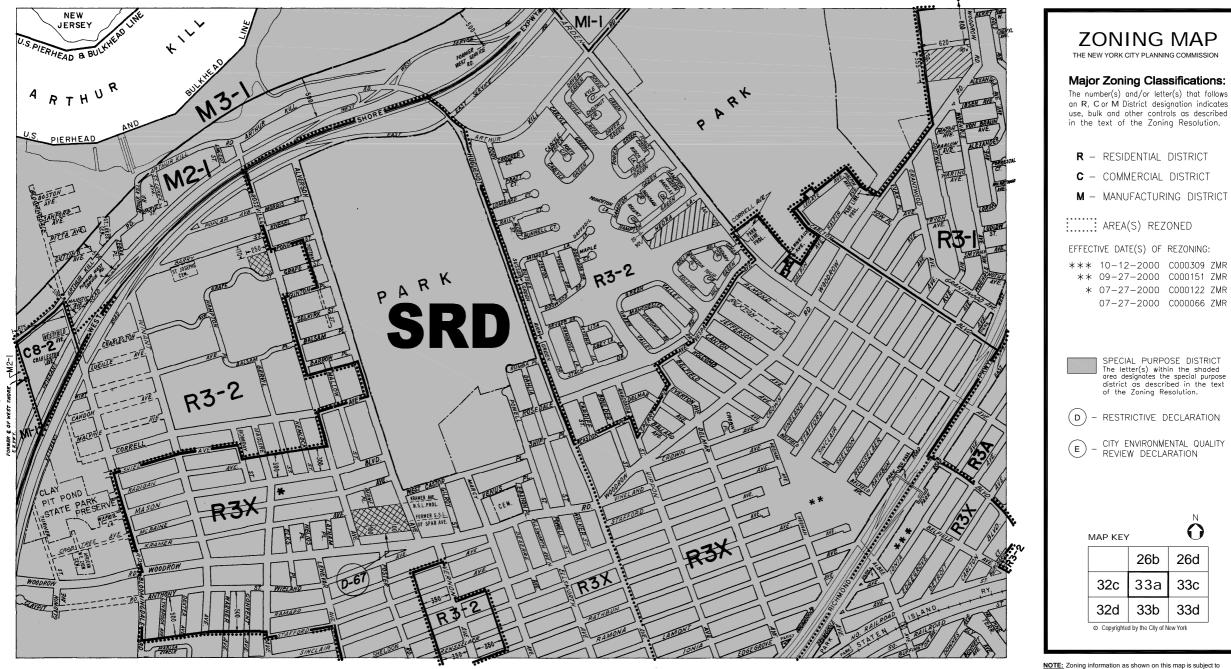
ARTICLE X: SPECIAL PURPOSE DISTRICTS CHAPTER 7: SPECIAL SOUTH RICHMOND DEVELOPMENT DISTRICT

**†UPDATE #**9



1800\_FEET 





1200 1800 FEET 600 0 600

C1-4 C1-5 C2-1 C2-2 C2-3 C2-4 C1-1 C1-2 C1-3 C2-5 NOTE: Where no dimensions for zoning district boundaries appear on the zoning maps, such dimensions are determined in Article VII, Chapter 6 (Location of District Boundaries) of the Zoning Resolution.

NOTE: Zoning information as shown on this map is subject to change. For the most up-to-date zoning information for this map, visit the Zoning section of the Department of City Planning website: www.nyc.gov/planning or contact the Zoning Information Desk at (212) 720-3291.

ZONING

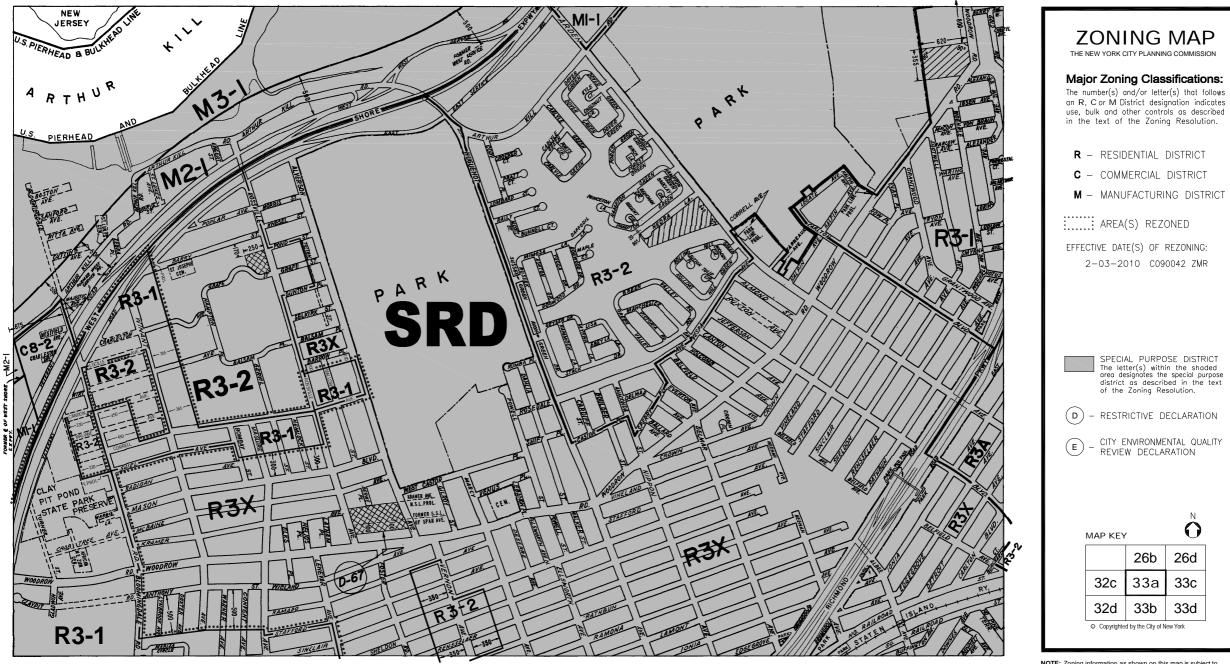
ω


ω

Ω

N

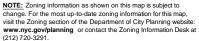
 $\mathbf{O}$ 





 C1-1
 C1-2
 C1-3
 C1-4
 C1-5
 C2-1
 C2-2
 C2-3
 C2-4
 C2-5

 V
 V
 V
 V
 V
 V
 V
 V
 V
 V
 V
 V
 V
 V
 V
 V
 V
 V
 V
 V
 V
 V
 V
 V
 V
 V
 V
 V
 V
 V
 V
 V
 V
 V
 V
 V
 V
 V
 V
 V
 V
 V
 V
 V
 V
 V
 V
 V
 V
 V
 V
 V
 V
 V
 V
 V
 V
 V
 V
 V
 V
 V
 V
 V
 V
 V
 V
 V
 V
 V
 V
 V
 V
 V
 V
 V
 V
 V
 V
 V
 V
 V
 V
 V
 V
 V
 V
 V
 V
 V
 V
 V
 V
 V
 V
 V
 V
 V
 V
 V
 V
 V
 V
 V
 V
 V

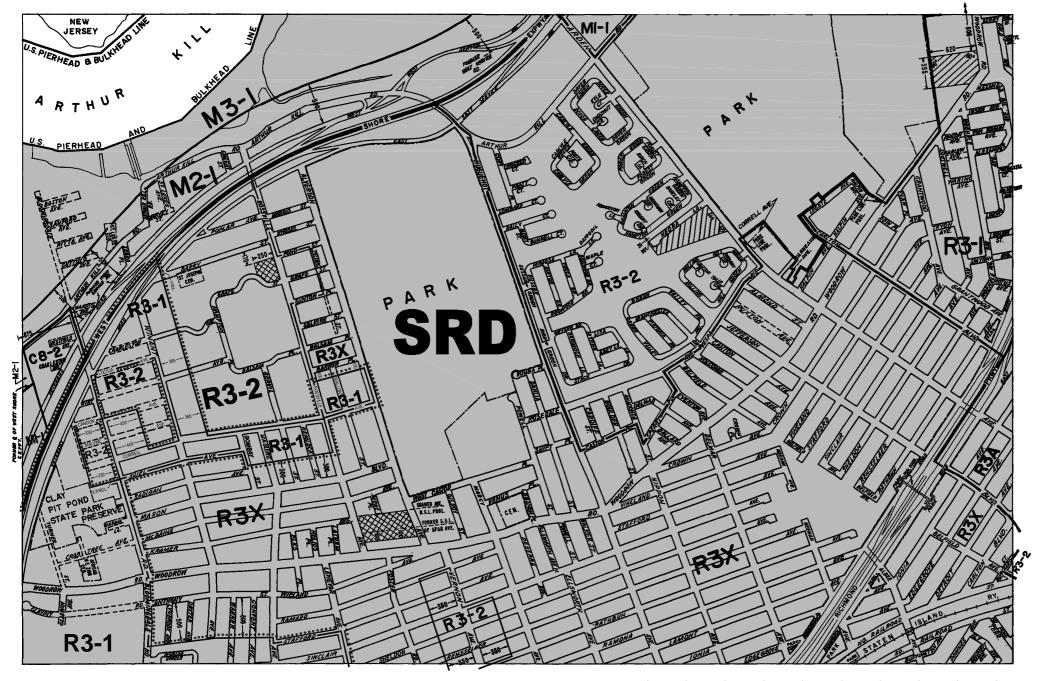



ZONING MAP

ω

ω

b





**ZONING MAP** 

THE NEW YORK CITY PLANNING COMMISSION

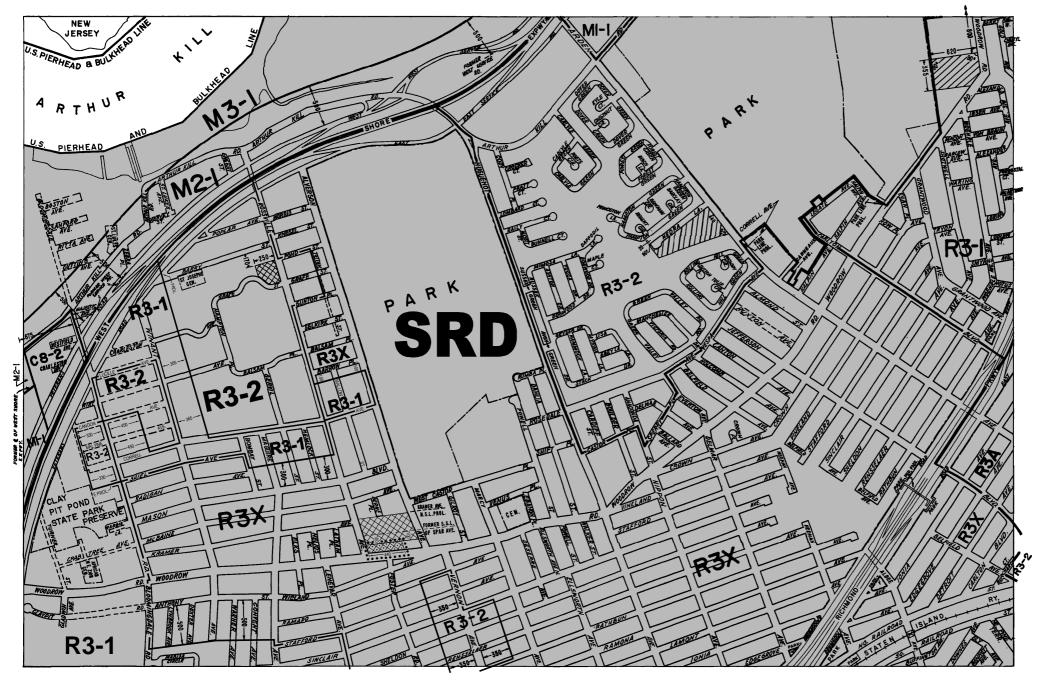
	26b	26d
32c	33a	33c
32d	33b	33d


NI

NOTE: Zoning information as shown on this map is subject to change. For the most up-to-date zoning information for this map, visit the Zoning section of the Department of City Planning website: www.nyc.gov/planning or contact the Zoning Information Desk at (212) 720-3291.

600 600 1200 1800 FEET 

C1-2 C1-3 C1-4 C1-5 C2-1 C2-2 C2-3 C2-4 C2-5 C1-1  $\overline{}$ NOTE: Where no dimensions for zoning district boundaries appear on the zoning maps, such dimensions are determined in Article VII, Chapter 6 (Location of District Boundaries) of the Zoning Resolution.





 C1-1
 C1-2
 C1-3
 C1-4
 C1-5
 C2-1
 C2-2
 C2-3
 C2-4
 C2-5

 NOTE: Where no dimensions for zoning district boundaries appear on the zoning maps, such dimensions are determined in Article VI. Chapter 6 (Location of District Boundaries) of the Zoning Resolution.
 The Zoning maps, such dimensions are determined in Article VI.

### ZONING MAP

#### Major Zoning Classifications:

The number(s) and/or letter(s) that follows an R, C or M District designation indicates use, bulk and other controls as described in the text of the Zoning Resolution.

- R RESIDENTIAL DISTRICT
- $\mathbf{C}$  COMMERCIAL DISTRICT

M – MANUFACTURING DISTRICT

SPECIAL PURPOSE DISTRICT The letter(s) within the shaded area designates the special purpose district as described in the text of the Zoning Resolution.

AREA(S) REZONED

#### Effective Date(s) of Rezoning:

06-29-2011 C 080482 ZMR

#### Special Requirements:

For a list of lots subject to CEQR environmental requirements, see APPENDIX C.

For a list of lots subject to "D" restrictive declarations, see APPENDIX D.

For Inclusionary Housing designated areas on this map, see APPENDIX F.

AP KEY	,	Ô	
	26b	26d	
32c	33a	33c	
32d	33b	33d	
Copyrighte	d by the City of №	New York	

NOTE: Zoning information as shown on this map is subject to change. For the most up-to-date zoning information for this map, visit the Zoning section of the Department of City Planning website: www.nyc.gov/planning or contact the Zoning Information Desk at (212) 720-3291.



### Metadata for Historical Zoning Maps:

#### Source:

These PDF maps were created from the set of past versions of each of the 126 zoning maps in the Technical Review Division's archive. This set includes map versions for each zoning map beginning with the original 1961 issue of the Zoning Resolution and ending with the current zoning map as posted in the Zoning section of the Department of City Planning website: <a href="http://www.nyc.gov/planning">www.nyc.gov/planning</a>.

#### Scanning and Creation of Adobe PDF copies:

Maps in this archive from 1961 through Update #2 of the Zoning Resolution in 2003 are scans of actual printed zoning map. From Update #3 (2005) onwards, maps are direct PDF copies of the map revisions as printed in updates to the Zoning Resolution.

#### Notes on conversion of Amendment Numbers to CP (City Planning) or ULURP numbers:

On earlier zoning maps, an Amendment Number (e.g. A-629) is used to identify the area that has been rezoned. Commission reports and sketch maps for rezonings are referenced solely by CP or ULURP numbers. In order to request copies of reports or sketch maps it is necessary to know the CP or ULURP number. A conversion table (ANumber-CPNumberConversion.pdf) is available to translate the "A" numbers listed on the actual zoning maps to their corresponding CP or ULURP numbers. Use of the Amendment Number to identify zoning map changes has been discontinued.

#### Copyright:

These maps are copyrighted by the City of New York. This is indicated in the space below the map legend on each map.

#### Contact Info:

NYC Department of City Planning 22 Reade Street, RM 3N New York, NY 10007 212.720.3505 phone zoning\_gis@planning.nyc.gov